| Govern | ment | Location and History Profile Created on 6/27/2025 12:47:12PM | | |
|--|------------|--|--|--|
| Town of | Athabase | ca | | Municipal Code: 0 |
| Location De | escription | View Location Map (url to the pdf locati | on map) | |
| 66 | | Mer W4 asca County | Longitude 113°17' | Latitude 54°43' |
| ncorporation Municipal B | - | ument Search (url to search results page of A | Annexation PDF's) | |
| <u>Status</u> : <u>Authority</u> : <u>Gazette</u> : Comments: | - | al Order 1913, p. 657 nanged to the Town of Athabasca. | <u>Effective Date</u> : <u>Authority Date</u> : | August 04, 191: August 15, 191: |
| <u>Status</u> : <u>Authority</u> : <u>Gazette</u> : Comments: | Oct 31, 7 | Council 808/11 1911, p. 622 as the Town of Athabasca Landing. | Effective Date: Authority Date: | September 19, 191 [,] September 19, 191 [,] |
| <u>Status</u> : <u>Authority</u> : <u>Gazette</u> : Comments: | May 31, | Council 232/05 1905, P. 5 ned as the Village of Athabasca Landing. | Effective Date: Authority Date: | May 18, 1905 May 18, 1905 |

The Municipal Profiles are a compilation of statistical, financial, and other information about municipalities in the Province of Alberta. The information is based on reports submitted and data made available to Alberta Municipal Affairs as of today. The Ministry is not responsible for the accuracy of the information. Users are encouraged to verify the accuracy of the information contained in the Municipal Profiles before relving on it



Contacts Profile

Created on 6/27/2025 12:49:02PM

Town of Athabasca

Web Site: <u>www.athabasca.ca</u> Email: town@athabasca.ca

Hours of Operation: 8:30am-4:30pm Mon-Fri

Mayor Robert Balay Email: mayorbalay@athabasca.ca

Councillors

lda Edwards David Pacholok Sara Graling Darlene Reimer Jonathan LeMessurier Edith Yuill

Chief Administrative Officer

Rachel Ramey
Email: Rachel@athabasca.ca

MLA & Constituency

Glenn van Dijken, Athabasca-Barrhead-Westlock

The Municipal Profiles are a compilation of statistical, financial, and other information about municipalities in the Province of Alberta. The information is based on reports submitted and data made available to Alberta Municipal Affairs as of today. The Ministry is not responsible for the accuracy of the information. Users are encouraged to verify the accuracy of the information contained in the Municipal Profiles before relying on it

Municipal Code: 0011

4705 - 49 Avenue Athabasca, AB T9S 1B7 **Phone:** 780-675-2063 **Fax:** 780-675-4242



Town of Athabasca

Statistics Profile

Created on 6/27/2025 12:50:46PM

Municipal Code:0011

Membership in regional services commissions

Aspen Regional Water Services Commission

Athabasca Regional Waste Management Services Commission

| | <u>2021</u> | <u>2020</u> | <u>2019</u> | <u>2018</u> | <u>2017</u> |
|--|-------------|-------------|-------------|-------------|-------------|
| Population | | | 2,965 | 2,965 | 2,965 |
| Total Full-Time Municipal Positions | 18 | 18 | 18 | 19 | 19 |
| Total Area of Municipality (Hectares) | 1,853.0 | 1,853.0 | 1,853.0 | 1,683.0 | 1,683.0 |
| Number of Hamlets (Specialized Municipalities & Municipal Districts Only) | | | | | |
| Length of all Open Roads Maintained (Kilometers) | 53.00 | 53.00 | 53.00 | 53.00 | 53.00 |
| Water Mains Length (Kilometers) | 33.80 | 33.80 | 33.80 | 33.80 | 33.31 |
| Wastewater Mains Length (Kilometers) | 51.40 | 51.40 | 51.40 | 51.40 | 25.65 |
| Storm Drainage Mains Length (Kilometers) | 9.85 | 9.85 | 9.85 | 9.85 | 9.85 |
| Number of Residences (Summer Villages Only) | | | | | |
| Number of Dwelling Units | 1,341 | 1,341 | 1,341 | 1,341 | 1,344 |



Created on 6/27/2025 12:52:38PM

Town of Athabasca

| | <u>2021</u> | <u>2020</u> | <u>2019</u> |
|---|---------------|---------------|---------------|
| Assets | | | |
| Cash and Temporary Investments | \$3,324,938 | \$5,623,259 | \$3,902,814 |
| Taxes & Grants in Place of Taxes Receivable | | | |
| Current | 267,299 | 227,864 | 317,510 |
| Arrears | 441,637 | 525,106 | 440,948 |
| Allowance | (2,823) | (1,773) | (1,773) |
| Receivable From Other Governments | 0 | 89,569 | 133,412 |
| Loans Receivable | 0 | 0 | 0 |
| Trade and Other Receivables | 1,711,900 | 307,816 | 336,200 |
| Debt Charges Recoverable | 0 | 0 | 0 |
| Inventories Held for Resale | | | |
| Land | 0 | 0 | 0 |
| Other | 0 | 0 | 0 |
| Long Term Investments | 20 | 0 | 0 |
| Other Current Assets | 0 | 0 | 0 |
| Other Long Term Assets | 0 | 0 | 0 |
| Total Financial Assets | \$5,742,971 | \$6,771,841 | \$5,129,111 |
| Liabilities – | | | |
| Temporary Loans Payable | \$0 | \$0 | \$0 |
| Payable to Other Governments | 0 | 0 | 0 |
| Accounts Payable & Accrued Liabilities | 1,030,471 | 865,897 | 839,184 |
| Deposit Liabilities | 89,969 | 91,313 | 100,344 |
| Deferred Revenue | 563,743 | 1,772,015 | 1,435,633 |
| Long Term Debt | 6,401,752 | 5,514,990 | 5,884,161 |
| Other Current Liabilities | 0 | 0 | 0 |
| Other Long Term Liabilities | 0 | 0 | 0 |
| Total Liabilities | \$8,085,935 | \$8,244,215 | \$8,259,322 |
| Net Financial Assets (Net Debt) | \$(2,342,964) | \$(1,472,374) | \$(3,130,211) |
| Non-Financial Assets | | | |
| Tangible Capital Assets | \$36,622,795 | \$36,410,166 | \$36,192,743 |
| Inventory for Consumption | 233,767 | 315,501 | 294,164 |
| Prepaid Expenses | 28,343 | 8,919 | 12,714 |
| Total Non-Financial Assets | \$36,884,905 | \$36,734,586 | \$36,499,621 |
| Accumulated Surplus | \$34,541,941 | \$35,262,212 | \$33,369,410 |

The Municipal Profiles are a compilation of statistical, financial, and other information about municipalities in the Province of Alberta. The information is based on reports submitted and data made available to Alberta Municipal Affairs as of today. The Ministry is not responsible for the accuracy of the information. Users are encouraged to verify the accuracy of the information contained in the Municipal Profiles before reliving on it

Municipal Code: 0011



Created on 6/27/2025 12:52:38PM

| Town of Athabasca | | Μ | unicipal Code: 0011 |
|-----------------------------------|-------------|-------------|---------------------|
| | <u>2021</u> | <u>2020</u> | <u>2019</u> |
| Accumulated Surplus | | | |
| Unrestricted Surplus | (424,609) | 677,057 | 820,348 |
| Restricted Surplus | 3,485,507 | 3,689,979 | 2,240,480 |
| Equity in Tangible Capital Assets | 31,481,043 | 30,895,176 | 30,308,582 |

| | <u>2021</u> | <u>2020</u> | <u>2019</u> |
|------------------------|-------------|-------------|-------------|
| Debt Limit Information | | | |
| Debt limit | 13,728,659 | 13,240,551 | 11,366,879 |
| Actual debt | 6,401,752 | 5,514,990 | 5,884,161 |
| Debt servicing limit | 2,288,110 | 2,206,759 | 1,894,480 |
| Actual servicing | 509,372 | 543,982 | 552,632 |
| | | | |
| Education Taxes | 1,045,756 | 1,066,751 | 1,098,133 |

lberta Government

Property Tax Rates Profile

Created on 6/27/2025 12:53:38PM

Municipal Code:

Property Tax Rates (expressed in mills)



Assessment Profile

Created on 6/27/2025 12:54:40PM

| Town of Athabasca | | | Municipal Code: 0011 |
|---|---------------------------|----------------------------|----------------------|
| | <u>2024</u> | <u>2023</u> | <u>2022</u> |
| Equalized Assessment | | | |
| Residential | \$263,145,308 | \$256,820,353 | \$259,856,067 |
| Farmland | 20,810 | 20,860 | 20,860 |
| Non-residential | 102,797,373 | 94,984,041 | 89,892,037 |
| Non-residential linear | 5,677,590 | 5,451,230 | 5,366,870 |
| Non-residential railway | 0 | 0 | 0 |
| Non-res. co-generating M&E | 0 | 0 | 0 |
| Machinery and equipment | 432,490 | 405,940 | 396,150 |
| Total = | \$372,073,571 | \$357,682,424 | \$355,531,984 |
| Equalized municipal tax rates* | 0 | 0 | 0.0110 |
| • * The formula is to divide prior year's Municipal | Property Taxes by current | year's Total Equalized Ass | essment |
| Assessment Statistics | | | |
| Total assessment services cost | \$0 | \$0 | \$0 |
| Number of Asst. Complaints Heard by Assessment Review Board | 0 | 0 | 0 |

| Govern | iment | | Location and History Profile Created on 6/27/2025 12:47:12PM | |
|---|----------------------------|-------------------------|---|--------------------|
| Town of | f Banff | | | Municipal Code: 03 |
| Location De | escriptior | ١ | View Location Map (url to the pdf location map) | |
| Twp 25 | Rge 12 | Mer W4 | | Latitude 51°10' |
| | nbour: Im | provem | ent District No. 09 (Banff) | |
| Incorporati | | - | | |
| Incorporati | | - | ent Search (url to search results page of Annexation PDF's) | |
| Incorporati | | Docume | ent <u>Search</u> (url to search results page of Annexation PDF's) <u>Effective Date</u> : | January 01, 1990 |
| Incorporati Municipal B | Boundary I Tow | Docume n | | |
| Incorporati Municipal E <u>Status</u> : | Boundary Town Orde | Docume n er in Co | Effective Date: | |



Contacts Profile

Created on 6/27/2025 12:49:03PM

Town of Banff

Web Site: <u>www.banff.ca</u> Email: comments@banff.ca

Hours of Operation:

8:30am-4:30pm Mon-Fri

Mayor

Corrie DiManno Email: corrie.dimanno@banff.ca

Councillors

Grant Canning Barb Pelham Ted Christensen Hugh Pettigrew Chip (Cheryl) Olver Kaylee Ram

Chief Administrative Officer

Kelly Gibson Email: kelly.gibson@banff.ca

MLA & Constituency

Sarah Elmeligi, Banff-Kananaskis

The Municipal Profiles are a compilation of statistical, financial, and other information about municipalities in the Province of Alberta. The information is based on reports submitted and data made available to Alberta Municipal Affairs as of today. The Ministry is not responsible for the accuracy of the information. Users are encouraged to verify the accuracy of the information contained in the Municipal Profiles before relying on it

Municipal Code: 0387

PO Box 1260 Banff, AB T1L 1A1 Phone: 403-762-1200 Fax: 403-762-1260



Statistics Profile Created on 6/27/2025 12:50:46PM

Town of Banff

Municipal Code:0387

Membership in regional services commissions

Bow Valley Regional Transit Services Commission

Bow Valley Waste Management Commission

| | <u>2021</u> | <u>2020</u> | <u>2019</u> | <u>2018</u> | <u>2017</u> |
|--|-------------|-------------|-------------|-------------|-------------|
| Population | | | 8,875 | 8,875 | 8,875 |
| Total Full-Time Municipal Positions | 194 | 202 | 148 | 144 | 141 |
| Total Area of Municipality (Hectares) | 393.0 | 393.0 | 393.0 | 394.0 | 394.0 |
| Number of Hamlets (Specialized Municipalities & Municipal Districts Only) | | | | | |
| Length of all Open Roads Maintained (Kilometers) | 40.70 | 40.70 | 40.70 | 40.70 | 42.45 |
| Water Mains Length (Kilometers) | 57.70 | 57.48 | 57.70 | 57.70 | 58.69 |
| Wastewater Mains Length (Kilometers) | 49.40 | 49.47 | 49.48 | 49.48 | 47.23 |
| Storm Drainage Mains Length (Kilometers) | 23.20 | 23.40 | 22.38 | 22.38 | 21.89 |
| Number of Residences (Summer Villages Only) | | | | | |
| Number of Dwelling Units | 4,177 | 4,101 | 4,101 | 4,267 | 4,091 |

berta Government

Created on 6/27/2025 12:52:38PM

Town of Banff

Municipal Code: 0387

| Acceta | <u>2021</u> | <u>2020</u> | <u>2019</u> |
|---|---------------|---------------|---------------|
| Assets | \$28,535,335 | \$38,003,614 | \$15,076,588 |
| Cash and Temporary Investments Taxes & Grants in Place of Taxes Receivable | φ20,000,000 | φ30,003,014 | φ15,070,500 |
| | 110,184 | 100,537 | 105,385 |
| Current | 23,794 | 33,968 | 34,361 |
| Arrears | (27,899) | (27,899) | (27,899) |
| Allowance Receivable From Other Governments | 2,558,551 | 6,121,450 | 5,045,783 |
| Loans Receivable | 2,558,551 | 0,121,430 | 5,045,785 |
| | 3,821,529 | 3,366,784 | 3,936,229 |
| Trade and Other Receivables | _ | _ | |
| Debt Charges Recoverable | 0 | 0 | 0 |
| Inventories Held for Resale | 0 | 0 | 0 |
| | - | - | 0 |
| Other | 0 | 0 0 | 0 |
| Long Term Investments Other Current Assets | 929,500 | 958,000 | 0 989,500 |
| Other Long Term Assets | 929,300 | 0 | 0 |
| Total Financial Assets | | | |
| Liabilities | \$35,950,994 | \$48,556,454 | \$25,159,947 |
| Temporary Loans Payable | \$569,833 | \$595,833 | \$621,833 |
| Payable to Other Governments | 1,209,854 | 797,756 | 785,662 |
| Accounts Payable & Accrued Liabilities | 3,868,532 | 8,134,792 | 2,663,432 |
| Deposit Liabilities | 1,451,709 | 1,679,565 | 1,406,600 |
| Deferred Revenue | 1,664,728 | 1,825,004 | 1,653,414 |
| Long Term Debt | 26,523,378 | 34,504,104 | 13,895,255 |
| Other Current Liabilities | 0 | 0 | 0 |
| Other Long Term Liabilities | 20,295 | 16,119 | 16,119 |
| Total Liabilities | \$35,308,329 | \$47,553,173 | \$21,042,315 |
| Net Financial Assets (Net Debt) | \$642,665 | \$1,003,281 | \$4,117,632 |
| Non-Financial Assets | | | |
| Tangible Capital Assets | \$238,417,659 | \$231,655,633 | \$215,959,320 |
| Inventory for Consumption | 133,425 | 159,498 | 108,342 |
| Prepaid Expenses | 370,835 | 224,824 | 204,710 |
| Total Non-Financial Assets | \$238,921,919 | \$232,039,955 | \$216,272,372 |
| Accumulated Surplus | \$239,564,584 | \$233,043,236 | \$220,390,004 |



Created on 6/27/2025 12:52:38PM

| Town of Banff | Municipal Code: 0387 | | |
|-----------------------------------|----------------------|-------------|-------------|
| | <u>2021</u> | <u>2020</u> | <u>2019</u> |
| Accumulated Surplus | | | |
| Unrestricted Surplus | 0 | 0 | 0 |
| Restricted Surplus | 27,670,303 | 35,891,707 | 18,325,939 |
| Equity in Tangible Capital Assets | 211,894,281 | 197,151,529 | 202,064,065 |

| | <u>2021</u> | <u>2020</u> | <u>2019</u> |
|------------------------|-------------|-------------|-------------|
| Debt Limit Information | | | |
| Debt limit | 67,889,123 | 70,071,740 | 77,936,982 |
| Actual debt | 26,523,378 | 34,458,204 | 13,849,355 |
| Debt servicing limit | 11,314,854 | 11,678,623 | 12,989,497 |
| Actual servicing | 7,403,498 | 7,535,633 | 904,329 |
| | | | |
| Education Taxes | 10,114,012 | 9,582,013 | 8,294,780 |

lberta Government

Property Tax Rates Profile

Created on 6/27/2025 12:53:38PM

Municipal Code:

Property Tax Rates (expressed in mills)

1berta Government

Assessment Profile

Created on 6/27/2025 12:54:41PM

| Town of Banff | | | Municipal Code: 0387 |
|---|---------------------------|-----------------------------|----------------------|
| | <u>2024</u> | <u>2023</u> | <u>2022</u> |
| Equalized Assessment | | | |
| Residential | \$2,129,715,930 | \$1,952,923,232 | \$1,914,583,757 |
| Farmland | 0 | 0 | 0 |
| Non-residential | 1,289,762,731 | 999,841,068 | 1,145,351,771 |
| Non-residential linear | 11,208,330 | 10,742,760 | 10,521,990 |
| Non-residential railway | 0 | 0 | 0 |
| Non-res. co-generating M&E | 0 | 0 | 0 |
| Machinery and equipment | 0 | 0 | 0 |
| Total = | \$3,430,686,991 | \$2,963,507,060 | \$3,070,457,518 |
| Equalized municipal tax rates* | 0 | 0 | 0.0063 |
| * The formula is to divide prior year's Municipal | Property Taxes by current | t year's Total Equalized As | sessment |
| Assessment Statistics | | | |
| Total assessment services cost | \$0 | \$0 | \$0 |
| Number of Asst. Complaints Heard by Assessment Review Board | 0 | 0 | 0 |

| Govern | nment | | Location and History Profile Created on 6/27/2025 12:47:12PM | | |
|--|---|--|--|---|--|
| Town o | f Barrh | ead | | | Municipal Code: 00 |
| Location D | escriptio | n | View Location Map (url to the pdf location map) | | |
| Twp | Rge | Mer | Lor | ngitude | Latitude |
| 59 | 3 | W5 | | 114°24' | 54°8' |
| Incorporat | ion Histo | ry | Barrhead No. 11 | | |
| Incorporat | ion Histo | ry | Barrhead No. 11 <u>Int Search</u> (url to search results page of Annexation F | PDF's) | |
| Incorporat | ion Histo | r y Documer | | - | November 26, 1946 |
| Incorporat | ion Histo Boundary Tow | r y Documer | nt <u>Search</u> (url to search results page of Annexation F | - | November 26, 1946 November 26, 1946 |
| Incorporat <u>Municipal I</u> <u>Status</u> : | ion Histo Boundary Tow Pro Dec | r y Documer n clamatior : 14, 1946 | n <u>t Search</u> (url to search results page of Annexation F <u>Effectiv</u> Authori | e Date: | |
| Incorporat <u>Municipal I</u> <u>Status</u> : <u>Authority</u> : | ion Histo Boundary Tow Pro Dec | r y Documer n clamatior : 14, 1946 | n <u>t Search</u> (url to search results page of Annexation F Effectiv Authorin | e Date: | |
| Incorporat <u>Municipal I</u> <u>Status</u> : <u>Authority</u> : <u>Gazette</u> : | ion Histo Boundary Tow Pro Dec | ry Documen n clamatior 14, 1946 med as th | n <u>t Search</u> (url to search results page of Annexation F <u>Effectiv</u> Authori | <u>e Date</u> : ty Date: | |
| Incorporat <u>Municipal I</u> <u>Status</u> : <u>Authority</u> : <u>Gazette</u> : <u>Comments</u> | ion Histo Boundary Tow Pro Dec <u>s</u> : Forn Villa | ry Documen n clamatior 14, 1946 med as th | nt <u>Search</u> (url to search results page of Annexation F <u>Effectiv</u> Authorit he Town of Barrhead. <u>Effectiv</u> | <u>e Date</u> : ty Date: <u>te Date</u> : | November 26, 1946 |
| Incorporat Municipal I Status: Authority: Gazette: Comments Status: | ion Histo Boundary Tow Pro Dec <u>s</u> : For Villa Min Dec | ry Document clamation 14, 1946 med as the age isterial O | nt Search (url to search results page of Annexation F Effectiv Authorin The Town of Barrhead. Effectiv rder <u>Effectiv</u> | <u>e Date</u> : ty Date: <u>te Date</u> : | November 26, 1946 November 14, 1927 |

The Municipal Profiles are a compilation of statistical, financial, and other information about municipalities in the Province of Alberta. The information is based on reports submitted and data made available to Alberta Municipal Affairs as of today. The Ministry is not responsible for the accuracy of the information. Users are encouraged to verify the accuracy of the information contained in the Municipal Profiles before relving on it



Contacts Profile

Created on 6/27/2025 12:49:03PM

Town of Barrhead

Web Site: <u>www.barrhead.ca</u> Email: town@barrhead.ca

Hours of Operation:

8:30am-4:30pm Mon-Fri

Mayor

David McKenzie Email: dmckenzie@barrhead.ca

Councillors

Ty Assaf Anthony Oswald

Dausen Kluin Dave Sawatzky Rod Klumph Don Smith

Chief Administrative Officer

Collin Steffes Email: csteffes@barrhead.ca

MLA & Constituency

Glenn van Dijken, Athabasca-Barrhead-Westlock

The Municipal Profiles are a compilation of statistical, financial, and other information about municipalities in the Province of Alberta. The information is based on reports submitted and data made available to Alberta Municipal Affairs as of today. The Ministry is not responsible for the accuracy of the information. Users are encouraged to verify the accuracy of the information contained in the Municipal Profiles before relying on it

Municipal Code: 0014

PO Box 4189 Barrhead, AB T7N 1A2 Phone: 780-674-3301 Fax: 780-674-5648



Statistics Profile Created on 6/27/2025 12:50:46PM

Town of Barrhead

Municipal Code:0014

Membership in regional services commissions

Barrhead Regional Water Commission

Capital Region Assessment Services Commission

| | <u>2021</u> | <u>2020</u> | <u>2019</u> | <u>2018</u> | <u>2017</u> |
|--|-------------|-------------|-------------|-------------|-------------|
| Population | | | 4,579 | 4,579 | 4,579 |
| Total Full-Time Municipal Positions | 40 | 39 | 41 | 40 | 37 |
| Total Area of Municipality (Hectares) | 794.0 | 794.0 | 794.0 | 777.0 | 777.0 |
| Number of Hamlets (Specialized Municipalities & Municipal Districts Only) | | | | | |
| Length of all Open Roads Maintained (Kilometers) | 62.21 | 62.21 | 62.21 | 62.21 | 62.21 |
| Water Mains Length (Kilometers) | 41.35 | 41.35 | 41.35 | 41.35 | 41.25 |
| Wastewater Mains Length (Kilometers) | 39.47 | 39.47 | 39.47 | 39.47 | 39.47 |
| Storm Drainage Mains Length (Kilometers) | 15.99 | 15.98 | 15.98 | 15.98 | 15.97 |
| Number of Residences (Summer Villages Only) | | | | | |
| Number of Dwelling Units | 1,981 | 1,982 | 1,986 | 1,988 | 1,988 |

hesta 1

Created on 6/27/2025 12:52:38PM

Town of Barrhead

2021 2020 <u>2019</u> Assets \$6,114,681 \$9,745,985 \$7,087,883 Cash and Temporary Investments Taxes & Grants in Place of Taxes Receivable Current 166,414 188,749 189,225 Arrears 31,057 60,632 46,363 0 0 0 Allowance **Receivable From Other Governments** 634,605 1,689,961 399,362 0 Loans Receivable 0 0 Trade and Other Receivables 488,850 513,515 531,926 **Debt Charges Recoverable** 0 0 0 Inventories Held for Resale Land 0 0 0 Other 0 0 0 0 0 30 Long Term Investments 2,372 817 2,397 Other Current Assets Other Long Term Assets 73,330 73,330 74,420 **Total Financial Assets** \$11,142,613 \$9,614,887 \$7,358,404 Liabilities \$0 \$0 \$0 **Temporary Loans Payable** Payable to Other Governments 2,150 31,834 21,073 484,052 419,744 299,961 Accounts Payable & Accrued Liabilities **Deposit Liabilities** 38,129 41,150 45,180 **Deferred Revenue** 2,575,463 2,013,510 1,074,995 Long Term Debt 4,362,725 4,208,507 4,512,194 Other Current Liabilities 0 0 0 304,250 273,825 Other Long Term Liabilities 334,675 **Total Liabilities** \$7,642,976 \$7,173,213 \$6,227,228 \$3,499,637 \$2,441,674 \$1,131,176 Net Financial Assets (Net Debt) **Non-Financial Assets Tangible Capital Assets** \$65,147,552 \$64,900,572 \$64,333,066 Inventory for Consumption 48,394 48,394 48,394 Prepaid Expenses 56,717 52,988 36,687 **Total Non-Financial Assets** \$65,252,663 \$65,001,954 \$64,418,147 **Accumulated Surplus** \$68,752,300 \$67,443,628 \$65,549,323

The Municipal Profiles are a compilation of statistical, financial, and other information about municipalities in the Province of Alberta. The information is based on reports submitted and data made available to Alberta Municipal Affairs as of today. The Ministry is not responsible for the accuracy of the information. Users are encouraged to verify the accuracy of the information contained in the Municipal Profiles before relving on it

Municipal Code: 0014



Created on 6/27/2025 12:52:38PM

| Town of Barrhead | | Μι | unicipal Code: 0014 |
|-----------------------------------|-------------|-------------|---------------------|
| Accumulated Surplus | <u>2021</u> | <u>2020</u> | <u>2019</u> |
| Unrestricted Surplus | 327,209 | 326,017 | 324,951 |
| Restricted Surplus | 7,486,046 | 6,579,764 | 5,403,500 |
| Equity in Tangible Capital Assets | 60,939,045 | 60,537,847 | 59,820,872 |

| | <u>2021</u> | <u>2020</u> | <u>2019</u> |
|------------------------|-------------|-------------|-------------|
| Debt Limit Information | | | |
| Debt limit | 19,078,958 | 19,545,014 | 19,149,225 |
| Actual debt | 4,208,507 | 4,362,725 | 4,512,194 |
| Debt servicing limit | 3,179,826 | 3,257,502 | 3,191,538 |
| Actual servicing | 290,569 | 290,569 | 290,569 |
| | | | |
| Education Taxes | 1,451,773 | 1,479,691 | 1,460,676 |

lberta Government

Property Tax Rates Profile

Created on 6/27/2025 12:53:38PM

Municipal Code:

Property Tax Rates (expressed in mills)

1berta Government

Assessment Profile

Created on 6/27/2025 12:54:41PM

| Town of Barrhead | | | Municipal Code: 0014 |
|---|-----------------------------|----------------------------|----------------------|
| | <u>2024</u> | <u>2023</u> | <u>2022</u> |
| Equalized Assessment | | | |
| Residential | \$380,598,726 | \$379,395,972 | \$373,999,928 |
| Farmland | 125,000 | 125,400 | 125,400 |
| Non-residential | 113,302,580 | 110,107,091 | 113,182,903 |
| Non-residential linear | 6,623,760 | 6,545,250 | 6,382,930 |
| Non-residential railway | 0 | 0 | 0 |
| Non-res. co-generating M&E | 0 | 0 | 0 |
| Machinery and equipment | 4,907,320 | 1,417,920 | 1,284,540 |
| Total = | \$505,557,386 | \$497,591,633 | \$494,975,701 |
| Equalized municipal tax rates* | 0 | 0 | 0.0102 |
| * The formula is to divide prior year's Municipal | Property Taxes by current y | year's Total Equalized Ass | essment |
| Assessment Statistics | | | |
| Total assessment services cost | \$0 | \$0 | \$0 |
| Number of Asst. Complaints Heard by Assessment Review Board | 0 | 0 | 0 |

| Gove | ernment | Created | d on 6/27/2025 12:47:13PM | |
|---|--|---|--|---------------------------------|
| Town | of Bash | aw | | Municipal Code: 0 |
| Location | Descriptio | n <u>View L</u> o | ocation Map (url to the pdf location map) | |
| Twp | Rge | Mer | Longitude | Latitude |
| 42 | 21 | W4 | 112°58' | 52°35' |
| ncorpora | ation Histo | - | h (url to search results page of Annexation PDF's) | |
| Incorpora Municipa | ation Histor | ry Document Searc | _, , , , , , , , , , , , , , , , , , , | May 01 1964 |
| Incorpora <u>Municipa</u> <u>Status</u> : | ation Histor I Boundary Tow | ry Document Searc | Effective Date: | May 01, 1964 April 17, 1964 |
| Incorpora <u>Municipa</u> <u>Status</u> : Authority | ation Histor I Boundary Tow <u>y</u> : Ord | ry Document Searc | Effective Date: | May 01, 1964 April 17, 1964 |
| Incorpora <u>Municipa</u> <u>Status</u> : <u>Authority</u> <u>Gazette</u> : | ation Histor I Boundary Tow <u>y</u> : Ord Apr | r y Document Searc n er in Council 608 | /64 <u>Effective Date</u> : /64 | • |
| Incorpora <u>Municipa</u> <u>Status</u> : <u>Authority</u> <u>Gazette</u> : <u>Commer</u> | ation Histor I Boundary Tow <u>y</u> : Ord Apr | ry Document Searconn er in Council 608 30, 1964, p. 924 prporated as the T | /64 <u>Effective Date</u> : /64 | • |
| Incorpora | ation Histor I Boundary Tow Y: Ord Apr nts: Inco Villa | ry Document Searconn er in Council 608 30, 1964, p. 924 prporated as the T | /64 <u>Effective Date</u> : Town of Bashaw. <u>Effective Date</u> : <u>Effective Date</u> : | April 17, 1964 |
| Incorpora <u>Municipa</u> <u>Status</u> : <u>Authority</u> <u>Gazette</u> : <u>Commer</u> <u>Status</u> : | ation Histor I Boundary Tow y: Ord Apr <u>Apr</u> <u>Apr</u> <u>Apr</u> Villa y: Ord Aug | ry Document Searco in er in Council 608 30, 1964, p. 924 orporated as the ⁻ nge er in Council 649 31, 1911, p. 511 | /64 <u>Effective Date</u> : Town of Bashaw. <u>Effective Date</u> : <u>Effective Date</u> : | April 17, 196 August 18, 191 |

The Municipal Profiles are a compilation of statistical, financial, and other information about municipalities in the Province of Alberta. The information is based on reports submitted and data made available to Alberta Municipal Affairs as of today. The Ministry is not responsible for the accuracy of the information. Users are encouraged to verify the accuracy of the information contained in the Municipal Profiles before relving on it



Contacts Profile

Created on 6/27/2025 12:49:03PM

Town of Bashaw

Web Site: <u>www.townofbashaw.com</u> Email: admin@townofbashaw.com

Hours of Operation:

8:30am-4:30pm Mon-Fri

Mayor

Robert McDonald Email: rob.bashaw.council@gmail.com

Councillors

Bryan Gust Cindy Orom

Kyle McIntosh

Jackie Northey

Chief Administrative Officer

Theresa Fuller Email: cao@townofbashaw.com

MLA & Constituency

Jackie Lovely, Camrose

The Municipal Profiles are a compilation of statistical, financial, and other information about municipalities in the Province of Alberta. The information is based on reports submitted and data made available to Alberta Municipal Affairs as of today. The Ministry is not responsible for the accuracy of the information. Users are encouraged to verify the accuracy of the information contained in the Municipal Profiles before relying on it

Municipal Code: 0016

PO Box 510 Bashaw, AB T0B 0H0 Phone: 780-372-3911 Fax: 780-372-2335



Statistics Profile Created on 6/27/2025 12:50:46PM

Town of Bashaw

Municipal Code:0016

Membership in regional services commissions

Highway 12/21 Regional Water Services Commission

| | <u>2021</u> | <u>2020</u> | <u>2019</u> | <u>2018</u> | <u>2017</u> |
|--|-------------|-------------|-------------|-------------|-------------|
| Population | | | 830 | 830 | 830 |
| Total Full-Time Municipal Positions | 6 | 6 | 6 | 6 | 6 |
| Total Area of Municipality (Hectares) | 304.0 | 304.0 | 304.0 | 308.4 | 308.4 |
| Number of Hamlets (Specialized Municipalities & Municipal Districts Only) | | | | | |
| Length of all Open Roads Maintained (Kilometers) | 23.70 | 23.70 | 23.70 | 23.70 | 23.70 |
| Water Mains Length (Kilometers) | 12.81 | 12.81 | 12.81 | 12.81 | 12.81 |
| Wastewater Mains Length (Kilometers) | 10.15 | 10.15 | 10.15 | 10.15 | 10.15 |
| Storm Drainage Mains Length (Kilometers) | 1.52 | 1.52 | 1.52 | 1.52 | 1.52 |
| Number of Residences (Summer Villages Only) | | | | | |
| Number of Dwelling Units | 442 | 442 | 442 | 442 | 442 |



Created on 6/27/2025 12:52:39PM

Town of Bashaw

| | <u>2021</u> | <u>2020</u> | <u>2019</u> |
|---|---------------------|--------------|--------------|
| Assets | | | |
| Cash and Temporary Investments | \$1,228,103 | \$1,580,867 | \$1,408,046 |
| Taxes & Grants in Place of Taxes Receivable | | | |
| Current | 66,584 | 95,695 | 86,731 |
| Arrears | 22,845 | 35,664 | 45,309 |
| Allowance | 0 | 0 | 0 |
| Receivable From Other Governments | 603,080 | 129,072 | 42,918 |
| Loans Receivable | 0 | 0 | 0 |
| Trade and Other Receivables | 133,097 | 104,660 | 118,685 |
| Debt Charges Recoverable | 0 | 0 | 0 |
| Inventories Held for Resale | | | |
| Land | 0 | 0 | 246,857 |
| Other | 0 | 0 | 0 |
| Long Term Investments | 373,995 | 373,995 | 374,005 |
| Other Current Assets | 0 | 0 | 0 |
| Other Long Term Assets | 0 | 0 | 0 |
| Total Financial Assets | \$2,427,704 | \$2,319,953 | \$2,322,551 |
| Liabilities | | | |
| Temporary Loans Payable | \$0 | \$0 | \$0 |
| Payable to Other Governments | 36,514 | 5,617 | 6,774 |
| Accounts Payable & Accrued Liabilities | 134,596 | 167,363 | 137,245 |
| Deposit Liabilities | 0 | 0 | 0 |
| Deferred Revenue | 160,759 | 81,108 | 0 |
| Long Term Debt | 0 | 0 | 0 |
| Other Current Liabilities | 6,927 | 0 | 0 |
| Other Long Term Liabilities | 272,647 | 285,534 | 297,863 |
| Total Liabilities | \$611,443 | \$539,622 | \$441,882 |
| Net Financial Assets (Net Debt) | \$1,816,261 | \$1,780,331 | \$1,880,669 |
| Non-Financial Assets | | | |
| Tangible Capital Assets | \$11,773,597 | \$11,370,835 | \$11,453,945 |
| Inventory for Consumption | 7,081 | 12,304 | 9,328 |
| Prepaid Expenses | 18,188 | 8,506 | 18,507 |
| Total Non-Financial Assets | \$12,041,982 | \$11,638,502 | \$11,481,780 |
| Accumulated Surplus | <u>\$13,858,243</u> | \$13,418,833 | \$13,362,449 |

The Municipal Profiles are a compilation of statistical, financial, and other information about municipalities in the Province of Alberta. The information is based on reports submitted and data made available to Alberta Municipal Affairs as of today. The Ministry is not responsible for the accuracy of the information. Users are encouraged to verify the accuracy of the information contained in the Municipal Profiles before reliving on it

Municipal Code: 0016



Created on 6/27/2025 12:52:39PM

| Town of Bashaw | | Mu | inicipal Code: 0016 |
|-----------------------------------|-------------|-------------|---------------------|
| Accumulated Surplus | <u>2021</u> | <u>2020</u> | <u>2019</u> |
| Unrestricted Surplus | 1,518,869 | 1,489,783 | 1,075,914 |
| Restricted Surplus | 565,777 | 558,215 | 832,590 |
| Equity in Tangible Capital Assets | 11,773,597 | 11,370,835 | 11,453,945 |

| | <u>2021</u> | <u>2020</u> | <u>2019</u> |
|------------------------|-------------|-------------|-------------|
| Debt Limit Information | | | |
| Debt limit | 2,823,701 | 2,858,252 | 2,765,700 |
| Actual debt | 0 | 285,534 | 297,863 |
| Debt servicing limit | 470,617 | 476,375 | 460,950 |
| Actual servicing | 0 | 24,859 | 24,859 |
| | | | |
| Education Taxes | 221,548 | 217,731 | 212,021 |

lberta Government

Property Tax Rates Profile

Created on 6/27/2025 12:53:38PM

Municipal Code:

Property Tax Rates (expressed in mills)

1berta Government

Assessment Profile

Created on 6/27/2025 12:54:41PM

| Town of Bashaw | | Ν | Iunicipal Code: 0016 |
|---|-----------------------------|----------------------------|----------------------|
| | <u>2024</u> | <u>2023</u> | <u>2022</u> |
| Equalized Assessment | | | |
| Residential | \$61,282,921 | \$62,055,903 | \$62,835,801 |
| Farmland | 14,350 | 14,350 | 14,350 |
| Non-residential | 15,775,067 | 15,687,939 | 15,523,155 |
| Non-residential linear | 2,292,720 | 2,162,190 | 1,871,330 |
| Non-residential railway | 0 | 0 | 0 |
| Non-res. co-generating M&E | 0 | 0 | 0 |
| Machinery and equipment | 1,738,860 | 1,753,620 | 1,705,200 |
| Total | \$81,103,918 | \$81,674,002 | \$81,949,836 |
| Equalized municipal tax rates* | 0 | 0 | 0.0097 |
| * The formula is to divide prior year's Municipal I | Property Taxes by current y | ear's Total Equalized Asse | essment |
| Assessment Statistics | | | |
| Total assessment services cost | \$0 | \$0 | \$0 |
| Number of Asst. Complaints Heard by Assessment Review Board | 0 | 0 | 0 |

| Albe Gover | nment | | Location and History Profile Created on 6/27/2025 12:47:13PM | | |
|---|---|---|---|--|---------------------------------------|
| Town c | of Bassa | ano | | | Municipal Code: 00 |
| Location D | Descriptio | n | View Location Map (url to the pdf location map) | | |
| Twp | Rge | Mer | | Longitude | Latitude |
| 21 | 18 | W4 | | 112°28' | 50°47' |
| Incorporat | tion Histo | ry | | | |
| Incorporat | tion Histo | ry | Newell Int Search (url to search results page of Annexation | on PDF's) | |
| <u>Status</u> : | tion Histo Boundary Tow | r y Docume | nt <u>Search</u> (url to search results page of Annexation <u>Effe</u> re | ctive Date: | January 16, 1911 |
| Incorporat Municipal | tion Histor Boundary Tow | r y Docume n er in Cou | nt Search (url to search results page of Annexation Effe uncil 85/11 <u>Autr</u> | | January 16, 1911 January 23, 1911 |
| Incorporat Municipal Status: Authority: Gazette: | tion Histor Boundary Tow Ord Jan | r y Docume n er in Cou 31, 1911 | nt <u>Search</u> (url to search results page of Annexation Effe uncil 85/11 <u>Autt</u> 1, p. 25 | ctive Date: | |
| Incorporat <u>Municipal</u> <u>Status</u> : <u>Authority</u> : | tion Histor Boundary Tow Ord Jan | r y Docume n er in Cou 31, 1911 | nt Search (url to search results page of Annexation Effe uncil 85/11 <u>Autr</u> | ctive Date: | |
| Incorporat Municipal Status: Authority: Gazette: | tion Histor Boundary Tow Ord Jan | r y Docume n er in Cou 31, 191 ² cted as t | ent Search (url to search results page of Annexation Effe uncil 85/11 <u>Auth</u> 1, p. 25 he Town of Bassano. | ctive Date: | |
| Incorporat <u>Municipal</u> <u>Status</u> : <u>Authority</u> : <u>Gazette</u> : <u>Comment</u> | tion Histor Boundary Tow Tow Ord Jan <u>s</u> : Erec Villa | ry Docume n er in Cou 31, 191 [,] cted as t | ent Search (url to search results page of Annexation uncil 85/11 <u>Effe</u> o 1, p. 25 he Town of Bassano. <u>Effe</u> o | <u>ctive Date</u> : nority Date: | January 23, 1911 |
| Incorporat Municipal Status: Authority: Gazette: Comment Status: | tion Histo Boundary Tow Ord Jan <u>s</u> : Erec Villa | ry Docume n er in Cou 31, 191 [,] cted as t | ent Search (url to search results page of Annexation uncil 85/11 <u>Effe</u> 1, p. 25 he Town of Bassano. <u>Effe</u> uncil 722/09 <u>Auth</u> | <u>ctive Date</u> : hority Date: ctive Date: | January 23, 1911 December 28, 1909 |

The Municipal Profiles are a compilation of statistical, financial, and other information about municipalities in the Province of Alberta. The information is based on reports submitted and data made available to Alberta Municipal Affairs as of today. The Ministry is not responsible for the accuracy of the information. Users are encouraged to verify the accuracy of the information contained in the Municipal Profiles before relving on it



Contacts Profile

Created on 6/27/2025 12:49:04PM

Town of Bassano

Web Site: www.bassano.ca

Email: town@bassano.ca

Hours of Operation:

9:00am-4:30pm Mon-Fri

Mayor

Irvin Morey Email: irvinmorey@bassano.ca

Councillors

Kevin Jones Michael Wetzstein Sydney Miller

John Slomp

Chief Administrative Officer

Amanda Davis Email: cao@bassano.ca

MLA & Constituency

Premier Danielle Smith, Brooks-Medicine Hat

The Municipal Profiles are a compilation of statistical, financial, and other information about municipalities in the Province of Alberta. The information is based on reports submitted and data made available to Alberta Municipal Affairs as of today. The Ministry is not responsible for the accuracy of the information. Users are encouraged to verify the accuracy of the information contained in the Municipal Profiles before relying on it

Municipal Code: 0017

PO Box 299 Bassano, AB TOJ 0B0 Phone: 403-641-3788 Fax: 403-641-2585



Statistics Profile

Created on 6/27/2025 12:50:47PM

Town of Bassano

Municipal Code:0017

Membership in regional services commissions

Oldman River Regional Services Commission

| | <u>2021</u> | <u>2020</u> | <u>2019</u> | <u>2018</u> | <u>2017</u> |
|--|-------------|-------------|-------------|-------------|-------------|
| Population | | | 1,206 | 1,206 | 1,206 |
| Total Full-Time Municipal Positions | 7 | 7 | 7 | 8 | 8 |
| Total Area of Municipality (Hectares) | 486.0 | 486.0 | 486.0 | 398.0 | 398.0 |
| Number of Hamlets (Specialized Municipalities & Municipal Districts Only) | | | | | |
| Length of all Open Roads Maintained (Kilometers) | 25.27 | 25.27 | 25.27 | 25.27 | 25.27 |
| Water Mains Length (Kilometers) | 16.72 | 16.72 | 16.72 | 16.72 | 16.72 |
| Wastewater Mains Length (Kilometers) | 16.99 | 16.99 | 16.99 | 16.99 | 16.99 |
| Storm Drainage Mains Length (Kilometers) | 5.43 | 5.43 | 5.43 | 5.43 | 5.43 |
| Number of Residences (Summer Villages Only) | | | | | |
| Number of Dwelling Units | 552 | 552 | 552 | 552 | 552 |

lberta Government

Created on 6/27/2025 12:52:39PM

Town of Bassano

| | <u>2021</u> | <u>2020</u> | 2019 |
|---|--------------|--------------|--------------|
| Assets | | | |
| Cash and Temporary Investments | \$5,478,923 | \$8,355,929 | \$6,259,177 |
| Taxes & Grants in Place of Taxes Receivable | | | |
| Current | 138,338 | 149,147 | 120,009 |
| Arrears | 46,379 | 87,811 | 90,948 |
| Allowance | (20,000) | (10,000) | (10,000) |
| Receivable From Other Governments | 0 | 0 | 0 |
| Loans Receivable | 0 | 0 | 0 |
| Trade and Other Receivables | 2,165,561 | 503,258 | 260,760 |
| Debt Charges Recoverable | 0 | 0 | 0 |
| Inventories Held for Resale | | | |
| Land | 238,411 | 69,526 | 70,748 |
| Other | 0 | 0 | 0 |
| Long Term Investments | 865,803 | 866,885 | 843,543 |
| Other Current Assets | 0 | 0 | 0 |
| Other Long Term Assets | 0 | 0 | 0 |
| Total Financial Assets | \$8,913,415 | \$10,022,556 | \$7,635,185 |
| Liabilities | | | |
| Temporary Loans Payable | \$0 | \$0 | \$0 |
| Payable to Other Governments | 0 | 0 | 0 |
| Accounts Payable & Accrued Liabilities | 224,952 | 123,829 | 86,436 |
| Deposit Liabilities | 125 | 50,125 | 45,125 |
| Deferred Revenue | 1,331,341 | 2,623,061 | 1,024,946 |
| Long Term Debt | 304,862 | 415,380 | 519,897 |
| Other Current Liabilities | 0 | 0 | 0 |
| Other Long Term Liabilities | 0 | 0 | 0 |
| Total Liabilities | \$1,861,280 | \$3,212,395 | \$1,676,404 |
| Net Financial Assets (Net Debt) | \$7,052,135 | \$6,810,161 | \$5,958,781 |
| Non-Financial Assets | | | |
| Tangible Capital Assets | \$14,866,105 | \$10,499,109 | \$10,861,969 |
| Inventory for Consumption | 0 | 0 | 0 |
| Prepaid Expenses | 34,874 | 16,486 | 21,461 |
| Total Non-Financial Assets | \$14,974,457 | \$10,589,073 | \$10,956,908 |
| Accumulated Surplus | \$22,026,592 | \$17,399,234 | \$16,915,689 |

The Municipal Profiles are a compilation of statistical, financial, and other information about municipalities in the Province of Alberta. The information is based on reports submitted and data made available to Alberta Municipal Affairs as of today. The Ministry is not responsible for the accuracy of the information. Users are encouraged to verify the accuracy of the information contained in the Municipal Profiles before relying on it

Municipal Code: 0017



Created on 6/27/2025 12:52:39PM

| Town of Bassano | Municipal Code: 0017 | | |
|-----------------------------------|----------------------|-------------|-------------|
| | <u>2021</u> | <u>2020</u> | <u>2019</u> |
| Accumulated Surplus | | | |
| Unrestricted Surplus | 1,895,282 | 1,590,039 | 1,414,074 |
| Restricted Surplus | 5,570,067 | 5,725,466 | 5,159,543 |
| Equity in Tangible Capital Assets | 14,561,243 | 10,083,729 | 10,342,072 |

| | <u>2021</u> | <u>2020</u> | <u>2019</u> |
|------------------------|-------------|-------------|-------------|
| Debt Limit Information | | | |
| Debt limit | 4,980,167 | 4,415,414 | 4,465,299 |
| Actual debt | 304,862 | 415,380 | 519,897 |
| Debt servicing limit | 830,028 | 735,902 | 744,217 |
| Actual servicing | 132,495 | 132,495 | 132,495 |
| | | | |
| Education Taxes | 335,545 | 327,980 | 327,243 |

lberta Government

Property Tax Rates Profile

Created on 6/27/2025 12:53:38PM

Municipal Code:

Property Tax Rates (expressed in mills)

Aberta Government

Assessment Profile

Created on 6/27/2025 12:54:41PM

| Town of Bassano | | | Municipal Code: 0017 |
|---|---------------|---------------|----------------------|
| | <u>2024</u> | <u>2023</u> | <u>2022</u> |
| Equalized Assessment | | | |
| Residential | \$91,288,579 | \$87,218,493 | \$82,164,363 |
| Farmland | 98,090 | 98,090 | 98,090 |
| Non-residential | 27,359,244 | 25,823,823 | 25,107,462 |
| Non-residential linear | 2,931,560 | 2,728,430 | 2,617,580 |
| Non-residential railway | 0 | 0 | 0 |
| Non-res. co-generating M&E | 0 | 0 | 0 |
| Machinery and equipment | 3,094,550 | 2,961,990 | 2,937,070 |
| Total = | \$124,772,023 | \$118,830,826 | \$112,924,565 |
| Equalized municipal tax rates* | 0 | 0 | 0.0119 |
| * The formula is to divide prior year's Municipal | | | |
| Assessment Statistics | | | |
| Total assessment services cost | \$0 | \$0 | \$0 |
| Number of Asst. Complaints Heard by Assessment Review Board | 0 | 0 | 0 |

| Abe | | | Location and History Profile Created on 6/27/2025 12:47:13PM | | |
|--|---|--|---|--|--------------------------------------|
| Town of | Beave | erlodg | e | | Municipal Code: 00 |
| Location De | scription | 1 | View Location Map (url to the pdf location r | map) | |
| Twp | Rge | Mer | | Longitude | Latitude |
| 72 | 40 | W6 | | 119°26' | 55°13' |
| Rural neigh | on Histor | unty of g | Grande Prairie No. 1 | | |
| Rural neigh | bour: Co | unty of g | Grande Prairie No. 1 <u>nt Search</u> (url to search results page of Anne | | |
| Rural neigh | bour: Co | unty of y Docume | nt Search (url to search results page of Anne | | January 24, 1956 |
| Rural neigh Incorporatio <u>Municipal B</u> <u>Status</u> : | bour: Co on Histor oundary [Towr | unty of y Docume | nt Search (url to search results page of Anne | exation PDF's) | January 24, 1956 January 24, 1956 |
| Rural neigh Incorporatio <u>Municipal B</u> <u>Status</u> : | bour: Co on Histor oundary I Towr Orde Mar | unty of 0 y Docume n er in Cou 15, 1950 | nt <u>Search</u> (url to search results page of Anne Incil 77/56 5, p. 404 | exation PDF's) <u>Effective Date</u> : | • |
| Rural neigh Incorporatio <u>Municipal B</u> <u>Status</u> : <u>Authority</u> : | bour: Co on History oundary [Towr Orde Mar | unty of 0 y Docume n er in Cou 15, 1950 | nt Search (url to search results page of Anne | exation PDF's) <u>Effective Date</u> : | • |
| Rural neigh Incorporatio <u>Municipal B</u> <u>Status</u> : <u>Authority</u> : <u>Gazette</u> : | bour: Co on History oundary [Towr Orde Mar | unty of 0 y Docume n er in Cou 15, 1950 ned as th | nt <u>Search</u> (url to search results page of Anne Incil 77/56 5, p. 404 ne Town of Beaverlodge. | exation PDF's) <u>Effective Date</u> : | • |
| Rural neigh Incorporation <u>Municipal B</u> <u>Status</u> : <u>Authority</u> : <u>Gazette</u> : <u>Comments</u> | bour: Co on Histor oundary I Towr Orde Mar Form Villaq | unty of 0 y Docume n er in Cou 15, 1950 ned as th | nt Search (url to search results page of Anne Incil 77/56 5, p. 404 ne Town of Beaverlodge. | exation PDF's) <u>Effective Date</u> : <u>Authority Date</u> : | January 24, 1956 |
| Rural neigh Incorporation Municipal B Status: Authority: Gazette: Comments Status: | bour: Co on History oundary [Towr Orde Mar Form Villag Minis | unty of 0 y Docume n er in Cou 15, 1950 ned as th ge sterial O | nt Search (url to search results page of Anne Incil 77/56 5, p. 404 ne Town of Beaverlodge. | exation PDF's) <u>Effective Date</u> : <u>Authority Date</u> : <u>Effective Date</u> : | January 24, 1956 July 31, 1929 |



Contacts Profile

Created on 6/27/2025 12:49:04PM

Town of Beaverlodge

Web Site: <u>www.beaverlodge.ca</u> Email: town@beaverlodge.ca

Hours of Operation:

9:00am-5:00pm Mon-Fri

Mayor

Gary Rycroft Email: grycroft@beaverlodge.ca

Councillors

Cyndi Corbett Calvin Mosher Hugh Graw Cody Moulds Judy Kokotilo-Bekkerus Vacant

Chief Administrative Officer

Jeff Johnston Email: jjohnston@beaverlodge.ca

MLA & Constituency

Ron Wiebe, Grande Prairie-Wapiti

The Municipal Profiles are a compilation of statistical, financial, and other information about municipalities in the Province of Alberta. The information is based on reports submitted and data made available to Alberta Municipal Affairs as of today. The Ministry is not responsible for the accuracy of the information. Users are encouraged to verify the accuracy of the information contained in the Municipal Profiles before relying on it

Municipal Code: 0021

PO Box 30 Beaverlodge, AB T0H 0C0 Phone: 780-354-2201 Fax: 780-354-2207



Statistics Profile Created on 6/27/2025 12:50:47PM

Town of Beaverlodge

Municipal Code:0021

Membership in regional services commissions

(None)

| | <u>2021</u> | <u>2020</u> | <u>2019</u> | <u>2018</u> | <u>2017</u> |
|--|-------------|-------------|-------------|-------------|-------------|
| Population | | | 2,465 | 2,465 | 2,465 |
| Total Full-Time Municipal Positions | 22 | 22 | 19 | 19 | 17 |
| Total Area of Municipality (Hectares) | 534.0 | 534.0 | 534.0 | 528.0 | 528.0 |
| Number of Hamlets (Specialized Municipalities & Municipal Districts Only) | | | | | |
| Length of all Open Roads Maintained (Kilometers) | 36.00 | 36.00 | 36.00 | 36.00 | 36.00 |
| Water Mains Length (Kilometers) | 33.00 | 33.00 | 33.00 | 33.00 | 33.00 |
| Wastewater Mains Length (Kilometers) | 25.00 | 25.00 | 25.00 | 25.00 | 25.00 |
| Storm Drainage Mains Length (Kilometers) | 2.00 | 2.00 | 2.00 | 2.00 | 2.00 |
| Number of Residences (Summer Villages Only) | | | | | |
| Number of Dwelling Units | 1,167 | 1,166 | 1,161 | 1,152 | 1,147 |



Created on 6/27/2025 12:52:39PM

Town of Beaverlodge

| | <u>2021</u> | <u>2020</u> | <u>2019</u> |
|--|---------------------|---------------|---------------|
| Assets | | | |
| Cash and Temporary Investments | \$6,130,813 | \$3,065,986 | \$1,494,966 |
| Taxes & Grants in Place of Taxes Receivable | | | |
| Current | 181,928 | 121,134 | 138,278 |
| Arrears | 83,649 | 228,275 | 150,137 |
| Allowance | 0 | 0 | 0 |
| Receivable From Other Governments | 233,705 | 338,259 | 1,726,442 |
| Loans Receivable | 0 | 0 | 0 |
| Trade and Other Receivables | 371,756 | 344,780 | 266,154 |
| Debt Charges Recoverable | 0 | 0 | 0 |
| Inventories Held for Resale | | | |
| Land | 32,449 | 0 | 0 |
| Other | 0 | 0 | 0 |
| Long Term Investments | 6,346 | 0 | 0 |
| Other Current Assets | 0 | 6,346 | 6,346 |
| Other Long Term Assets | 20,947 | 22,497 | 23,692 |
| Total Financial Assets Liabilities | \$7,061,593 | \$4,127,277 | \$3,806,015 |
| Temporary Loans Payable | \$0 | \$0 | \$0 |
| Payable to Other Governments | ¢3 0 | ¢0 0 | ¢0 0 |
| Accounts Payable & Accrued Liabilities | 757,357 | 535,350 | 914,579 |
| Deposit Liabilities | 10,272 | 7,858 | 7,545 |
| Deferred Revenue | 1,069,452 | 355,614 | 966,628 |
| Long Term Debt | 7,165,738 | 5,666,621 | 5,897,676 |
| Other Current Liabilities | 0 | 0 | 5,897,070 |
| | 0 | 54,403 | - |
| Other Long Term Liabilities Total Liabilities | | | 41,921 |
| Total Liabilities | \$9,023,940 | \$6,619,846 | \$7,828,349 |
| Net Financial Assets (Net Debt) | \$(1,962,347) | \$(2,492,569) | \$(4,022,334) |
| Non-Financial Assets | | | |
| Tangible Capital Assets | \$30,809,312 | \$30,371,500 | \$31,137,111 |
| Inventory for Consumption | 0 | 0 | 0 |
| Prepaid Expenses | 2,773 | 2,772 | 2,772 |
| Total Non-Financial Assets | \$30,812,085 | \$30,374,272 | \$31,139,883 |
| Accumulated Surplus | <u>\$28,849,738</u> | \$27,881,703 | \$27,117,549 |

The Municipal Profiles are a compilation of statistical, financial, and other information about municipalities in the Province of Alberta. The information is based on reports submitted and data made available to Alberta Municipal Affairs as of today. The Ministry is not responsible for the accuracy of the information. Users are encouraged to verify the accuracy of the information contained in the Municipal Profiles before reliving on it

Municipal Code: 0021



Created on 6/27/2025 12:52:39PM

| Town of Beaverlodge | | Μι | unicipal Code: 0021 |
|-----------------------------------|-------------|-------------|---------------------|
| Accumulated Surplus | <u>2021</u> | <u>2020</u> | <u>2019</u> |
| Unrestricted Surplus | 2,682,222 | 1,173,403 | (46,095) |
| Restricted Surplus | 2,523,942 | 2,003,421 | 1,924,209 |
| Equity in Tangible Capital Assets | 23,643,574 | 24,704,879 | 25,239,435 |

| | <u>2021</u> | <u>2020</u> | <u>2019</u> |
|------------------------|-------------|-------------|-------------|
| Debt Limit Information | | | |
| Debt limit | 9,704,946 | 10,616,166 | 10,140,744 |
| Actual debt | 7,165,738 | 5,666,621 | 5,897,676 |
| Debt servicing limit | 1,617,491 | 1,769,361 | 1,690,124 |
| Actual servicing | 598,512 | 463,871 | 463,871 |
| | | | |
| Education Taxes | 817,457 | 828,141 | 816,497 |

lberta Government

Property Tax Rates Profile

Created on 6/27/2025 12:53:38PM

Municipal Code:

Property Tax Rates (expressed in mills)



1berta

Government

Created on 6/27/2025 12:54:42PM

| Town of Beaverlodge | | | Municipal Code: 0021 |
|---|---------------------------|----------------------------|----------------------|
| | <u>2024</u> | <u>2023</u> | <u>2022</u> |
| Equalized Assessment | | | |
| Residential | \$233,021,001 | \$223,074,156 | \$222,213,854 |
| Farmland | 58,200 | 58,200 | 58,200 |
| Non-residential | 60,645,387 | 58,204,860 | 61,252,737 |
| Non-residential linear | 4,321,740 | 4,065,290 | 3,963,600 |
| Non-residential railway | 0 | 0 | 0 |
| Non-res. co-generating M&E | 0 | 0 | 0 |
| Machinery and equipment | 657,800 | 718,640 | 718,390 |
| Total = | \$298,704,128 | \$286,121,146 | \$288,206,781 |
| Equalized municipal tax rates* | 0 | 0 | 0.0109 |
| * The formula is to divide prior year's Municipal | Property Taxes by current | year's Total Equalized Ass | sessment |
| Assessment Statistics | | | |
| Total assessment services cost | \$0 | \$0 | \$0 |
| Number of Asst. Complaints Heard by Assessment Review Board | 0 | 0 | 0 |

| Gover | nment | | Location and History Pro Created on 6/27/2025 12:47:14F | | |
|---|---|--|--|---|--|
| Town o | f Bentle | еу | | | Municipal Code: 0 |
| Location D | escriptior | ו | View Location Map (url to the pdf lo | ocation map) | |
| Twp | Rge | Mer | | Longitude | Latitude |
| 40 | 1 | W5 | | 114°4' | 52°28' |
| Incorporat | ion Histor | у | | | |
| Incorporat | ion Histor | у | County Int Search (url to search results page | e of Annexation PDF's) | |
| Incorporat Municipal I <u>Status</u> : | ion Histor Boundary I Towi | y Docume n | nt <u>Search</u> (url to search results page | Effective Date: | January 01, 2001 |
| Incorporat <u>Municipal I</u> <u>Status</u> : <u>Authority</u> : | i on Histor Boundary I Towi Orde | y Docume n er in Cou | nt Search (url to search results page | | January 01, 2001 September 06, 2000 |
| Incorporat <u>Municipal I</u> <u>Status</u> : <u>Authority</u> : <u>Gazette</u> : | i on Histor Boundary I Towi Orde Mar | y Docume n er in Cou 15, 200 | uncil 353/2000 1, p. 577 | Effective Date: | - |
| Incorporat <u>Municipal I</u> <u>Status</u> : <u>Authority</u> : <u>Gazette</u> : | i on Histor Boundary I Towi Orde Mar | y Docume n er in Cou 15, 200 | nt Search (url to search results page | Effective Date: | - |
| Incorporat <u>Municipal I</u> <u>Status</u> : <u>Authority</u> : <u>Gazette</u> : <u>Comment</u> : | i on Histor Boundary I Towi Orde Mar | y Docume n er in Cou 15, 200 rporatec | uncil 353/2000 1, p. 577 | Effective Date: | - |
| <u>Status</u> : <u>Authority</u> : <u>Gazette</u> : | tion Histor Boundary I Town Orde Mar <u>s</u> : Inco Villa | y Docume n er in Cou 15, 200 rporatec | ent Search (url to search results page uncil 353/2000 1, p. 577 1 as the Town of Bentley. | Effective Date: Authority Date: | September 06, 2000 |
| Incorporat Municipal I Status: Authority: Gazette: Comment: Status: | ion Histor Boundary I Town Orde Mar <u>s</u> : Inco Villa Minis Mar | y Docume n er in Cou 15, 200 rporated ge sterial C 31, 191 | ent Search (url to search results page uncil 353/2000 1, p. 577 1 as the Town of Bentley. | Effective Date: Authority Date: Effective Date: | September 06, 2000 March 17, 1915 |



Contacts Profile

Created on 6/27/2025 12:49:04PM

Town of Bentley

Web Site: <u>www.townofbentley.ca</u> Email: info@townofbentley.ca

Hours of Operation:

8:00am-3:00pm Mon-Fri

Mayor

Greg Rathjen Email: grathjen@bentleycouncil.ca

Councillors

Lenore Eastman Brenda Valiquette Dale Grimsdale

Pamela Hansen

Chief Administrative Officer

Marc Fortais Email: mfortais@townofbentley.ca

MLA & Constituency

Honourable Jason Nixon, Rimbey-Rocky Mountain House-Sundre

The Municipal Profiles are a compilation of statistical, financial, and other information about municipalities in the Province of Alberta. The information is based on reports submitted and data made available to Alberta Municipal Affairs as of today. The Ministry is not responsible for the accuracy of the information. Users are encouraged to verify the accuracy of the information contained in the Municipal Profiles before relying on it

Municipal Code: 0024

PO Box 179 Bentley, AB T0C 0J0 Phone: 403-748-4044 Fax: 403-748-3213



Statistics Profile

Created on 6/27/2025 12:50:47PM

Town of Bentley

Municipal Code:0024

Membership in regional services commissions

Lacombe Regional Waste Services Commission

| | <u>2021</u> | <u>2020</u> | <u>2019</u> | <u>2018</u> | <u>2017</u> |
|--|-------------|-------------|-------------|-------------|-------------|
| Population | | | 1,078 | 1,078 | 1,078 |
| Total Full-Time Municipal Positions | 8 | 8 | 8 | 8 | 8 |
| Total Area of Municipality (Hectares) | 247.0 | 247.0 | 247.0 | 247.9 | 247.9 |
| Number of Hamlets (Specialized Municipalities & Municipal Districts Only) | | | | | |
| Length of all Open Roads Maintained (Kilometers) | 15.35 | 15.35 | 15.35 | 15.35 | 15.35 |
| Water Mains Length (Kilometers) | 8.17 | 8.17 | 8.17 | 7.50 | 7.50 |
| Wastewater Mains Length (Kilometers) | 8.26 | 8.26 | 8.26 | 8.00 | 8.00 |
| Storm Drainage Mains Length (Kilometers) | 3.20 | 3.20 | 3.20 | | |
| Number of Residences (Summer Villages Only) | | | | | |
| Number of Dwelling Units | 427 | 427 | 427 | 427 | 427 |

lberta Government

Municipal Code: 0024

Created on 6/27/2025 12:52:39PM

Town of Bentley

| Accoto | <u>2021</u> | <u>2020</u> | <u>2019</u> |
|---|--------------|--------------|--------------|
| Assets Cash and Temporary Investments | \$1,190,162 | \$1,541,416 | \$1,069,312 |
| Taxes & Grants in Place of Taxes Receivable | φ1,130,102 | ψ1,5+1,-10 | ψ1,009,01Z |
| Current | 114,046 | 143,862 | 153,091 |
| Arrears | 98,144 | 74,882 | 69,106 |
| Allowance | 00,144 | 0 | 00,100 |
| Receivable From Other Governments | 0 | 0 | 0 |
| Loans Receivable | 0 | 0 | 0 |
| Trade and Other Receivables | 182,292 | 140,911 | 231,888 |
| Debt Charges Recoverable | 0 | 0 | 0 |
| Inventories Held for Resale | - | - | - |
| Land | 0 | 0 | 0 |
| Other | 0 | 0 | 0 |
| Long Term Investments | 0 | 0 | 0 |
| Other Current Assets | 0 | 0 | 0 |
| Other Long Term Assets | 0 | 0 | 0 |
| Total Financial Assets | \$1,584,644 | \$1,901,071 | \$1,523,397 |
| Liabilities – | | | |
| Temporary Loans Payable | \$0 | \$0 | \$0 |
| Payable to Other Governments | 0 | 0 | 0 |
| Accounts Payable & Accrued Liabilities | 226,110 | 205,311 | 298,575 |
| Deposit Liabilities | 0 | 0 | 900 |
| Deferred Revenue | 135,718 | 346,418 | 16,381 |
| Long Term Debt | 576,433 | 953,459 | 1,322,422 |
| Other Current Liabilities | 0 | 0 | 0 |
| Other Long Term Liabilities | 62,988 | 62,988 | 62,988 |
| Total Liabilities | \$1,001,249 | \$1,568,176 | \$1,701,266 |
| Net Financial Assets (Net Debt) | \$583,395 | \$332,895 | \$(177,869) |
| Non-Financial Assets | | | |
| Tangible Capital Assets | \$14,306,993 | \$13,871,884 | \$14,132,909 |
| Inventory for Consumption | 10,000 | 10,000 | 10,000 |
| Prepaid Expenses | 60,922 | 55,851 | 58,661 |
| Total Non-Financial Assets | \$15,041,915 | \$14,594,735 | \$15,063,171 |
| Accumulated Surplus | \$15,625,310 | \$14,927,630 | \$14,885,302 |



Created on 6/27/2025 12:52:39PM

| Town of Bentley | | Μι | inicipal Code: 0024 |
|-----------------------------------|-------------|-------------|---------------------|
| Accumulated Surplus | <u>2021</u> | <u>2020</u> | <u>2019</u> |
| | | | |
| Unrestricted Surplus | 84,380 | 918 | 168,344 |
| Restricted Surplus | 1,526,274 | 1,589,308 | 1,441,925 |
| Equity in Tangible Capital Assets | 14,014,656 | 13,337,404 | 13,275,033 |

| | <u>2021</u> | <u>2020</u> | <u>2019</u> |
|------------------------|-------------|-------------|-------------|
| Debt Limit Information | | | |
| Debt limit | 3,738,179 | 2,542,788 | 3,832,365 |
| Actual debt | 576,625 | 953,459 | 1,322,422 |
| Debt servicing limit | 623,030 | 635,697 | 638,728 |
| Actual servicing | 259,200 | 408,152 | 414,661 |
| | | | |
| Education Taxes | 287,580 | 287,620 | 286,639 |

lberta Government

Property Tax Rates Profile

Created on 6/27/2025 12:53:39PM

Municipal Code:

Property Tax Rates (expressed in mills)

Aberta Government

Assessment Profile

Created on 6/27/2025 12:54:42PM

| Town of Bentley | | | Municipal Code: 0024 |
|---|-----------------------------|----------------------------|----------------------|
| | <u>2024</u> | <u>2023</u> | <u>2022</u> |
| Equalized Assessment | | | |
| Residential | \$97,758,250 | \$90,752,622 | \$92,304,500 |
| Farmland | 52,000 | 53,430 | 53,430 |
| Non-residential | 13,783,470 | 12,823,600 | 12,608,191 |
| Non-residential linear | 1,486,320 | 1,407,050 | 1,386,970 |
| Non-residential railway | 0 | 0 | 0 |
| Non-res. co-generating M&E | 0 | 0 | 0 |
| Machinery and equipment | 365,000 | 376,770 | 383,780 |
| Total = | \$113,445,040 | \$105,413,472 | \$106,736,871 |
| Equalized municipal tax rates* | 0 | 0 | 0.0109 |
| * The formula is to divide prior year's Municipal | Property Taxes by current y | /ear's Total Equalized Ass | essment |
| Assessment Statistics | | | |
| Total assessment services cost | \$0 | \$0 | \$0 |
| Number of Asst. Complaints Heard by Assessment Review Board | 0 | 0 | 0 |

| Gover | nment | | Location and History Pro Created on 6/27/2025 12:47:14P | | |
|---|--|--|--|---|-------------------------------------|
| Town c | of Black | falds | | | Municipal Code: 00 |
| Location [| Descriptio | n | View Location Map (url to the pdf lo | cation map) | |
| Fwp 39 | Rge 27 | Mer W4 | | Longitude 113°47' | Latitude 52°23' |
| | tion Histor | | County | | |
| ncorpora | tion Histor | ry | County nt Search (url to search results page | of Annexation PDF's) | |
| Incorporat Municipal <u>Status</u> : | tion Histor Boundary Tow | ry Documer n | nt Search (url to search results page | Effective Date: | April 01, 1980 |
| Incorporat <u>Municipal</u> <u>Status</u> : <u>Authority</u> : | tion Histor Boundary Tow : Ord | r y Documer n er in Cou | nt Search (url to search results page | | April 01, 1980 February 06, 1980 |
| Incorporat <u>Municipal</u> <u>Status</u> : <u>Authority</u> : <u>Gazette</u> : | tion Histor Boundary Tow : Orde Feb | r y Documer n er in Cou 29, 1980 | nt <u>Search</u> (url to search results page Incil 125/80) p. 582 | Effective Date: | • |
| Incorporat Municipal Status: Authority: Gazette: | tion Histor Boundary Tow : Orde Feb | r y Documer n er in Cou 29, 1980 | nt Search (url to search results page | Effective Date: | • |
| Incorporat Municipal <u>Status</u> : | tion Histor Boundary Tow : Orde Feb | r y Documer n er in Cou 29, 1980 med as th | nt <u>Search</u> (url to search results page Incil 125/80) p. 582 | Effective Date: | • |
| Incorporat <u>Municipal</u> <u>Status</u> : <u>Authority</u> : <u>Gazette</u> : <u>Comment</u> | tion Histor Boundary Tow : Orde : Orde :s: Forr Villa | r y Documer n er in Cou 29, 1980 med as th | nt <u>Search</u> (url to search results page Incil 125/80) p. 582 | Effective Date: Authority Date: | February 06, 1980 |
| Incorporat Municipal Status: Authority: Gazette: Comment Status: | tion Histor Boundary Tow : Ord Feb :s: Forr Villa : Ord | r y Documer n er in Cou 29, 1980 med as th | nt <u>Search</u> (url to search results page uncil 125/80) p. 582 ne Town of Blackfalds. | Effective Date: Authority Date: Effective Date: | February 06, 1980 June 17, 1904 |

The Municipal Profiles are a compilation of statistical, financial, and other information about municipalities in the Province of Alberta. The information is based on reports submitted and data made available to Alberta Municipal Affairs as of today. The Ministry is not responsible for the accuracy of the information. Users are encouraged to verify the accuracy of the information contained in the Municipal Profiles before relving on it



Contacts Profile

Created on 6/27/2025 12:49:05PM

Town of Blackfalds

Web Site: www.blackfalds.ca Email: info@blackfalds.com

Hours of Operation: 8:30am-4:30pm Mon-Fri

Mavor Jamie Hoover Email: jhoover@blackfalds.ca

Councillors

Marina Appel Jim Sands

Edna Coulter Laura Svab

Brenda Dennis Vacant

Chief Administrative Officer

Kim Isaak Email: kisaak@blackfalds.ca

MLA & Constituency

Jennifer Johnson, Lacombe-Ponoka

The Municipal Profiles are a compilation of statistical, financial, and other information about municipalities in the Province of Alberta . The information is based on reports submitted and data made available to Alberta Municipal Affairs as of today. The Ministry is not responsible for the accuracy of the information. Users are encouraged to verify the accuracy of the information contained in the Municipal Profiles before relvina on it 1

Municipal Code: 0031

PO Box 220 Blackfalds, AB T0M 0J0 Phone: 403-885-4677 Fax: 403-885-4610



Statistics Profile Created on 6/27/2025 12:50:47PM

Town of Blackfalds

Municipal Code:0031

Membership in regional services commissions

North Red Deer Regional Wastewater Services Commission

North Red Deer River Water Services Commission

| | <u>2021</u> | <u>2020</u> | <u>2019</u> | <u>2018</u> | <u>2017</u> |
|--|-------------|-------------|-------------|-------------|-------------|
| Population | | | 10,125 | 10,125 | 9,916 |
| Total Full-Time Municipal Positions | 77 | 78 | 70 | 66 | 64 |
| Total Area of Municipality (Hectares) | 1,690.0 | 1,690.0 | 1,690.0 | 1,689.2 | 1,689.2 |
| Number of Hamlets (Specialized Municipalities & Municipal Districts Only) | | | | | |
| Length of all Open Roads Maintained (Kilometers) | 91.87 | 91.87 | 91.87 | 91.87 | 91.60 |
| Water Mains Length (Kilometers) | 80.01 | 72.75 | 70.95 | 70.95 | 70.70 |
| Wastewater Mains Length (Kilometers) | 75.08 | 66.35 | 66.35 | 66.35 | 62.30 |
| Storm Drainage Mains Length (Kilometers) | 44.24 | 42.34 | 41.65 | 41.65 | 41.40 |
| Number of Residences (Summer Villages Only) | | | | | |
| Number of Dwelling Units | 4,337 | 4,337 | 4,337 | 4,337 | 4,337 |



Created on 6/27/2025 12:52:40PM

Town of Blackfalds

| Acceta | <u>2021</u> | <u>2020</u> | <u>2019</u> |
|---|---------------|---------------|-------------------------|
| Assets | \$21,640,784 | \$23,880,038 | \$11,181,496 |
| Cash and Temporary Investments Taxes & Grants in Place of Taxes Receivable | ΨΖ Ι,ΟΤΟ,ΙΟΤ | ψ23,000,030 | ψΠ,ΤΟΤ, 1 30 |
| Current | 507,549 | 574,009 | 530,658 |
| Arrears | 96,310 | 4,276 | 16,259 |
| Allowance | 0 | 4,270 0 | 0 |
| Receivable From Other Governments | 0 | 0 | 0 |
| Loans Receivable | 0 | 0 | 0 |
| Trade and Other Receivables | 5,098,059 | 3,743,149 | 1,963,793 |
| Debt Charges Recoverable | 0 | 0 | 0 |
| Inventories Held for Resale | - | - | - |
| Land | 0 | 0 | 0 |
| Other | 0 | 0 | 0 |
| Long Term Investments | 8,502,424 | 8,407,178 | 238,455 |
| Other Current Assets | 0 | 0 | 16,274,333 |
| Other Long Term Assets | 0 | 0 | 0 |
| Total Financial Assets | \$35,845,126 | \$36,608,650 | \$30,204,994 |
| Liabilities – | | | |
| Temporary Loans Payable | \$0 | \$0 | \$0 |
| Payable to Other Governments | 0 | 0 | 0 |
| Accounts Payable & Accrued Liabilities | 5,019,348 | 3,795,562 | 1,369,281 |
| Deposit Liabilities | 602,510 | 519,249 | 739,163 |
| Deferred Revenue | 4,228,101 | 3,737,662 | 230,962 |
| Long Term Debt | 22,363,756 | 13,811,067 | 7,337,802 |
| Other Current Liabilities | 0 | 297,362 | 411,299 |
| Other Long Term Liabilities | 337,523 | 0 | 0 |
| Total Liabilities | \$32,551,238 | \$22,160,902 | \$10,088,507 |
| Net Financial Assets (Net Debt) | \$3,293,888 | \$14,447,748 | \$20,116,487 |
| Non-Financial Assets | | | |
| Tangible Capital Assets | \$188,061,621 | \$170,575,093 | \$156,263,192 |
| Inventory for Consumption | 266,029 | 229,614 | 271,052 |
| Prepaid Expenses | 73,994 | 25,592 | 217,003 |
| Total Non-Financial Assets | \$188,401,644 | \$170,830,299 | \$156,751,247 |
| Accumulated Surplus | \$191,695,532 | \$185,278,047 | \$176,867,734 |

The Municipal Profiles are a compilation of statistical, financial, and other information about municipalities in the Province of Alberta. The information is based on reports submitted and data made available to Alberta Municipal Affairs as of today. The Ministry is not responsible for the accuracy of the information. Users are encouraged to verify the accuracy of the information contained in the Municipal Profiles before reliving on it

Municipal Code: 0031



Created on 6/27/2025 12:52:40PM

| Town of Blackfalds | | M | lunicipal Code: 0031 |
|-----------------------------------|-------------|-------------|----------------------|
| | <u>2021</u> | <u>2020</u> | <u>2019</u> |
| Accumulated Surplus | | | |
| Unrestricted Surplus | 4,291,026 | 5,399,360 | 2,916,805 |
| Restricted Surplus | 21,706,641 | 23,114,661 | 25,025,539 |
| Equity in Tangible Capital Assets | 165,697,865 | 156,764,026 | 148,925,390 |

| | <u>2021</u> | <u>2020</u> | <u>2019</u> |
|------------------------|-------------|-------------|-------------|
| Debt Limit Information | | | |
| Debt limit | 36,416,240 | 36,573,015 | 37,393,806 |
| Actual debt | 22,363,756 | 13,811,067 | 7,337,802 |
| Debt servicing limit | 6,069,373 | 6,095,503 | 6,232,301 |
| Actual servicing | 1,768,350 | 2,259,402 | 1,832,044 |
| | | | |
| Education Taxes | 3,545,942 | 3,566,681 | 3,657,663 |

lberta Government

Property Tax Rates Profile

Created on 6/27/2025 12:53:39PM

Municipal Code:

Property Tax Rates (expressed in mills)



1berta

Government

Created on 6/27/2025 12:54:42PM

| Town of Blackfalds | | | Municipal Code: 0031 |
|---|------------------------------|-----------------------------|----------------------|
| | <u>2024</u> | <u>2023</u> | <u>2022</u> |
| Equalized Assessment | | | |
| Residential | \$1,274,104,455 | \$1,183,842,334 | \$1,139,669,576 |
| Farmland | 83,010 | 83,010 | 83,010 |
| Non-residential | 147,191,757 | 136,748,768 | 138,352,569 |
| Non-residential linear | 15,556,820 | 14,915,150 | 14,360,650 |
| Non-residential railway | 0 | 0 | 0 |
| Non-res. co-generating M&E | 0 | 0 | 0 |
| Machinery and equipment | 7,459,290 | 7,010,650 | 6,923,900 |
| Total | \$1,444,395,332 | \$1,342,599,912 | \$1,299,389,705 |
| Equalized municipal tax rates* | 0 | 0 | 0.0089 |
| * The formula is to divide prior year's Municipa | al Property Taxes by current | ' year's Total Equalized As | ssessment |
| Assessment Statistics | | | |
| Total assessment services cost | \$0 | \$0 | \$0 |
| Number of Asst. Complaints Heard by Assessment Review Board | 0 | 0 | 0 |

| Ab Gove | | | on and History Profile on 6/27/2025 12:47:14PM | |
|---|--|--|---|--|
| Town | of Bon A | Accord | | Municipal Code: 00 |
| Location | Descriptio | n <u>View Loc</u> | ation Map (url to the pdf location map) | |
| Twp | Rge | Mer | Longitude | Latitude |
| 56 | 23 | W4 | 113°25' | 53°50' |
| ncorpora | ation Histo | - | | |
| Incorpora Municipal | ation Histor | y Document Search | (url to search results page of Annexation PDF's) | |
| Incorpora <u>Municipa</u> <u>Status</u> : | ation Histor Boundary Tow | r y Document Search | Effective Date: | November 20, 1979 |
| Incorpora <u>Municipal</u> <u>Status</u> : Authority | ation Histor <u>I Boundary</u> Tow <u>/</u> : Ord | r y Document Search n er in Council 1029/ | 79 <u>Effective Date</u> : Authority Date: | , |
| Incorpora <u>Municipal</u> <u>Status</u> : <u>Authority</u> <u>Gazette</u> : | ation Histor Boundary Tow <u>(</u> : Ord Nov | ry Document Search n er in Council 1029/ 30, 1979, p. 3838 | 79 <u>Effective Date</u> : Authority Date: | , |
| Incorpora <u>Municipal</u> <u>Status</u> : <u>Authority</u> <u>Gazette</u> : | ation Histor Boundary Tow <u>(</u> : Ord Nov | r y Document Search n er in Council 1029/ | 79 <u>Effective Date</u> : Authority Date: | November 20, 1979 November 07, 1979 |
| Incorpora | ation Histor Boundary Tow <u>(</u> : Ord Nov | n er in Council 1029/ 30, 1979, p. 3838 ned as the Town of | 79 <u>Effective Date</u> : Authority Date: | , |
| Incorpora <u>Municipal</u> <u>Status</u> : <u>Authority</u> <u>Gazette</u> : <u>Commen</u> | ation Histor I Boundary Tow <u>(</u> : Ord Nov (<u>ts</u> : Forn Villa | n er in Council 1029/ 30, 1979, p. 3838 ned as the Town of | 79 <u>Effective Date</u> : Authority Date: f Bon Accord. | November 07, 1979 |
| Incorpora Municipal Status: Authority Gazette: Commen Status: | ation Histor <u>I Boundary</u> Tow <u>ts</u> : Ord Nov t <u>s</u> : Forn Villa <u>t</u> : Mini Apr | ry Document Search n er in Council 1029/ 30, 1979, p. 3838 ned as the Town of ge sterial Order 74 15, 1964, p. 876 | 79 Effective Date: Authority Date: f Bon Accord. Effective Date: | November 07, 1979 January 01, 1964 |



Contacts Profile

Created on 6/27/2025 12:49:05PM

Town of Bon Accord

Web Site: <u>www.bonaccord.ca</u> Email: info@bonaccord.ca

Email: Info@bonaccord.ca

Hours of Operation: 8:00am-4:00pm Mon-Fri

Mayor

Brian Holden Email: bholden@bonaccord.ca

Councillors

Lynn Bidney Tanya May Lacey Laing

Timothy J. Larson

Chief Administrative Officer

Jodi Brown Email: CAO@bonaccord.ca

MLA & Constituency

Honourable Dale Nally, Morinville-St. Albert

The Municipal Profiles are a compilation of statistical, financial, and other information about municipalities in the Province of Alberta. The information is based on reports submitted and data made available to Alberta Municipal Affairs as of today. The Ministry is not responsible for the accuracy of the information. Users are encouraged to verify the accuracy of the information contained in the Municipal Profiles before relying on it

Municipal Code: 0034

PO Box 779 Bon Accord, AB T0A 0K0 **Phone:** 780-921-3550 **Fax:** 780-921-3585



Statistics Profile Created on 6/27/2025 12:50:48PM

Town of Bon Accord

Municipal Code:0034

Membership in regional services commissions

ARROW Utilities operating as ARROW Utilities

Capital Region Assessment Services Commission

Capital Region Northeast Water Services Commission

Roseridge Waste Management Services Commission

| | <u>2021</u> | <u>2020</u> | <u>2019</u> | <u>2018</u> | <u>2017</u> |
|--|-------------|-------------|-------------|-------------|-------------|
| Population | | | 1,529 | 1,529 | 1,529 |
| Total Full-Time Municipal Positions | 11 | 11 | 12 | 11 | 12 |
| Total Area of Municipality (Hectares) | 401.0 | 401.0 | 401.0 | 405.3 | 211.0 |
| Number of Hamlets (Specialized Municipalities & Municipal Districts Only) | | | | | |
| Length of all Open Roads Maintained (Kilometers) | 16.33 | 16.33 | 16.33 | 16.33 | 15.58 |
| Water Mains Length (Kilometers) | 10.83 | 10.83 | 10.83 | 10.83 | 10.83 |
| Wastewater Mains Length (Kilometers) | 10.22 | 10.22 | 10.22 | 10.22 | 10.22 |
| Storm Drainage Mains Length (Kilometers) | 1.86 | 1.86 | 1.86 | 1.86 | 1.86 |
| Number of Residences (Summer Villages Only) | | | | | |
| Number of Dwelling Units | 586 | 585 | 585 | 585 | 583 |



Created on 6/27/2025 12:52:40PM

Town of Bon Accord

| | <u>2021</u> | <u>2020</u> | <u>2019</u> |
|---|--------------|--------------|--------------|
| Assets | | | |
| Cash and Temporary Investments | \$2,697,127 | \$1,932,400 | \$1,654,537 |
| Taxes & Grants in Place of Taxes Receivable | | | |
| Current | 51,080 | 94,383 | 103,109 |
| Arrears | 30,716 | 79,913 | 43,676 |
| Allowance | 0 | 0 | 0 |
| Receivable From Other Governments | 130,226 | 419,578 | 140,877 |
| Loans Receivable | 0 | 0 | 0 |
| Trade and Other Receivables | 128,761 | 145,808 | 96,027 |
| Debt Charges Recoverable | 0 | 0 | 0 |
| Inventories Held for Resale | | | |
| Land | 142,498 | 214,558 | 214,558 |
| Other | 0 | 0 | 0 |
| Long Term Investments | 0 | 0 | 0 |
| Other Current Assets | 0 | 0 | 0 |
| Other Long Term Assets | 0 | 0 | 0 |
| Total Financial Assets | \$3,180,408 | \$2,886,640 | \$2,252,784 |
| Liabilities | | | |
| Temporary Loans Payable | \$0 | \$0 | \$0 |
| Payable to Other Governments | 309,660 | 0 | 0 |
| Accounts Payable & Accrued Liabilities | 0 | 235,028 | 201,810 |
| Deposit Liabilities | 74,240 | 70,628 | 68,368 |
| Deferred Revenue | 58,988 | 170,732 | 11,348 |
| Long Term Debt | 1,552,824 | 1,742,584 | 1,205,201 |
| Other Current Liabilities | 0 | 0 | 0 |
| Other Long Term Liabilities | 0 | 0 | 0 |
| Total Liabilities | \$1,995,712 | \$2,218,972 | \$1,486,727 |
| Net Financial Assets (Net Debt) | \$1,184,696 | \$667,668 | \$766,057 |
| Non-Financial Assets | | | |
| Tangible Capital Assets | \$15,369,826 | \$15,206,009 | \$13,975,983 |
| Inventory for Consumption | 0 | 0 | 0 |
| Prepaid Expenses | 1,378 | 1,811 | 22,283 |
| Total Non-Financial Assets | \$15,371,204 | \$15,207,820 | \$13,998,266 |
| Accumulated Surplus | \$16,555,900 | \$15,875,488 | \$14,764,323 |

The Municipal Profiles are a compilation of statistical, financial, and other information about municipalities in the Province of Alberta. The information is based on reports submitted and data made available to Alberta Municipal Affairs as of today. The Ministry is not responsible for the accuracy of the information. Users are encouraged to verify the accuracy of the information contained in the Municipal Profiles before relying on it

Municipal Code: 0034



Created on 6/27/2025 12:52:40PM

| Town of Bon Accord | | Μι | unicipal Code: 0034 |
|-----------------------------------|-------------|-------------|---------------------|
| Accumulated Surplus | <u>2021</u> | <u>2020</u> | <u>2019</u> |
| Unrestricted Surplus | 867,888 | 825,593 | 547,071 |
| Restricted Surplus | 1,871,010 | 1,586,470 | 1,446,470 |
| Equity in Tangible Capital Assets | 13,817,002 | 13,463,425 | 12,770,782 |

| | <u>2021</u> | <u>2020</u> | <u>2019</u> |
|------------------------|-------------|-------------|-------------|
| Debt Limit Information | | | |
| Debt limit | 5,212,892 | 4,773,756 | 4,722,924 |
| Actual debt | 1,552,824 | 1,742,584 | 1,205,201 |
| Debt servicing limit | 868,815 | 795,626 | 787,154 |
| Actual servicing | 203,209 | 231,294 | 156,265 |
| | | | |
| Education Taxes | 389,225 | 392,268 | 397,631 |

lberta Government

Property Tax Rates Profile

Created on 6/27/2025 12:53:39PM

Municipal Code:

Property Tax Rates (expressed in mills)

Assessment Profile

1berta

Government

Created on 6/27/2025 12:54:43PM

| Town of Bon Accord | | | Municipal Code: 0034 |
|---|---------------------------|----------------------------|----------------------|
| | <u>2024</u> | <u>2023</u> | <u>2022</u> |
| Equalized Assessment | | | |
| Residential | \$150,568,843 | \$143,163,731 | \$137,463,975 |
| Farmland | 162,300 | 162,300 | 162,300 |
| Non-residential | 5,692,600 | 5,150,569 | 4,867,158 |
| Non-residential linear | 1,868,180 | 1,727,210 | 1,704,780 |
| Non-residential railway | 0 | 0 | 0 |
| Non-res. co-generating M&E | 0 | 0 | 0 |
| Machinery and equipment | 47,090 | 45,080 | 44,810 |
| Total = | \$158,339,013 | \$150,248,890 | \$144,243,023 |
| Equalized municipal tax rates* | 0 | 0 | 0.0106 |
| * The formula is to divide prior year's Municipal | Property Taxes by current | year's Total Equalized Ass | sessment |
| Assessment Statistics | | | |
| Total assessment services cost | \$0 | \$0 | \$0 |
| Number of Asst. Complaints Heard by Assessment Review Board | 0 | 0 | 0 |

| Albe | nment | | Location and History Profile Created on 6/27/2025 12:47:14PM | 9 | |
|---|---|--|---|---|---|
| Town c | of Bonn | yville | | | Municipal Code: 00 |
| Location D | Descriptio | n | View Location Map (url to the pdf locat | tion map) | |
| Twp 61 | Rge 5 | Mer W4 | | Longitude 110°44' | Latitude 54°16' |
| | | • | District of Bonnyville No. 87 | | |
| Incorporat | tion Histor | r y | District of Bonnyville No. 87 Int Search (url to search results page of | Annexation PDF's) | |
| Incorporat Municipal | tion Histor | r y Documer | | Annexation PDF's) | February 03, 1948 |
| Incorporat Municipal <u>Status</u> : | tion Histor Boundary Tow | r y Documer | nt <u>Search</u> (url to search results page of | | February 03, 1948 February 03, 1948 |
| Incorporat <u>Municipal</u> <u>Status</u> : <u>Authority</u> : | tion Histor Boundary Tow : Proo Feb | r y Documer n clamation 14, 1948 | n <u>t Search</u> (url to search results page of 8, p. 161 | Effective Date: | • |
| Incorporat Municipal Status: Authority: Gazette: | tion Histor Boundary Tow : Proo Feb | r y Documer n clamation 14, 1948 | nt <u>Search</u> (url to search results page of | Effective Date: | • |
| Incorporat | tion Histor Boundary Tow : Proo Feb | r y Documer n clamation 14, 1948 med as th | n <u>t Search</u> (url to search results page of 8, p. 161 | Effective Date: | • |
| Incorporat <u>Municipal</u> <u>Status</u> : <u>Authority</u> : <u>Gazette</u> : <u>Comment</u> | tion Histor Boundary Tow : Proc Feb <u>s</u> : Forr Villa | r y Documer n clamation 14, 1948 med as th | n <u>t Search</u> (<i>url to search results page of</i> 9, p. 161 ne Town of Bonnyville. | <u>Effective Date</u> : <u>Authority Date</u> : | February 03, 1948 |
| Incorporat Municipal Status: Authority: Gazette: Comment Status: | tion Histor Boundary Tow : Proo Feb <u>s</u> : Forr Villa : Mini | r y Documer n clamation 14, 1948 ned as th | nt <u>Search</u> (url to search results page of 3, p. 161 ne Town of Bonnyville. | Effective Date: Authority Date: Effective Date: | February 03, 1948 September 19, 1929 |



Contacts Profile

Created on 6/27/2025 12:49:05PM

Town of Bonnyville

Web Site: www.town.bonnyville.ab.ca Email: admin@town.bonnyville.ab.ca

Hours of Operation:

8:30am-4:30pm Mon-Fri

Mavor

Elisa Brosseau Email: ebrosseau@town.bonnyville.ab.ca

Councillors

Kayla Blanchette Neil Langridge

Byron Johnson Brian McEvoy

Phil Kushnir David Sharun

Chief Administrative Officer

Quinton Wintfley Email: qwintfley@town.bonnyville.ab.ca

MLA & Constituency

Scott Cyr, Bonnyville-Cold Lake-St. Paul

The Municipal Profiles are a compilation of statistical, financial, and other information about municipalities in the Province of Alberta . The information is based on reports submitted and data made available to Alberta Municipal Affairs as of today. The Ministry is not responsible for the accuracy of the information. Users are encouraged to verify the accuracy of the information contained in the Municipal Profiles before relvina on it 1

Municipal Code: 0035

PO Bag 1006 Bonnyville, AB T9N 2J7 Phone: 780-826-3496 Fax: 780-826-4806



Statistics Profile Created on 6/27/2025 12:50:48PM

Town of Bonnyville

Municipal Code:0035

Membership in regional services commissions

Beaver River Regional Waste Management Commission

Bonnyville Regional Water Services Commission

| | <u>2021</u> | <u>2020</u> | <u>2019</u> | <u>2018</u> | <u>2017</u> |
|--|-------------|-------------|-------------|-------------|-------------|
| Population | | | 6,422 | 6,422 | 6,422 |
| Total Full-Time Municipal Positions | 55 | 55 | 57 | 56 | 57 |
| Total Area of Municipality (Hectares) | 1,688.0 | 1,688.0 | 1,688.0 | 1,675.0 | 1,675.0 |
| Number of Hamlets (Specialized Municipalities & Municipal Districts Only) | | | | | |
| Length of all Open Roads Maintained (Kilometers) | 115.34 | 114.93 | 114.93 | 114.93 | 114.93 |
| Water Mains Length (Kilometers) | 101.34 | 100.92 | 97.60 | 97.60 | 97.60 |
| Wastewater Mains Length (Kilometers) | 54.89 | 54.57 | 54.57 | 54.57 | 54.57 |
| Storm Drainage Mains Length (Kilometers) | 13.25 | 13.25 | 13.25 | 13.25 | 13.25 |
| Number of Residences (Summer Villages Only) | | | | | |
| Number of Dwelling Units | 2,341 | 2,322 | 2,281 | 2,294 | 2,293 |



Created on 6/27/2025 12:52:40PM

Town of Bonnyville

<u>2021</u> 2020 <u>2019</u> Assets \$23,924,907 \$23,001,404 \$16,874,745 Cash and Temporary Investments Taxes & Grants in Place of Taxes Receivable Current 534,402 630,817 578,178 552,997 557,698 Arrears 673,617 0 0 0 Allowance **Receivable From Other Governments** 2,194,484 4,033,059 19,602,574 Loans Receivable 0 0 0 14,414,448 Trade and Other Receivables 15,442,207 16,464,828 **Debt Charges Recoverable** 0 0 0 Inventories Held for Resale Land 0 0 0 Other 0 0 0 0 0 0 Long Term Investments 0 0 0 Other Current Assets 0 0 0 Other Long Term Assets **Total Financial Assets** \$41,741,858 \$43,660,484 \$54,078,023 Liabilities \$0 \$0 \$0 **Temporary Loans Payable** Payable to Other Governments 0 0 0 3,773,071 6,462,815 14,584,640 Accounts Payable & Accrued Liabilities **Deposit Liabilities** 413,284 408,384 443,272 **Deferred Revenue** 4,471,601 10,346,201 13,472,619 Long Term Debt 15,125,339 14,206,830 16,015,359 Other Current Liabilities 0 0 0 0 Other Long Term Liabilities 0 0 **Total Liabilities** \$22,864,786 \$32,342,739 \$44,515,890 \$18,877,072 \$11,317,745 Net Financial Assets (Net Debt) \$9,562,133 **Non-Financial Assets Tangible Capital Assets** \$136,553,657 \$223,689,372 \$200,028,174 Inventory for Consumption 250,747 303,933 276,549 Prepaid Expenses 74,134 80,980 26,119 **Total Non-Financial Assets** \$136,878,538 \$224,074,285 \$200,330,842 **Accumulated Surplus** \$155,755,610 \$235,392,030 \$209,892,975

The Municipal Profiles are a compilation of statistical, financial, and other information about municipalities in the Province of Alberta. The information is based on reports submitted and data made available to Alberta Municipal Affairs as of today. The Ministry is not responsible for the accuracy of the information. Users are encouraged to verify the accuracy of the information contained in the Municipal Profiles before relving on it

Municipal Code: 0035



Created on 6/27/2025 12:52:40PM

| Town of Bonnyville | | N | lunicipal Code: 0035 |
|-----------------------------------|-------------|-------------|----------------------|
| | <u>2021</u> | <u>2020</u> | <u>2019</u> |
| Accumulated Surplus | | | |
| Unrestricted Surplus | 36,155 | 613,848 | 65,091 |
| Restricted Surplus | 33,372,628 | 26,214,149 | 25,815,069 |
| Equity in Tangible Capital Assets | 122,346,827 | 208,564,033 | 184,012,815 |

| | <u>2021</u> | <u>2020</u> | <u>2019</u> |
|------------------------|-------------|-------------|-------------|
| Debt Limit Information | | | |
| Debt limit | 27,280,059 | 24,124,263 | 25,532,444 |
| Actual debt | 14,206,830 | 15,125,339 | 16,015,359 |
| Debt servicing limit | 4,546,677 | 4,020,711 | 4,255,407 |
| Actual servicing | 1,391,848 | 1,391,849 | 1,391,849 |
| | | | |
| Education Taxes | 2,872,599 | 2,930,519 | 3,351,180 |

lberta Government

Property Tax Rates Profile

Created on 6/27/2025 12:53:39PM

Municipal Code:

Property Tax Rates (expressed in mills)



Government

Assessment Profile

Created on 6/27/2025 12:54:43PM

| Town of Bonnyville | | | Municipal Code: 0035 |
|---|---------------------------|----------------------------|----------------------|
| | <u>2024</u> | <u>2023</u> | <u>2022</u> |
| Equalized Assessment | | | |
| Residential | \$592,846,168 | \$569,041,455 | \$582,653,984 |
| Farmland | 540,500 | 149,620 | 151,320 |
| Non-residential | 336,819,876 | 355,585,710 | 342,260,265 |
| Non-residential linear | 13,623,750 | 13,200,550 | 12,969,560 |
| Non-residential railway | 0 | 0 | 0 |
| Non-res. co-generating M&E | 0 | 0 | 0 |
| Machinery and equipment | 238,880 | 209,490 | 191,710 |
| Total = | \$944,069,174 | \$938,186,825 | \$938,226,839 |
| Equalized municipal tax rates* | 0 | 0 | 0.0085 |
| * The formula is to divide prior year's Municipal | Property Taxes by current | year's Total Equalized Ass | sessment |
| Assessment Statistics | | | |
| Total assessment services cost | \$0 | \$0 | \$0 |
| Number of Asst. Complaints Heard by Assessment Review Board | 0 | 0 | 0 |

| Govern | iment | | Created on 6/27/2025 12:47:15PM | | |
|---|---|--|---|---|---------------------------------------|
| Town of | f Bow I | sland | | | Municipal Code: 00 |
| Location D | escriptio | n | View Location Map (url to the pdf location ma | ap) | |
| Гwp 10 | Rge 11 | Mer W4 | | Longitude 111°22' | Latitude 49°52' |
| ncorporati | on Histor | у У | Forty Mile No. 8 | | |
| Incorporati Municipal E | on Histor Boundary | 'y Docume | ent <u>Search</u> (url to search results page of Anne) | | Fabruary 04, 4040 |
| Incorporati <u>Municipal E</u> <u>Status</u> : | on Histor Boundary Tow | y Docume | ent <u>Search</u> (url to search results page of Anne) | Effective Date: | February 01, 1912 |
| Incorporati <u>Municipal E</u> <u>Status</u> : <u>Authority</u> : | on Histor Boundary Tow Orde | y Docume n er in Cou | ent Search (url to search results page of Anne) Luncil 80/12 | | February 01, 1912 January 30, 1912 |
| Incorporati <u>Municipal E</u> <u>Status</u> : <u>Authority</u> : <u>Gazette</u> : | on Histor Boundary Tow Orde Feb | y Docume n er in Cou 15, 191 | ent Search (url to search results page of Anne) Luncil 80/12 | Effective Date: | - |
| Incorporati <u>Municipal E</u> <u>Status</u> : <u>Authority</u> : <u>Gazette</u> : <u>Comments</u> | on Histor Boundary Tow Orde Feb :: Erec | y Docume n er in Cou 15, 1912 | ent Search (url to search results page of Annex uncil 80/12 2, p. 66 he Town of Bow Island. | Effective Date: Authority Date: | January 30, 1912 |
| Incorporati Municipal E Status: Authority: Gazette: Comments Status: | on Histor Boundary Tow Orde Feb :: Erec Villa | Ty Docume n er in Cou 15, 1912 cted as t | ent Search (url to search results page of Annex uncil 80/12 <u>4</u> 2, p. 66 he Town of Bow Island. <u>E</u> | Effective Date: Authority Date: Effective Date: | January 30, 1912 June 14, 1910 |
| Incorporati <u>Municipal E</u> <u>Status</u> : <u>Authority</u> : <u>Gazette</u> : <u>Comments</u> | on Histor Soundary Tow Orde Feb :: Erec Villa Orde | y Docume n er in Cou 15, 191 cted as t ge er in Cou | ent Search (url to search results page of Annex uncil 80/12 <u>4</u> 2, p. 66 he Town of Bow Island. <u>E</u> | Effective Date: Authority Date: | January 30, 1912 |



Contacts Profile

Created on 6/27/2025 12:49:06PM

Town of Bow Island

Web Site: www.bowisland.com Email: dave@bowisland.com

Hours of Operation:

8:30am-4:30pm Mon-Fri

Mavor

Gordon Reynolds Email: mayor@bowisland.com

Councillors

Denise Curliss Kimberly Gail Mitchell David Harrison William Ressler Terrie Matz Shannon Kimberly Strom

Chief Administrative Officer

David Matz Email: dave@bowisland.com

MLA & Constituency

Honourable Grant Hunter, Taber-Warner

The Municipal Profiles are a compilation of statistical, financial, and other information about municipalities in the Province of Alberta . The information is based on reports submitted and data made available to Alberta Municipal Affairs as of today. The Ministry is not responsible for the accuracy of the information. Users are encouraged to verify the accuracy of the information contained in the Municipal Profiles before relvina on it

Municipal Code: 0039

PO Box 100 Bow Island, AB T0K 0G0 Phone: 403-545-2522 Fax: 403-545-6642



Statistics Profile Created on 6/27/2025 12:50:48PM

Town of Bow Island

Municipal Code:0039

Membership in regional services commissions

Highway 3 Regional Water Services Commission

North Forty Mile Regional Waste Management Services Commission

| | <u>2021</u> | <u>2020</u> | <u>2019</u> | <u>2018</u> | <u>2017</u> |
|--|-------------|-------------|-------------|-------------|-------------|
| Population | | | 2,043 | 2,043 | 2,043 |
| Total Full-Time Municipal Positions | 17 | 17 | 17 | 16 | 16 |
| Total Area of Municipality (Hectares) | 594.0 | 594.0 | 594.0 | 573.6 | 573.6 |
| Number of Hamlets (Specialized Municipalities & Municipal Districts Only) | | | | | |
| Length of all Open Roads Maintained (Kilometers) | 36.21 | 36.21 | 36.21 | 36.21 | 36.21 |
| Water Mains Length (Kilometers) | 23.55 | 23.55 | 23.55 | 23.55 | 23.55 |
| Wastewater Mains Length (Kilometers) | 21.11 | 21.11 | 21.11 | 21.11 | 21.11 |
| Storm Drainage Mains Length (Kilometers) | 1.00 | 1.00 | 1.00 | 1.00 | 1.00 |
| Number of Residences (Summer Villages Only) | | | | | |
| Number of Dwelling Units | 782 | 778 | 777 | 775 | 688 |



Created on 6/27/2025 12:52:40PM

Town of Bow Island

2021 2020 <u>2019</u> Assets \$1,993,911 \$2,809,118 \$3,093,806 Cash and Temporary Investments Taxes & Grants in Place of Taxes Receivable Current 51,760 48,720 64,658 Arrears 115,291 105,251 72,723 0 0 0 Allowance 197,039 265.010 **Receivable From Other Governments** 20,382 0 Loans Receivable 0 0 744,307 742,010 Trade and Other Receivables 824,831 **Debt Charges Recoverable** 0 0 0 Inventories Held for Resale Land 1,545,038 1,551,728 1,553,244 Other 0 0 0 506,260 10 10 Long Term Investments 0 0 0 Other Current Assets 0 0 0 Other Long Term Assets **Total Financial Assets** \$5,153,606 \$5,521,847 \$5,629,654 Liabilities \$0 \$0 \$0 **Temporary Loans Payable** Payable to Other Governments 0 0 25,056 650,840 974,924 775,613 Accounts Payable & Accrued Liabilities **Deposit Liabilities** 17,600 18,301 17,793 **Deferred Revenue** 247,249 564,442 769,524 Long Term Debt 2,327,245 2.449.855 2,653,327 Other Current Liabilities 0 0 0 0 0 Other Long Term Liabilities 121,367 **Total Liabilities** \$4,007,522 \$4,241,313 \$3,364,301 \$1,789,305 \$1,514,325 \$1,388,341 Net Financial Assets (Net Debt) **Non-Financial Assets Tangible Capital Assets** \$17,289,156 \$17,399,632 \$16,587,978 Inventory for Consumption 322,125 221,087 104,026 Prepaid Expenses 203,916 233 1,150 **Total Non-Financial Assets** \$17,815,197 \$17,620,952 \$16,693,154 Accumulated Surplus \$19,604,502 \$19,135,277 \$18,081,495

The Municipal Profiles are a compilation of statistical, financial, and other information about municipalities in the Province of Alberta. The information is based on reports submitted and data made available to Alberta Municipal Affairs as of today. The Ministry is not responsible for the accuracy of the information. Users are encouraged to verify the accuracy of the information contained in the Municipal Profiles before relving on it

Municipal Code: 0039



Created on 6/27/2025 12:52:40PM

| Town of Bow Island | | Μι | unicipal Code: 0039 |
|-----------------------------------|-------------|-------------|---------------------|
| | <u>2021</u> | <u>2020</u> | <u>2019</u> |
| Accumulated Surplus | | | |
| Unrestricted Surplus | 2,531,969 | 2,168,204 | 2,168,203 |
| Restricted Surplus | 2,110,622 | 2,362,985 | 2,324,334 |
| Equity in Tangible Capital Assets | 14,961,911 | 14,604,088 | 13,588,958 |

| | <u>2021</u> | <u>2020</u> | <u>2019</u> |
|------------------------|-------------|-------------|-------------|
| Debt Limit Information | | | |
| Debt limit | 6,774,137 | 6,076,676 | 6,299,333 |
| Actual debt | 2,327,245 | 2,449,855 | 2,653,327 |
| Debt servicing limit | 1,129,023 | 1,012,779 | 1,049,889 |
| Actual servicing | 261,292 | 249,061 | 279,061 |
| | | | |
| Education Taxes | 510,921 | 491,868 | 466,150 |

lberta Government

Property Tax Rates Profile

Created on 6/27/2025 12:53:39PM

Municipal Code:

Property Tax Rates (expressed in mills)

Assessment Profile

1berta

Government

Created on 6/27/2025 12:54:43PM

| Town of Bow Island | | | Municipal Code: 0039 |
|---|---------------------------|----------------------------|----------------------|
| | <u>2024</u> | <u>2023</u> | <u>2022</u> |
| Equalized Assessment | | | |
| Residential | \$145,836,700 | \$137,390,160 | \$134,583,481 |
| Farmland | 64,220 | 64,220 | 64,220 |
| Non-residential | 45,611,337 | 41,213,253 | 39,323,486 |
| Non-residential linear | 3,322,430 | 3,122,610 | 3,011,150 |
| Non-residential railway | 0 | 0 | 0 |
| Non-res. co-generating M&E | 0 | 0 | 0 |
| Machinery and equipment | 2,381,460 | 2,270,730 | 2,249,410 |
| Total | \$197,216,147 | \$184,060,973 | \$179,231,747 |
| Equalized municipal tax rates* | 0 | 0 | 0.0109 |
| • * The formula is to divide prior year's Municipal i | Property Taxes by current | year's Total Equalized Ass | sessment |
| Assessment Statistics | | | |
| Total assessment services cost | \$0 | \$0 | \$0 |
| Number of Asst. Complaints Heard by Assessment Review Board | 0 | 0 | 0 |

| Gover | rnment | | Created on 6/27/2025 12:47:15PM | | |
|---|--|---|---|--|---------------------------------------|
| Town c | of Bowd | en | | | Municipal Code: 00 |
| Location I | Descriptio | ı | View Location Map (url to the pdf location map | o) | |
| Twp | Rge | Mer | | Longitude | Latitude |
| 34 | 1 | W5 | | 114°2' | 51°55' |
| ncorpora | tion Histor | у | | | |
| ncorpora | tion Histor | у | nt Search (url to search results page of Annexa | tion PDF's) | |
| Incorpora Municipal | tion Histor | 'y Docume | nt <u>Search</u> (url to search results page of Annexa | fective Date: | |
| Incorpora <u>Municipal</u> <u>Status</u> : | tion Histor Boundary Tow : Orde | y Docume n er in Cou | nt Search (url to search results page of Annexa Eff Incil 798/81 | , | September 01, 1981 August 26, 1981 |
| Incorpora <u>Municipal</u> <u>Status</u> : <u>Authority</u> <u>Gazette</u> : | tion Histor Boundary Tow : Orde | y Docume n er in Cou 15, 1981 | nt <u>Search</u> (url to search results page of Annexa Incil 798/81 <u>Au</u> I, p. 3967 | fective Date: | |
| Incorpora <u>Municipal</u> <u>Status</u> : <u>Authority</u> <u>Gazette</u> : | tion Histor Boundary Tow : Orde | y Docume n er in Cou 15, 1981 | nt Search (url to search results page of Annexa Eff Incil 798/81 | fective Date: | |
| Incorpora <u>Municipal</u> <u>Status</u> : <u>Authority</u> <u>Gazette</u> : <u>Comment</u> | tion Histor Boundary Tow : Orde | y Docume n er in Cou 15, 1981 ned as th | nt Search (url to search results page of Annexa Incil 798/81 <u>Au</u> I, p. 3967 The Town of Bowden. | fective Date: | August 26, 1981 |
| Incorpora | tion Histor Boundary Tow : Orde Oct ts: Forr Villa | y Docume n er in Cou 15, 1981 ned as th ge | nt Search (url to search results page of Annexa Incil 798/81 <u>Au</u> I, p. 3967 ne Town of Bowden. <u>Eff</u> | fective Date: hthority Date: | |
| Incorpora <u>Municipal</u> <u>Status</u> : <u>Authority</u> <u>Gazette</u> : <u>Comment</u> <u>Status</u> : | tion Histor Boundary Tow : Orde Oct ts: Forr Villa : Orde | y Docume n er in Cou 15, 1981 ned as th ge | nt Search (url to search results page of Annexa Incil 798/81 <u>Au</u> I, p. 3967 ne Town of Bowden. <u>Eff</u> Incil 303/04 <u>Au</u> | fective Date: hthority Date: fective Date: | August 26, 1981 June 17, 1904 |

The Municipal Profiles are a compilation of statistical, financial, and other information about municipalities in the Province of Alberta. The information is based on reports submitted and data made available to Alberta Municipal Affairs as of today. The Ministry is not responsible for the accuracy of the information. Users are encouraged to verify the accuracy of the information contained in the Municipal Profiles before relving on it



Contacts Profile

Created on 6/27/2025 12:49:06PM

Town of Bowden

Web Site: www.bowden.ca Email: info@bowden.ca

Hours of Operation: 8:00am-4:00pm Mon-Fri

Mavor Robb Stuart Email: mayor@bowden.ca

Councillors

Randy Brown Sandy Gamble **Deb Coombes** Wayne Milaney Marie Flowers Paul Webb

Chief Administrative Officer

Arno Glover Email: cao@bowden.ca

MLA & Constituency

Honourable Devin Dreeshen, Innisfail-Sylvan Lake

The Municipal Profiles are a compilation of statistical, financial, and other information about municipalities in the Province of Alberta . The information is based on reports submitted and data made available to Alberta Municipal Affairs as of today. The Ministry is not responsible for the accuracy of the information. Users are encouraged to verify the accuracy of the information contained in the Municipal Profiles before relvina on it 1

Municipal Code: 0040

PO Box 338 Bowden, AB T0M 0K0 Phone: 403-224-3395 Fax: 403-224-2244



Statistics Profile Created on 6/27/2025 12:50:48PM

Town of Bowden

Municipal Code:0040

Membership in regional services commissions

Central Alberta Regional Waste Management Commission

Mountain View Regional Water Services Commission

South Red Deer Regional Wastewater Commission

| | <u>2021</u> | <u>2020</u> | <u>2019</u> | <u>2018</u> | <u>2017</u> |
|--|-------------|-------------|-------------|-------------|-------------|
| Population | | | 1,240 | 1,240 | 1,240 |
| Total Full-Time Municipal Positions | 10 | 10 | 10 | 10 | 10 |
| Total Area of Municipality (Hectares) | 397.0 | 397.0 | 397.0 | 304.0 | 304.0 |
| Number of Hamlets (Specialized Municipalities & Municipal Districts Only) | | | | | |
| Length of all Open Roads Maintained (Kilometers) | 19.30 | 19.30 | 19.30 | 19.30 | 19.30 |
| Water Mains Length (Kilometers) | 11.00 | 11.00 | 11.00 | 11.00 | 11.00 |
| Wastewater Mains Length (Kilometers) | 10.00 | 10.00 | 10.00 | 10.00 | 10.00 |
| Storm Drainage Mains Length (Kilometers) | 1.21 | 1.21 | 1.21 | 1.21 | 1.21 |
| Number of Residences (Summer Villages Only) | | | | | |
| Number of Dwelling Units | 605 | 605 | 605 | 605 | 605 |

berta Government

Municipal Code: 0040

Created on 6/27/2025 12:52:41PM

Town of Bowden

| Accesto | <u>2021</u> | <u>2020</u> | <u>2019</u> |
|---|---------------------|--------------|--------------|
| Assets | \$2,637,934 | ¢2 662 170 | \$2,345,020 |
| Cash and Temporary Investments Taxes & Grants in Place of Taxes Receivable | φ 2,0 37,934 | \$2,662,179 | \$2,345,020 |
| Current | 62,046 | 73,651 | 81,935 |
| Arrears | 218,186 | 202,435 | 199,597 |
| Allowance | (223,123) | (108,103) | (81,860) |
| Receivable From Other Governments | (223,123) | (100,100) | (01,000) |
| Loans Receivable | 0 | 0 | 0 |
| Trade and Other Receivables | 151,845 | 220,514 | 117,235 |
| Debt Charges Recoverable | 0 | 0 | 0 |
| Inventories Held for Resale | Ŭ | U U | Ŭ |
| Land | 0 | 0 | 0 |
| Other | 0 | 0 | 0 |
| Long Term Investments | 0 | 0 | 0 |
| Other Current Assets | 0 | 0 | 0 |
| Other Long Term Assets | 0 | 0 | 0 |
| Total Financial Assets | \$2,846,888 | \$3,050,676 | \$2,661,927 |
| Liabilities — | | , , , , | . , , |
| Temporary Loans Payable | \$0 | \$0 | \$0 |
| Payable to Other Governments | 0 | 0 | 0 |
| Accounts Payable & Accrued Liabilities | 235,554 | 119,809 | 178,951 |
| Deposit Liabilities | 0 | 0 | 41,368 |
| Deferred Revenue | 341,923 | 463,237 | 171,874 |
| Long Term Debt | 462,758 | 507,496 | 550,388 |
| Other Current Liabilities | 97,337 | 80,939 | 0 |
| Other Long Term Liabilities | 0 | 0 | 0 |
| Total Liabilities | \$1,137,572 | \$1,171,481 | \$942,581 |
| Net Financial Assets (Net Debt) | \$1,709,316 | \$1,879,195 | \$1,719,346 |
| Non-Financial Assets | | | |
| Tangible Capital Assets | \$8,669,914 | \$8,697,745 | \$8,951,528 |
| Inventory for Consumption | 0 | 0 | 0 |
| Prepaid Expenses | 2,009 | 1,644 | 6,984 |
| Total Non-Financial Assets | \$8,671,923 | \$8,699,389 | \$8,958,512 |
| Accumulated Surplus | \$10,381,239 | \$10,578,584 | \$10,677,858 |



Created on 6/27/2025 12:52:41PM

| Town of Bowden | | Mu | nicipal Code: 0040 |
|-----------------------------------|-------------|-------------|--------------------|
| Accumulated Sumplue | <u>2021</u> | <u>2020</u> | <u>2019</u> |
| Accumulated Surplus | | | |
| Unrestricted Surplus | 1,006,639 | 1,102,489 | 887,679 |
| Restricted Surplus | 1,167,444 | 1,285,846 | 1,389,039 |
| Equity in Tangible Capital Assets | 8,207,156 | 8,190,249 | 8,401,140 |

| | <u>2021</u> | <u>2020</u> | <u>2019</u> |
|------------------------|-------------|-------------|-------------|
| Debt Limit Information | | | |
| Debt limit | 3,579,653 | 3,793,091 | 3,648,296 |
| Actual debt | 462,758 | 507,496 | 550,388 |
| Debt servicing limit | 596,609 | 632,182 | 683,121 |
| Actual servicing | 65,789 | 65,790 | 65,790 |
| | | | |
| Education Taxes | 291,143 | 286,323 | 270,652 |

lberta Government

Property Tax Rates Profile

Created on 6/27/2025 12:53:39PM

Municipal Code:

Property Tax Rates (expressed in mills)

1berta Government

Assessment Profile

Created on 6/27/2025 12:54:43PM

| Town of Bowden | | | Municipal Code: 0040 |
|---|---------------------------|----------------------------|----------------------|
| | <u>2024</u> | <u>2023</u> | <u>2022</u> |
| Equalized Assessment | | | |
| Residential | \$106,047,783 | \$100,217,239 | \$94,090,269 |
| Farmland | 76,210 | 76,810 | 76,810 |
| Non-residential | 12,772,840 | 11,651,800 | 11,010,102 |
| Non-residential linear | 2,750,790 | 2,580,170 | 2,446,160 |
| Non-residential railway | 0 | 0 | 0 |
| Non-res. co-generating M&E | 0 | 0 | 0 |
| Machinery and equipment | 2,205,160 | 2,100,290 | 2,047,340 |
| Total = | \$123,852,783 | \$116,626,309 | \$109,670,681 |
| Equalized municipal tax rates* | 0 | 0 | 0.0091 |
| * The formula is to divide prior year's Municipal | Property Taxes by current | year's Total Equalized Ass | essment |
| Assessment Statistics | | | |
| Total assessment services cost | \$0 | \$0 | \$0 |
| Number of Asst. Complaints Heard by Assessment Review Board | 0 | 0 | 0 |

| Govern | ment | | Created on 6/27/2025 12:47:15PM | |
|---|--|--|--|------------------------------------|
| Town of | Brude | rheim | l | Municipal Code: 00 |
| _ocation De | escription | l | View Location Map (url to the pdf location map) | |
| Fwp 55 | Rge 20 | Mer W4 | Longitude 112°56' | |
| | | | punty | |
| ncorporatio | on History oundary D | y Docume | nt <u>Search</u> (url to search results page of Annexation PDF's) | 0 |
| Incorporation Municipal B <u>Status</u> : | on History oundary I Towr | y Docume | nt <u>Search</u> (url to search results page of Annexation PDF's) <u>Effective Date</u> : | |
| <u>Status</u> : <u>Authority</u> : | on History oundary E Towr Orde | y Docume n er in Cou | nt Search (url to search results page of Annexation PDF's) <u>Effective Date</u> : uncil 910/80 <u>Authority Date</u> | |
| Incorporation Municipal B Status: Authority: Gazette: | on History oundary E Town Orde Oct 1 | y Docume n er in Cou 15, 1980 | nt <u>Search</u> (url to search results page of Annexation PDF's) <u>Effective Date</u> : | |
| Incorporation Municipal B <u>Status</u> : | on History oundary E Town Orde Oct 1 | y Docume r in Cou 15, 1980 ned as th | nt <u>Search</u> (url to search results page of Annexation PDF's) <u>Effective Date</u> : uncil 910/80 Authority Date), p. 3561 | |
| Incorporation Municipal B Status: Authority: Gazette: Comments | on History oundary E Town Orde Oct 1 : Form Villag | y Docume er in Cou 15, 1980 ned as ti | nt Search (url to search results page of Annexation PDF's) Effective Date: uncil 910/80 Authority Date: b, p. 3561 ne Town of Bruderheim. | September 17, 1980 May 29, 1908 |



Contacts Profile

Created on 6/27/2025 12:49:07PM

Town of Bruderheim

Web Site: <u>www.bruderheim.ca</u> Email: info@bruderheim.ca

Hours of Operation:

8:00am-4:00pm Mon-Fri

Mayor

Karl Hauch Email: karl.hauch@bruderheim.ca

Councillors

George Campbell Dayna Jacobs Ashley Carter Vacant Len Falardeau Arlie Young

Chief Administrative Officer

Phyllis Forsyth Email: phyllis.forsyth@bruderheim.ca

MLA & Constituency

Honourable Jackie Armstrong-Homeniuk, Fort Saskatchewan-Vegreville

The Municipal Profiles are a compilation of statistical, financial, and other information about municipalities in the Province of Alberta. The information is based on reports submitted and data made available to Alberta Municipal Affairs as of today. The Ministry is not responsible for the accuracy of the information. Users are encouraged to verify the accuracy of the information contained in the Municipal Profiles before relying on it

Municipal Code: 0044

PO Box 280 Bruderheim, AB T0B 0S0 **Phone:** 780-796-3731 **Fax:** 780-796-3037



Statistics Profile

Created on 6/27/2025 12:50:49PM

Town of Bruderheim

Municipal Code:0044

Membership in regional services commissions

John S.Batiuk Regional Water Commission

St. Michael Regional Solid Waste Commission

| | <u>2021</u> | <u>2020</u> | <u>2019</u> | <u>2018</u> | <u>2017</u> |
|--|-------------|-------------|-------------|-------------|-------------|
| Population | | | 1,395 | 1,395 | 1,308 |
| Total Full-Time Municipal Positions | 10 | 10 | 12 | 12 | 12 |
| Total Area of Municipality (Hectares) | 928.0 | 928.0 | 928.0 | 756.9 | 756.9 |
| Number of Hamlets (Specialized Municipalities & Municipal Districts Only) | | | | | |
| Length of all Open Roads Maintained (Kilometers) | 22.00 | 22.00 | 22.00 | 22.00 | 22.00 |
| Water Mains Length (Kilometers) | 11.00 | 11.00 | 11.00 | 11.00 | 11.00 |
| Wastewater Mains Length (Kilometers) | 14.00 | 14.00 | 14.00 | 14.00 | 14.00 |
| Storm Drainage Mains Length (Kilometers) | 3.00 | 3.00 | 3.00 | 3.00 | 3.00 |
| Number of Residences (Summer Villages Only) | | | | | |
| Number of Dwelling Units | 618 | 618 | 618 | 618 | 618 |



Created on 6/27/2025 12:52:41PM

Town of Bruderheim

| Assets | <u>2021</u> | <u>2020</u> | <u>2019</u> |
|---|--------------|-------------------------|--------------|
| Cash and Temporary Investments | \$1,307,659 | \$1,435,118 | \$1,255,667 |
| Taxes & Grants in Place of Taxes Receivable | ψ1,307,039 | φ1, 1 00,110 | ψ1,200,007 |
| Current | 178,447 | 235,896 | 204,412 |
| Arrears | 317,119 | 249,785 | 160,562 |
| Allowance | (124,566) | (27,016) | (23,884) |
| Receivable From Other Governments | 1,228,972 | 565,286 | 180,030 |
| Loans Receivable | 0 | 0 | 0 |
| Trade and Other Receivables | 127,638 | 136,810 | 145,764 |
| Debt Charges Recoverable | 0 | 0 | 0 |
| Inventories Held for Resale | - | - | - |
| Land | 3,255 | 3,255 | 3,255 |
| Other | 0 | 0 | 0 |
| Long Term Investments | 0 | 0 | 10 |
| Other Current Assets | 0 | 0 | 0 |
| Other Long Term Assets | 0 | 0 | 0 |
| Total Financial Assets | \$3,038,524 | \$2,599,134 | \$1,925,816 |
| Liabilities | · · | | <u>·</u> |
| Temporary Loans Payable | \$0 | \$0 | \$223,513 |
| Payable to Other Governments | 0 | 0 | 0 |
| Accounts Payable & Accrued Liabilities | 235,210 | 309,021 | 0 |
| Deposit Liabilities | 42,838 | 42,038 | 43,247 |
| Deferred Revenue | 1,588,957 | 1,209,154 | 781,323 |
| Long Term Debt | 1,331,590 | 1,389,337 | 1,445,246 |
| Other Current Liabilities | 0 | 0 | 0 |
| Other Long Term Liabilities | 0 | 0 | 0 |
| Total Liabilities | \$3,198,595 | \$2,949,550 | \$2,493,329 |
| Net Financial Assets (Net Debt) | \$(160,071) | \$(350,416) | \$(567,513) |
| Non-Financial Assets | | | |
| Tangible Capital Assets | \$11,988,082 | \$12,136,188 | \$12,109,143 |
| Inventory for Consumption | 2,292 | 2,404 | 1,590 |
| Prepaid Expenses | 16,880 | 45,179 | 5,918 |
| Total Non-Financial Assets | \$12,007,254 | \$12,183,771 | \$12,116,651 |
| Accumulated Surplus | \$11,847,183 | \$11,833,355 | \$11,549,138 |

The Municipal Profiles are a compilation of statistical, financial, and other information about municipalities in the Province of Alberta. The information is based on reports submitted and data made available to Alberta Municipal Affairs as of today. The Ministry is not responsible for the accuracy of the information. Users are encouraged to verify the accuracy of the information contained in the Municipal Profiles before relying on it

Municipal Code: 0044



Created on 6/27/2025 12:52:41PM

| Town of Bruderheim | | Μι | inicipal Code: 0044 |
|-----------------------------------|-------------|-------------|---------------------|
| Accumulated Surplus | <u>2021</u> | <u>2020</u> | <u>2019</u> |
| Unrestricted Surplus | 63,053 | 153,797 | (72,288) |
| Restricted Surplus | 1,127,638 | 932,708 | 957,530 |
| Equity in Tangible Capital Assets | 10,656,492 | 10,746,850 | 10,663,896 |

| | <u>2021</u> | <u>2020</u> | <u>2019</u> |
|------------------------|-------------|-------------|-------------|
| Debt Limit Information | | | |
| Debt limit | 4,343,429 | 4,147,230 | 4,332,912 |
| Actual debt | 1,331,590 | 1,389,337 | 1,445,246 |
| Debt servicing limit | 723,905 | 691,205 | 722,152 |
| Actual servicing | 102,870 | 102,870 | 102,870 |
| | | | |
| Education Taxes | 400,001 | 407,778 | 421,955 |

lberta Government

Property Tax Rates Profile

Created on 6/27/2025 12:53:39PM

Municipal Code:

Property Tax Rates (expressed in mills)

Assessment Profile

1berta

Government

Created on 6/27/2025 12:54:44PM

| Town of Bruderheim | | | Municipal Code: 0044 |
|---|---------------------------|----------------------------|----------------------|
| | <u>2024</u> | <u>2023</u> | <u>2022</u> |
| Equalized Assessment | | | |
| Residential | \$141,640,093 | \$137,533,375 | \$124,037,664 |
| Farmland | 392,800 | 396,500 | 396,500 |
| Non-residential | 14,537,300 | 14,432,470 | 12,844,830 |
| Non-residential linear | 4,277,790 | 4,077,440 | 4,167,970 |
| Non-residential railway | 0 | 0 | 0 |
| Non-res. co-generating M&E | 0 | 0 | 0 |
| Machinery and equipment | 443,280 | 429,320 | 394,790 |
| Total = | \$161,291,263 | \$156,869,105 | \$141,841,754 |
| Equalized municipal tax rates* | 0 | 0 | 0.0099 |
| * The formula is to divide prior year's Municipal | Property Taxes by current | year's Total Equalized Ass | sessment |
| Assessment Statistics | | | |
| Total assessment services cost | \$0 | \$0 | \$0 |
| Number of Asst. Complaints Heard by Assessment Review Board | 0 | 0 | 0 |

| Gover | entropy rnment | | Location and History Profile Created on 6/27/2025 12:47:16PM | |
|---|--|---|--|--|
| Town c | of Calm | ar | | Municipal Code: 00 |
| Location [| Descriptio | n | View Location Map (url to the pdf location map) | |
| Twp | Rge | Mer | Longitude | Latitude |
| 49 | 27 | W4 | 113°49' | 53°16' |
| ncorpora | tion Histor | ry | | |
| Incorpora Municipal | tion Histo Boundary | r y Documer | nt <u>Search</u> (url to search results page of Annexation PDF's) | January 10, 1054 |
| Incorpora <u>Municipal</u> <u>Status</u> : | tion Histor Boundary Tow | ry Documer n | nt <u>Search</u> (url to search results page of Annexation PDF's) | January 19, 1954 January 25, 1954 |
| Incorpora <u>Municipal</u> <u>Status</u> : <u>Authority</u> | tion Histor Boundary Tow : Ord | r y <u>Documer</u> n er in Cou | nt Search (url to search results page of Annexation PDF's) <u>Effective Date</u> : ncil 133/54 <u>Authority Date</u> : | • |
| Incorpora <u>Municipal</u> <u>Status</u> : <u>Authority</u> <u>Gazette</u> : | tion Histor Boundary Tow : Ord Feb | ry <u>Documer</u> n er in Coul . 15, 1954 | nt Search (url to search results page of Annexation PDF's) <u>Effective Date</u> : ncil 133/54 <u>Authority Date</u> : | • |
| Incorpora | tion Histor Boundary Tow : Ord Feb | ry Documer n er in Cour . 15, 1954 med as th | nt Search (url to search results page of Annexation PDF's) Effective Date: Authority Date: 4, p. 192 | January 19, 1954 January 25, 1954 January 01, 1949 |
| Incorpora <u>Municipal</u> <u>Status</u> : <u>Authority</u> <u>Gazette</u> : <u>Comment</u> | tion Histor Boundary Tow : Ord Feb ts: Forn Villa : Min | ry Documer n er in Cour . 15, 1954 med as th nge isterial Or | nt Search (url to search results page of Annexation PDF's) Effective Date: Authority Date: Authority Date: The Town of Calmar. Effective Date: Authority Date: Authority Date: Authority Date: Authority Date: | January 25, 1954 |
| Incorpora <u>Municipal</u> <u>Status</u> : <u>Authority</u> <u>Gazette</u> : <u>Comment</u> <u>Status</u> : | tion Histor Boundary Tow : Ord Feb ts: For Villa : Min Jan | ry Documer n er in Cour . 15, 1954 med as th nge isterial Or 31, 1949 | nt Search (url to search results page of Annexation PDF's) Effective Date: Authority Date: Authority Date: The Town of Calmar. Effective Date: Authority Date: Authority Date: Authority Date: Authority Date: | January 25, 1954 January 01, 1949 |



Contacts Profile

Created on 6/27/2025 12:49:07PM

Town of Calmar

Web Site: www.calmar.ca

Email: info@calmar.ca

Hours of Operation: 9:00am-4:30pm Mon-Fri

Mayor

Sean Carnahan Email: scarnahan@calmar.ca

Councillors

Carey Benson Jaime McKeag Reber Don Faulkner

Krista Gardner

Chief Administrative Officer

Sylvain Losier Email: slosier@calmar.ca

MLA & Constituency

Andrew Boitchenko, Drayton Valley-Devon

The Municipal Profiles are a compilation of statistical, financial, and other information about municipalities in the Province of Alberta. The information is based on reports submitted and data made available to Alberta Municipal Affairs as of today. The Ministry is not responsible for the accuracy of the information. Users are encouraged to verify the accuracy of the information contained in the Municipal Profiles before relying on it

Municipal Code: 0047

PO Box 750 Calmar, AB T0C 0V0 Phone: 780-985-3604 Fax: 780-985-3039



Statistics Profile Created on 6/27/2025 12:50:49PM

Town of Calmar

Municipal Code:0047

Membership in regional services commissions

Capital Region Southwest Water Services Commission

Leduc and District Regional Waste Management Commission

| | <u>2021</u> | <u>2020</u> | <u>2019</u> | <u>2018</u> | <u>2017</u> |
|--|-------------|-------------|-------------|-------------|-------------|
| Population | | | 2,228 | 2,228 | 2,228 |
| Total Full-Time Municipal Positions | 19 | 19 | 18 | 18 | 18 |
| Total Area of Municipality (Hectares) | 462.0 | 462.0 | 462.0 | 420.9 | 420.9 |
| Number of Hamlets (Specialized Municipalities & Municipal Districts Only) | | | | | |
| Length of all Open Roads Maintained (Kilometers) | 14.87 | 14.37 | 14.37 | 14.37 | 14.37 |
| Water Mains Length (Kilometers) | 16.89 | 16.89 | 16.89 | 16.89 | 16.89 |
| Wastewater Mains Length (Kilometers) | 15.61 | 15.68 | 15.68 | 15.68 | 15.68 |
| Storm Drainage Mains Length (Kilometers) | 8.66 | 5.73 | 5.73 | 5.73 | 5.73 |
| Number of Residences (Summer Villages Only) | | | | | |
| Number of Dwelling Units | 919 | 919 | 913 | 902 | 888 |

lberta Government

Created on 6/27/2025 12:52:41PM

Town of Calmar

Municipal Code: 0047

| Assets | <u>2021</u> | <u>2020</u> | <u>2019</u> |
|---|---------------|---------------|--------------|
| Cash and Temporary Investments | \$683,806 | \$2,018,196 | \$4,884,910 |
| Taxes & Grants in Place of Taxes Receivable | 4000,000 | ψ2,010,100 | ψ+,00+,010 |
| Current | 367,561 | 321,485 | 342,665 |
| Arrears | 305,860 | 289,371 | 260,095 |
| Allowance | 0 | 0 | (120,000) |
| Receivable From Other Governments | 942,730 | 325,945 | 418,544 |
| Loans Receivable | 0 | 0 | 0 |
| Trade and Other Receivables | 398,188 | 267,894 | 268,438 |
| Debt Charges Recoverable | 0 | 0 | 0 |
| Inventories Held for Resale | | | |
| Land | 0 | 0 | 0 |
| Other | 0 | 0 | 0 |
| Long Term Investments | 0 | 236,439 | 233,318 |
| Other Current Assets | 0 | 0 | 0 |
| Other Long Term Assets | 0 | 167,914 | 10 |
| Total Financial Assets | \$2,698,145 | \$3,627,244 | \$6,287,980 |
| Liabilities | | | <u> </u> |
| Temporary Loans Payable | \$0 | \$0 | \$0 |
| Payable to Other Governments | 68,691 | 116,361 | 49,336 |
| Accounts Payable & Accrued Liabilities | 632,712 | 284,362 | 348,564 |
| Deposit Liabilities | 570,900 | 571,682 | 703,764 |
| Deferred Revenue | 0 | 540,153 | 562,921 |
| Long Term Debt | 4,126,979 | 4,443,985 | 4,812,653 |
| Other Current Liabilities | 214,476 | 0 | 0 |
| Other Long Term Liabilities | 0 | 167,914 | 0 |
| Total Liabilities | \$5,613,758 | \$6,124,457 | \$6,477,238 |
| Net Financial Assets (Net Debt) | \$(2,915,613) | \$(2,497,213) | \$(189,258) |
| Non-Financial Assets | | | |
| Tangible Capital Assets | \$27,731,892 | \$26,675,338 | \$23,412,820 |
| Inventory for Consumption | 200,000 | 200,000 | 0 |
| Prepaid Expenses | 105,459 | 17,542 | 47,811 |
| Total Non-Financial Assets | \$28,037,351 | \$26,892,880 | \$23,460,631 |
| Accumulated Surplus | \$25,121,738 | \$24,395,667 | \$23,271,373 |



Created on 6/27/2025 12:52:41PM

| Town of Calmar | | Μι | inicipal Code: 0047 |
|-----------------------------------|-------------|-------------|---------------------|
| Accumulated Surplus | <u>2021</u> | <u>2020</u> | <u>2019</u> |
| Unrestricted Surplus | 523,707 | 204,706 | 2,219,004 |
| Restricted Surplus | 1,207,594 | 1,959,608 | 2,452,202 |
| Equity in Tangible Capital Assets | 23,390,437 | 22,231,353 | 18,600,167 |

| | <u>2021</u> | <u>2020</u> | <u>2019</u> |
|------------------------|-------------|-------------|-------------|
| Debt Limit Information | | | |
| Debt limit | 8,843,357 | 8,584,889 | 8,325,072 |
| Actual debt | 4,126,979 | 4,443,985 | 4,812,653 |
| Debt servicing limit | 1,473,893 | 1,430,815 | 1,387,512 |
| Actual servicing | 429,761 | 447,199 | 510,091 |
| | | | |
| Education Taxes | 742,503 | 741,275 | 724,935 |

lberta Government

Property Tax Rates Profile

Created on 6/27/2025 12:53:39PM

Municipal Code:

Property Tax Rates (expressed in mills)

1berta Government

Assessment Profile

Created on 6/27/2025 12:54:44PM

| Town of Calmar | | | Municipal Code: 0047 |
|---|-----------------------------|----------------------------|----------------------|
| | <u>2024</u> | <u>2023</u> | <u>2022</u> |
| Equalized Assessment | | | |
| Residential | \$241,441,710 | \$220,268,916 | \$223,224,513 |
| Farmland | 146,000 | 145,000 | 155,000 |
| Non-residential | 46,791,929 | 44,118,262 | 43,032,510 |
| Non-residential linear | 3,151,820 | 2,881,680 | 2,835,890 |
| Non-residential railway | 0 | 0 | 0 |
| Non-res. co-generating M&E | 0 | 0 | 0 |
| Machinery and equipment | 49,000 | 52,000 | 55,000 |
| Total = | \$291,580,459 | \$267,465,858 | \$269,302,913 |
| Equalized municipal tax rates* | 0 | 0 | 0.0107 |
| * The formula is to divide prior year's Municipal | Property Taxes by current y | year's Total Equalized Ass | essment |
| Assessment Statistics | | | |
| Total assessment services cost | \$0 | \$0 | \$0 |
| Number of Asst. Complaints Heard by Assessment Review Board | 0 | 0 | 0 |

| Gover | rnment | Created on 6 | 6/27/2025 12:47:16PM | | |
|---|--|--|--|--------------------------------------|----------------------------------|
| Town c | of Cann | ore | | | Municipal Code: 0 |
| Location [| Descriptio | n <u>View Location</u> | <u>Map</u> (url to the pdf location map) | | |
| Twp | Rge | Mer | Lo | ongitude | Latitude |
| 24 | 10 | W5 | | 115°21' | 51°5' |
| Incorporat | tion Histo | - | | PDF's) | |
| Incorporat Municipal | tion Histo Boundary | y Document Search (url | to search results page of Annexation | | June 01, 1966 |
| Incorporat Municipal <u>Status</u> : | tion Histor Boundary Tow | y <u>Document Search</u> (url n | to search results page of Annexation | ive Date: | June 01, 1966 May 16, 1966 |
| Incorporat <u>Municipal</u> <u>Status</u> : <u>Authority</u> : | tion Histor Boundary Tow : Ord | y Document Search (url | to search results page of Annexation | | June 01, 1966 May 16, 1966 |
| Incorporat Municipal Status: Authority: Gazette: | tion Histor Boundary Tow : Ord May | Y Document Search (url n er in Council 831/66 | to search results page of Annexation <u>Effecti</u> <u>Autho</u> | ive Date: | |
| Incorporat <u>Municipal</u> <u>Status</u> : <u>Authority</u> : <u>Gazette</u> : <u>Comment</u> | tion Histor Boundary Tow : Ord May | Ty Document Search (url n er in Council 831/66 r 31, 1966, p. 1013 ned as the Town of Car | to search results page of Annexation <u>Effecti</u> <u>Autho</u> nmore. | ive Date: | |
| Incorporat | tion Histor Boundary Tow : Ord May <u>(s</u> : Forn Villa | Ty Document Search (url n er in Council 831/66 r 31, 1966, p. 1013 ned as the Town of Car | to search results page of Annexation <u>Effecti</u> <u>Autho</u> nmore. <u>Effecti</u> | ive Date: rity Date: | May 16, 1966 |
| Incorporat Municipal Status: Authority: Gazette: Comment Status: | tion Histor Boundary Tow : Ord May t <u>s</u> : Forr Villa : Min Jan | y <u>Document Search</u> (url n er in Council 831/66 731, 1966, p. 1013 ned as the Town of Car ge | to search results page of Annexation <u>Effecti</u> <u>Autho</u> nmore. <u>Effecti</u> <u>Autho</u> | ive Date: rity Date: ive Date: | May 16, 1966 January 01, 1968 |



Contacts Profile

Created on 6/27/2025 12:49:07PM

Town of Canmore

Municipal Code: 0050

Fax: 403-678-1524

Canmore, AB T1W 3K1 Phone: 403-678-1500

902 - 7 Avenue

Web Site: <u>www.canmore.ca</u> Email: communications@canmore.ca

Hours of Operation:

8:30am-4:30pm Mon-Fri

Mayor

Sean Krausert Email: sean.krausert@canmore.ca

Councillors

Tanya Foubert Jeff Mah Wade Graham Karen Marra Jeff Hilstad Joanna McCallum

Chief Administrative Officer

Sally Caudill **Email:** sally.caudill@canmore.ca

MLA & Constituency

Sarah Elmeligi, Banff-Kananaskis



Statistics Profile Created on 6/27/2025 12:50:49PM

Town of Canmore

Municipal Code:0050

Membership in regional services commissions

Bow Valley Regional Transit Services Commission Bow Valley Waste Management Commission

| | <u>2021</u> | <u>2020</u> | <u>2019</u> | <u>2018</u> | <u>2017</u> |
|--|-------------|-------------|-------------|-------------|-------------|
| Population | | | 13,992 | 13,992 | 13,992 |
| Total Full-Time Municipal Positions | 186 | 185 | 183 | 172 | 157 |
| Total Area of Municipality (Hectares) | 6,714.0 | 6,714.0 | 6,714.0 | 6,736.0 | 6,736.0 |
| Number of Hamlets (Specialized Municipalities & Municipal Districts Only) | | | | | |
| Length of all Open Roads Maintained (Kilometers) | 81.59 | 84.47 | 84.47 | 84.48 | 84.23 |
| Water Mains Length (Kilometers) | 112.54 | 111.85 | 111.85 | 111.54 | 104.96 |
| Wastewater Mains Length (Kilometers) | 109.66 | 109.09 | 109.09 | 108.81 | 104.73 |
| Storm Drainage Mains Length (Kilometers) | 34.60 | 35.02 | 35.02 | 34.96 | 32.68 |
| Number of Residences (Summer Villages Only) | | | | | |
| Number of Dwelling Units | 9,173 | 8,248 | 8,248 | 8,248 | 8,248 |



Created on 6/27/2025 12:52:41PM

Town of Canmore

Municipal Code: 0050

| Assets | <u>2021</u> | <u>2020</u> | <u>2019</u> |
|---|---------------|---------------------|--|
| | \$47,961,452 | \$55,412,424 | \$40,169,943 |
| Cash and Temporary Investments Taxes & Grants in Place of Taxes Receivable | φ47,901,45Z | φ 55,412,424 | φ 4 0,109,943 |
| | 519,197 | 811,540 | 512,429 |
| Current Arrears | 177,928 | 113,012 | |
| Allowance | 0 | 113,012 | 155,173 0 |
| Receivable From Other Governments | 63,134 | 62,201 | 441,708 |
| Loans Receivable | 03,134 | 02,201 | 0 |
| Trade and Other Receivables | 5,971,822 | 7,891,565 | 5,658,183 |
| | 0 | 0 | 0,000,100 |
| Debt Charges Recoverable Inventories Held for Resale | 0 | 0 | 0 |
| Land | 2,841,131 | 573,603 | 387,081 |
| Other | 2,041,101 | 0 | 0 |
| Long Term Investments | 38,666,964 | 36,983,078 | 50,993,155 |
| Other Current Assets | 0 | 0 | 00,333,133 |
| Other Long Term Assets | 0 | 0 | 0 |
| Total Financial Assets | \$96,201,628 | \$101,847,423 | \$98,317,672 |
| Liabilities | | φτοτ,ο+7,+20 | <i>\\\\\\\\\\\\\\\\\\\\\\\\\\\\\\\\\\\\\</i> |
| Temporary Loans Payable | \$0 | \$0 | \$0 |
| Payable to Other Governments | 0 | 0 | 0 |
| Accounts Payable & Accrued Liabilities | 6,020,875 | 10,124,164 | 5,578,986 |
| Deposit Liabilities | 2,184,293 | 2,793,313 | 0 |
| Deferred Revenue | 19,031,448 | 28,931,819 | 38,263,703 |
| Long Term Debt | 47,730,011 | 46,181,022 | 37,750,057 |
| Other Current Liabilities | 0 | 0 | 0 |
| Other Long Term Liabilities | 0 | 0 | 0 |
| Total Liabilities | \$74,966,627 | \$88,030,318 | \$81,592,746 |
| Net Financial Assets (Net Debt) | \$21,235,001 | \$13,817,105 | \$16,724,926 |
| Non-Financial Assets | | | |
| Tangible Capital Assets | \$381,928,910 | \$365,439,616 | \$327,469,655 |
| Inventory for Consumption | 3,588,420 | 4,245,949 | 4,133,816 |
| Prepaid Expenses | 356,965 | 416,857 | 416,900 |
| Total Non-Financial Assets | \$385,874,295 | \$370,102,422 | \$332,020,371 |
| Accumulated Surplus | \$407,109,296 | \$383,919,527 | \$348,745,297 |



Created on 6/27/2025 12:52:41PM

| Town of Canmore | | Ν | lunicipal Code: 0050 |
|-----------------------------------|-------------|-------------|----------------------|
| Accumulated Surplus | <u>2021</u> | <u>2020</u> | <u>2019</u> |
| Unrestricted Surplus | 12,457,872 | 10,672,114 | 10,813,033 |
| Restricted Surplus | 58,429,634 | 53,988,819 | 48,212,666 |
| Equity in Tangible Capital Assets | 336,221,790 | 319,258,594 | 289,719,598 |

| | <u>2021</u> | <u>2020</u> | <u>2019</u> |
|------------------------|-------------|-------------|-------------|
| Debt Limit Information | | | |
| Debt limit | 84,427,658 | 85,084,029 | 81,758,096 |
| Actual debt | 39,929,639 | 40,700,706 | 32,135,819 |
| Debt servicing limit | 14,071,276 | 14,180,672 | 13,626,349 |
| Actual servicing | 4,352,926 | 4,506,070 | 3,868,095 |
| | | | |
| Education Taxes | 22,337,854 | 20,520,663 | 18,672,059 |

lberta Government

Property Tax Rates Profile

Created on 6/27/2025 12:53:39PM

Municipal Code:

Property Tax Rates (expressed in mills)

Assessment Profile

1berta

Government

Created on 6/27/2025 12:54:44PM

| Town of Canmore | | | Municipal Code: 0050 | | | | |
|---|------------------|-----------------|----------------------|--|--|--|--|
| | <u>2024</u> | <u>2023</u> | <u>2022</u> | | | | |
| Equalized Assessment | | | | | | | |
| Residential | \$9,341,142,401 | \$7,601,912,031 | \$7,161,164,478 | | | | |
| Farmland | 0 | 0 | 0 | | | | |
| Non-residential | 1,669,721,796 | 1,364,608,285 | 1,230,386,666 | | | | |
| Non-residential linear | 54,395,280 | 51,237,660 | 49,801,440 | | | | |
| Non-residential railway | 0 | 0 | 0 | | | | |
| Non-res. co-generating M&E | 0 | 0 | 0 | | | | |
| Machinery and equipment | 411,370 | 391,230 | 389,240 | | | | |
| Total | \$11,065,670,847 | \$9,018,149,206 | \$8,441,741,824 | | | | |
| Equalized municipal tax rates* | 0 | 0 | 0.0031 | | | | |
| * The formula is to divide prior year's Municipal Property Taxes by current year's Total Equalized Assessment | | | | | | | |
| Assessment Statistics | | | | | | | |
| Total assessment services cost | \$0 | \$0 | \$0 | | | | |
| Number of Asst. Complaints Heard by Assessment Review Board | 0 | 0 | 0 | | | | |

| Gove | erta I | | _ocation and History Profile Created on 6/27/2025 12:47:16PM | | | |
|---|--|---|---|----------------|----------------------|--------------|
| Town | of Cards | ston | | | Municipal C | ode: 00 |
| Location | Descriptio | n | View Location Map (url to the pdf location map) | | | |
| Twp | Rge | Mer | Longit | ude | Latitude | |
| 3 | 25 | W4 | 113 | 3°18' | 49°12' | |
| ncorpora | ghbour: Ca | ry | | ='0) | | |
| Incorpora Municipal | ation Histo | ry Documen | t <u>Search</u> (url to search results page of Annexation PDF | | luly 02 | 1001 |
| Incorpora <u>Municipal</u> <u>Status</u> : | ation Histo Boundary Tow | ry <u>Documen</u> 'n | t <u>Search</u> (url to search results page of Annexation PDF <u>Effective D</u> |)ate: | July 02, June 22. | |
| Incorpora <u>Municipal</u> <u>Status</u> : <u>Authority</u> | ation Histo I Boundary Tow <u>/</u> : Ord | ry <u>Documen</u> 'n inance #4 | t Search (url to search results page of Annexation PDF <u>Effective D</u> 3, June 12, 1901 <u>Authority D</u> |)ate: | July 02, June 22, | |
| Incorpora <u>Municipal</u> <u>Status</u> : <u>Authority</u> <u>Gazette</u> : | ation Histo I Boundary Tow <u>/</u> : Ord Jun | ry Documen m inance #4 29, 1901, | t Search (url to search results page of Annexation PDF <u>Effective D</u> 3, June 12, 1901 <u>Authority D</u> |)ate: | • | |
| Incorpora <u>Municipal</u> <u>Status</u> : | ation Histo I Boundary Tow <u>/</u> : Ord Jun | ry Documen m inance #4 29, 1901, orporated a | t <u>Search</u> (url to search results page of Annexation PDF <u>Effective D</u> 3, June 12, 1901 p. 3 | Date: Date: | • | 1901 |
| Incorpora <u>Municipal</u> <u>Status</u> : <u>Authority</u> <u>Gazette</u> : <u>Commen</u> | ation Histo I Boundary Tow <u>(</u> : Ord Jun <u>(ts</u> : Inco Villa | ry Documen m inance #4 29, 1901, orporated a | t <u>Search</u> (url to search results page of Annexation PDF <u>Effective D</u> 3, June 12, 1901 <u>Authority D</u> p. 3 as the Town of Cardston. <u>Effective D</u> | Date: Date: | June 22, | 1901 1898 |
| Incorpora Municipal Status: Authority Gazette: Commen Status: | ation Histo <u>I Boundary</u> Tow <u>7</u> : Ord Jun <u>ts</u> : Inco Villa <u>2</u> : Ord Feb | ry Documen inance #4 29, 1901, orporated a age er in Cour 15 1899, | t Search (url to search results page of Annexation PDF <u>Effective D</u> 3, June 12, 1901 <u>Authority D</u> p. 3 as the Town of Cardston. <u>Effective D</u> Authority D Authority D | Date: Date: | June 22, | 1901 |

The Municipal Profiles are a compilation of statistical, financial, and other information about municipalities in the Province of Alberta. The information is based on reports submitted and data made available to Alberta Municipal Affairs as of today. The Ministry is not responsible for the accuracy of the information. Users are encouraged to verify the accuracy of the information contained in the Municipal Profiles before relving on it



Contacts Profile

Created on 6/27/2025 12:49:08PM

Town of Cardston

Web Site: <u>www.cardston.ca</u> Email: info@cardston.ca

Hours of Operation: 9:00am-4:30pm Mon-Fri

Mayor Maggie Kronen

Email: mayor@cardston.ca

Councillors

Paula Brown John M Grainger Allan Burton Marsha Jensen Tim Court Jared Kenly

Chief Administrative Officer

Jeff Shaw Email: jeff@cardston.ca

MLA & Constituency

Honourable Joseph Schow, Cardston-Siksika

The Municipal Profiles are a compilation of statistical, financial, and other information about municipalities in the Province of Alberta. The information is based on reports submitted and data made available to Alberta Municipal Affairs as of today. The Ministry is not responsible for the accuracy of the information. Users are encouraged to verify the accuracy of the information contained in the Municipal Profiles before relying on it

Municipal Code: 0052

PO Box 280 Cardston, AB T0K 0K0 Phone: 403-653-3366 Fax: 403-653-2499



Statistics Profile Created on 6/27/2025 12:50:49PM

Town of Cardston

Municipal Code:0052

Membership in regional services commissions

Chief Mountain Regional Solid Waste Services Commission

Oldman River Regional Services Commission

| | <u>2021</u> | <u>2020</u> | <u>2019</u> | <u>2018</u> | <u>2017</u> |
|--|-------------|-------------|-------------|-------------|-------------|
| Population | | | 3,909 | 3,909 | 3,585 |
| Total Full-Time Municipal Positions | 26 | 26 | 25 | 26 | 25 |
| Total Area of Municipality (Hectares) | 836.0 | 836.0 | 836.0 | 844.5 | 844.5 |
| Number of Hamlets (Specialized Municipalities & Municipal Districts Only) | | | | | |
| Length of all Open Roads Maintained (Kilometers) | 51.96 | 51.96 | 51.96 | 50.39 | 50.39 |
| Water Mains Length (Kilometers) | 73.06 | 73.06 | 73.06 | 72.08 | 72.08 |
| Wastewater Mains Length (Kilometers) | 50.01 | 50.01 | 50.01 | 48.95 | 48.95 |
| Storm Drainage Mains Length (Kilometers) | 25.22 | 25.22 | 25.22 | 25.22 | 25.22 |
| Number of Residences (Summer Villages Only) | | | | | |
| Number of Dwelling Units | 1,290 | 1,295 | 1,282 | 1,279 | 1,277 |

hosta

Created on 6/27/2025 12:52:41PM

Town of Cardston

2021 2020 <u>2019</u> Assets \$1,851,889 \$2,121,165 \$1,768,761 Cash and Temporary Investments Taxes & Grants in Place of Taxes Receivable 72,293 Current 81,250 81,581 Arrears 35,690 43,356 25,664 0 0 Allowance 445,081 1,447,589 269,244 **Receivable From Other Governments** Loans Receivable 0 0 620,500 1,059,462 Trade and Other Receivables 859,351 **Debt Charges Recoverable** 0 0 Inventories Held for Resale Land 409,407 409,407 459,489 Other 0 0 5,657,398 3,051,777 2,912,518 Long Term Investments 0 0 Other Current Assets 0 0 Other Long Term Assets **Total Financial Assets** \$7,766,087 \$9,340,066 \$6,576,719 Liabilities \$0 \$0 **Temporary Loans Payable** Payable to Other Governments 0 0 637,516 636,640 470,324 Accounts Payable & Accrued Liabilities **Deposit Liabilities** 0 0 **Deferred Revenue** 971,184 1,150,574 882,751 Long Term Debt 2,605,200 2,928,859 494,965 Other Current Liabilities 0 0 0 Other Long Term Liabilities 0 **Total Liabilities** \$4,213,900 \$4,716,073 \$1,848,040 \$5,126,166 \$3,050,014 \$4,728,679 Net Financial Assets (Net Debt) **Non-Financial Assets Tangible Capital Assets** \$51,730,858 \$52,140,448 \$48,302,068 Inventory for Consumption 596,786 604,091 586,504

Prepaid Expenses 2,803 38,938 0 **Total Non-Financial Assets** \$52,330,447 \$52,783,477 \$48,888,572 Accumulated Surplus \$57,456,613 \$55,833,491 \$53,617,251

The Municipal Profiles are a compilation of statistical, financial, and other information about municipalities in the Province of Alberta . The information is based on reports submitted and data made available to Alberta Municipal Affairs as of today. The Ministry is not responsible for the accuracy of the information. Users are encouraged to verify the accuracy of the information contained in the Municipal Profiles before relvina on it

Municipal Code: 0052

0

0

0

0

0

0

\$0

0

0

0

0



Created on 6/27/2025 12:52:41PM

| Town of Cardston | | М | unicipal Code: 0052 |
|-----------------------------------|-------------|-------------|---------------------|
| | <u>2021</u> | <u>2020</u> | <u>2019</u> |
| Accumulated Surplus | | | |
| Unrestricted Surplus | 985,723 | 967,741 | 1,162,900 |
| Restricted Surplus | 7,345,232 | 5,654,161 | 4,647,248 |
| Equity in Tangible Capital Assets | 49,125,658 | 49,211,589 | 47,807,103 |

| | <u>2021</u> | <u>2020</u> | <u>2019</u> |
|------------------------|-------------|-------------|-------------|
| Debt Limit Information | | | |
| Debt limit | 17,048,003 | 19,098,129 | 14,724,978 |
| Actual debt | 2,605,200 | 2,928,859 | 494,965 |
| Debt servicing limit | 2,841,334 | 3,183,022 | 2,454,163 |
| Actual servicing | 244,662 | 418,594 | 187,648 |
| | | | |
| Education Taxes | 925,779 | 909,625 | 896,832 |

lberta Government

Property Tax Rates Profile

Created on 6/27/2025 12:53:39PM

Municipal Code:

Property Tax Rates (expressed in mills)

1berta Government

Assessment Profile

Created on 6/27/2025 12:54:45PM

| Town of Cardston | | | Municipal Code: 0052 |
|---|-----------------------------|----------------------------|----------------------|
| | <u>2024</u> | <u>2023</u> | <u>2022</u> |
| Equalized Assessment | | | |
| Residential | \$351,028,901 | \$313,698,422 | \$296,751,515 |
| Farmland | 69,000 | 69,000 | 73,000 |
| Non-residential | 42,005,302 | 41,554,644 | 39,376,054 |
| Non-residential linear | 5,996,930 | 4,601,520 | 4,504,090 |
| Non-residential railway | 0 | 0 | 0 |
| Non-res. co-generating M&E | 0 | 0 | 0 |
| Machinery and equipment | 370,490 | 235,470 | 230,330 |
| Total = | \$399,470,623 | \$360,159,056 | \$340,934,989 |
| Equalized municipal tax rates* | 0 | 0 | 0.0080 |
| * The formula is to divide prior year's Municipal | Property Taxes by current y | year's Total Equalized Ass | sessment |
| Assessment Statistics | | | |
| Total assessment services cost | \$0 | \$0 | \$0 |
| Number of Asst. Complaints Heard by Assessment Review Board | 0 | 0 | 0 |

| Albe Govern | | | nd History Profile 27/2025 12:47:16PM | |
|---|---|---|--|---|
| Town o | f Carst | airs | | Municipal Code: 00 |
| Location D | escriptio | N View Location I | Map (url to the pdf location map) | |
| Twp | Rge | Mer | Longitude | Latitude |
| 30 | 1 | W5 | 114°6' | 51°34' |
| ncorporati | on Histo | - | | |
| Incorporati Municipal E | on Histo Boundary | y Document Search (url to | search results page of Annexation PDF's) | |
| Incorporati Municipal E <u>Status</u> : | on Histor Boundary Tow | y <u>Document Search</u> (<i>url to</i> | Effective Date: | • |
| Incorporati <u>Municipal E</u> <u>Status</u> : <u>Authority</u> : | on Histor Boundary Tow Ord | y <u>Document Search</u> (url to n er in Council 1564/66 | | • |
| Incorporati Municipal E <u>Status</u> : <u>Authority</u> : <u>Gazette</u> : | on Histor Boundary Tow Ord Aug | y <u>Document Search</u> (url to n er in Council 1564/66 31, 1966, p. 1586 | <u>Effective Date</u> : <u>Authority Date</u> : | • |
| Incorporati Municipal E <u>Status</u> : <u>Authority</u> : <u>Gazette</u> : | on Histor Boundary Tow Ord Aug | y <u>Document Search</u> (url to n er in Council 1564/66 | <u>Effective Date</u> : <u>Authority Date</u> : | • |
| Incorporati <u>Municipal E</u> <u>Status</u> : <u>Authority</u> : | on Histor Boundary Tow Ord Aug | y <u>Document Search</u> (url to n er in Council 1564/66 31, 1966, p. 1586 ned as the Town of Carst | <u>Effective Date</u> : <u>Authority Date</u> : | August 23, 1966 |
| Incorporati <u>Municipal E</u> <u>Status</u> : <u>Authority</u> : <u>Gazette</u> : <u>Comments</u> | on Histor Boundary Tow Ord Aug g: Forr Villa | y <u>Document Search</u> (url to n er in Council 1564/66 31, 1966, p. 1586 ned as the Town of Carst | <u>Effective Date</u> : <u>Authority Date</u> : tairs. | September 01, 1966 August 23, 1966 May 15, 1903 May 15, 1903 |
| Incorporati Municipal E <u>Status</u> : <u>Authority</u> : <u>Gazette</u> : <u>Comments</u> <u>Status</u> : | on Histor Boundary Tow Ord Aug :: Forr Villa Ord | y <u>Document Search</u> (url to n er in Council 1564/66 31, 1966, p. 1586 ned as the Town of Carst ge | <u>Effective Date</u> : <u>Authority Date</u> : airs. <u>Effective Date</u> : | August 23, 1966 May 15, 1903 |

The Municipal Profiles are a compilation of statistical, financial, and other information about municipalities in the Province of Alberta. The information is based on reports submitted and data made available to Alberta Municipal Affairs as of today. The Ministry is not responsible for the accuracy of the information. Users are encouraged to verify the accuracy of the information contained in the Municipal Profiles before relving on it



Contacts Profile

Created on 6/27/2025 12:49:08PM

Town of Carstairs

Web Site: <u>www.carstairs.ca</u> Email: rickb@carstairs.ca

Hours of Operation:

8:00am-4:00pm Mon-Fri

Mayor

Lance Colby Email: lancec@carstairs.ca

Councillors

Dean Allan Martin Ratz Sheldon Ball Jerry Roberts Angela Fricke Shannon Wilcox

Chief Administrative Officer

Rick Blair Email: rickb@carstairs.ca

MLA & Constituency

Honourable Nathan Cooper, Olds-Didsbury-Three Hills

The Municipal Profiles are a compilation of statistical, financial, and other information about municipalities in the Province of Alberta. The information is based on reports submitted and data made available to Alberta Municipal Affairs as of today. The Ministry is not responsible for the accuracy of the information. Users are encouraged to verify the accuracy of the information contained in the Municipal Profiles before relying on it

Municipal Code: 0056

PO Box 370 Carstairs, AB T0M 0N0 **Phone:** 403-337-3341 **Fax:** 403-337-3343



Statistics Profile Created on 6/27/2025 12:50:50PM

Town of Carstairs

Municipal Code:0056

Membership in regional services commissions

Mountain View Regional Waste Management Commission Mountain View Regional Water Services Commission

| | <u>2021</u> | <u>2020</u> | <u>2019</u> | <u>2018</u> | <u>2017</u> |
|--|-------------|-------------|-------------|-------------|-------------|
| Population | | | 4,077 | 4,077 | 4,077 |
| Total Full-Time Municipal Positions | 48 | 42 | 37 | 30 | 30 |
| Total Area of Municipality (Hectares) | 1,116.0 | 1,116.0 | 1,116.0 | 1,100.0 | 1,100.0 |
| Number of Hamlets (Specialized Municipalities & Municipal Districts Only) | | | | | |
| Length of all Open Roads Maintained (Kilometers) | 36.06 | 36.06 | 36.06 | 31.63 | 31.63 |
| Water Mains Length (Kilometers) | 31.54 | 31.54 | 30.51 | 29.53 | 29.53 |
| Wastewater Mains Length (Kilometers) | 35.90 | 35.90 | 35.09 | 32.78 | 32.78 |
| Storm Drainage Mains Length (Kilometers) | 13.12 | 13.12 | 13.12 | 12.69 | 12.69 |
| Number of Residences (Summer Villages Only) | | | | | |
| Number of Dwelling Units | 2,060 | 1,953 | 1,952 | 1,858 | 1,902 |

nonta 1

Created on 6/27/2025 12:52:42PM

Town of Carstairs

2021 2020 <u>2019</u> Assets \$6,017,572 \$4,618,208 \$2,926,374 Cash and Temporary Investments Taxes & Grants in Place of Taxes Receivable Current 158,929 270,669 244,505 Arrears 52,223 106,288 103,492 0 0 0 Allowance 216,991 35.896 464,294 **Receivable From Other Governments** Loans Receivable 0 0 0 407,575 Trade and Other Receivables 438,552 393,920 **Debt Charges Recoverable** 0 0 0 Inventories Held for Resale Land 506,520 422,595 422,595 Other 0 0 0 0 0 0 Long Term Investments 0 0 0 Other Current Assets 0 0 0 Other Long Term Assets **Total Financial Assets** \$7,359,810 \$5,892,208 \$4,555,180 Liabilities \$0 \$0 \$0 **Temporary Loans Payable** Payable to Other Governments 0 0 0 319,275 325,604 Accounts Payable & Accrued Liabilities 1,411,613 **Deposit Liabilities** 19,800 16,900 16,100 **Deferred Revenue** 186,449 723,390 100,786 Long Term Debt 3,955,326 3,498,931 4,988,740 Other Current Liabilities 277,736 254,168 203,073 Other Long Term Liabilities 111,946 124,353 0 **Total Liabilities** \$5,949,657 \$4,924,610 \$5,758,656 \$1,410,153 \$967,598 \$(1,203,476) Net Financial Assets (Net Debt) **Non-Financial Assets** \$56,384,138 \$53,617,500 \$54,385,081 **Tangible Capital Assets** Inventory for Consumption 15,965 0 0 9.965 Prepaid Expenses 0 5.871 **Total Non-Financial Assets** \$56,400,103 \$53,627,465 \$54,390,952 **Accumulated Surplus** \$57,810,256 \$54,595,063 \$53,187,476

The Municipal Profiles are a compilation of statistical, financial, and other information about municipalities in the Province of Alberta. The information is based on reports submitted and data made available to Alberta Municipal Affairs as of today. The Ministry is not responsible for the accuracy of the information. Users are encouraged to verify the accuracy of the information contained in the Municipal Profiles before relving on it

Municipal Code: 0056



Created on 6/27/2025 12:52:42PM

| Town of Carstairs | | Μι | unicipal Code: 0056 |
|-----------------------------------|-------------|-------------|---------------------|
| | <u>2021</u> | <u>2020</u> | <u>2019</u> |
| Accumulated Surplus | | | |
| Unrestricted Surplus | 1,090,607 | 561,215 | 479,965 |
| Restricted Surplus | 4,389,570 | 3,915,279 | 3,311,170 |
| Equity in Tangible Capital Assets | 52,330,079 | 50,118,569 | 49,396,341 |

| | <u>2021</u> | <u>2020</u> | <u>2019</u> |
|------------------------|-------------|-------------|-------------|
| Debt Limit Information | | | |
| Debt limit | 16,055,811 | 15,703,235 | 12,651,588 |
| Actual debt | 3,955,326 | 3,498,931 | 4,988,740 |
| Debt servicing limit | 2,675,969 | 2,617,206 | 2,108,598 |
| Actual servicing | 1,045,800 | 1,190,706 | 1,079,722 |
| | | | |
| Education Taxes | 1,702,140 | 1,698,409 | 1,650,644 |

lberta Government

Property Tax Rates Profile

Created on 6/27/2025 12:53:40PM

Municipal Code:

Property Tax Rates (expressed in mills)

1berta Government

Assessment Profile

Created on 6/27/2025 12:54:45PM

| Town of Carstairs | | | Municipal Code: 0056 |
|---|---------------------------|----------------------------|----------------------|
| | <u>2024</u> | <u>2023</u> | <u>2022</u> |
| Equalized Assessment | | | |
| Residential | \$746,053,380 | \$610,788,136 | \$570,910,082 |
| Farmland | 345,000 | 333,390 | 333,920 |
| Non-residential | 56,776,318 | 55,643,359 | 53,779,258 |
| Non-residential linear | 11,184,270 | 10,536,740 | 10,320,000 |
| Non-residential railway | 0 | 0 | 0 |
| Non-res. co-generating M&E | 0 | 0 | 0 |
| Machinery and equipment | 105,070 | 98,620 | 124,990 |
| Total = | \$814,464,038 | \$677,400,245 | \$635,468,250 |
| Equalized municipal tax rates* | 0 | 0 | 0.0069 |
| * The formula is to divide prior year's Municipal | Property Taxes by current | year's Total Equalized Ass | sessment |
| Assessment Statistics | | | |
| Total assessment services cost | \$0 | \$0 | \$0 |
| Number of Asst. Complaints Heard by Assessment Review Board | 0 | 0 | 0 |

| Gove | entroperation of the second se | | Location and History Profil Created on 6/27/2025 12:47:17PM | | |
|---|--|---|--|---|----------------------------------|
| Town o | of Casto | r | | | Municipal Code: (|
| Location I | Descriptior | ı | View Location Map (url to the pdf loca | tion map) | |
| Twp | Rge | Mer | | Longitude | Latitude |
| 37 | 14 | W4 | | 111°53' | 52°13' |
| ncorpora | ation Histor | y | Paintearth No. 18 | | |
| Incorpora Municipal | ation Histor | y Docume | Paintearth No. 18 <u>nt Search</u> (url to search results page of | | |
| Incorpora <u>Municipal</u> <u>Status</u> : | ation Histor Boundary I Town | y Docume | <u>nt Search</u> (url to search results page of | Effective Date: | June 27, 191 |
| Incorpora <u>Municipal</u> <u>Status</u> : Authority | tion Histor Boundary I Town | y Docume n er in Cou | <u>nt Search</u> (url to search results page of uncil 359/10 | | June 27, 191 July 07, 191 |
| Incorpora <u>Municipal</u> <u>Status</u> : <u>Authority</u> <u>Gazette</u> : | tion Histor Boundary I Town <u>r</u> : Orde Jul 3 | y Docume n er in Cou 30, 1910 | <u>nt Search</u> (url to search results page of uncil 359/10 , p. 369 | Effective Date: | |
| Incorpora <u>Municipal</u> <u>Status</u> : <u>Authority</u> <u>Gazette</u> : | tion Histor Boundary I Town <u>r</u> : Orde Jul 3 | y Docume n er in Cou 30, 1910 | <u>nt Search</u> (url to search results page of uncil 359/10 | Effective Date: | |
| Incorpora <u>Municipal</u> <u>Status</u> : | tion Histor Boundary I Town <u>r</u> : Orde Jul 3 | y Docume n er in Cou 30, 1910 sted as th | <u>nt Search</u> (url to search results page of uncil 359/10 , p. 369 | Effective Date: | |
| Incorpora <u>Municipal</u> <u>Status</u> : <u>Authority</u> <u>Gazette</u> : <u>Commen</u> | tion Histor Boundary I Town 2: Orde Jul 3 ts: Erec Villa | y Docume n er in Cou s0, 1910 sted as ti | <u>nt Search</u> (url to search results page of uncil 359/10 , p. 369 | Effective Date: Authority Date: | July 07, 191 |
| Incorpora <u>Municipal</u> <u>Status</u> : <u>Authority</u> <u>Gazette</u> : <u>Comment</u> <u>Status</u> : | tion Histor Boundary I Town <u>y</u> : Orde Jul 3 <u>ts</u> : Erec Villa <u>y</u> : Orde | y Docume er in Cou 30, 1910 eted as th ge er in Cou | <u>nt Search</u> <i>(url to search results page of</i> uncil 359/10 , p. 369 he Town of Castor. | Effective Date: Authority Date: Effective Date: | July 07, 191 November 26, 190 |



Contacts Profile

Created on 6/27/2025 12:49:08PM

Town of Castor

Municipal Code: 0058

Castor, AB T0C 0X0 Phone: 403-882-3215

Fax: 403-882-2700

PO Box 479

Web Site: <u>www.castor.ca</u> Email: donna@townofcastor.ca

Hours of Operation:

8:30am-4:30pm Mon-Fri

Mayor

Richard Elhard **Email:** mayorelhard@gmail.com

Councillors

Trudy Kilner Donald Sisson Kevin McDougall Brenda Wismer Robert Peach Cecil Yates

Chief Administrative Officer

Donna Rowland Email: donna@townofcastor.ca

MLA & Constituency

Honourable Nate Horner, Drumheller-Stettler



Statistics Profile Created on 6/27/2025 12:50:50PM

Town of Castor

Municipal Code:0058

Membership in regional services commissions

Shirley McClellan Regional Water Services Commission

| | <u>2021</u> | <u>2020</u> | <u>2019</u> | <u>2018</u> | <u>2017</u> |
|--|-------------|-------------|-------------|-------------|-------------|
| Population | | | 929 | 929 | 929 |
| Total Full-Time Municipal Positions | 10 | 10 | 10 | 10 | 10 |
| Total Area of Municipality (Hectares) | 270.0 | 270.0 | 270.0 | 272.8 | 272.8 |
| Number of Hamlets (Specialized Municipalities & Municipal Districts Only) | | | | | |
| Length of all Open Roads Maintained (Kilometers) | 14.32 | 14.32 | 14.32 | 14.32 | 14.32 |
| Water Mains Length (Kilometers) | 10.00 | 10.00 | 10.00 | 10.00 | 10.00 |
| Wastewater Mains Length (Kilometers) | 16.10 | 16.10 | 16.10 | 16.10 | 16.10 |
| Storm Drainage Mains Length (Kilometers) | | | | | |
| Number of Residences (Summer Villages Only) | | | | | |
| Number of Dwelling Units | 458 | 458 | 458 | 458 | 458 |

lberta Government

Created on 6/27/2025 12:52:42PM

Town of Castor

Municipal Code: 0058

| <u>2021</u> | <u>2020</u> | <u>2019</u> |
|--------------|--|--|
| \$630.992 | \$597 617 | \$339,269 |
| \$000,992 | ψ397,017 | ψ009,209 |
| 90 505 | 117 824 | 101,204 |
| | | 151,015 |
| | | 0 |
| - | - | 6,757 |
| | | 0,101 |
| - | - | 432,461 |
| | | 0 |
| - | | · |
| 310,785 | 310,785 | 310,785 |
| 0 | 0 | 0 |
| 26,054 | 26,054 | 26,054 |
| 0 | 0 | 0 |
| 0 | 0 | 0 |
| \$2.017.913 | \$1.707.718 | \$1,367,545 |
| | | ,,,,,,,,,,,,,,,,,,,,,,,,,,,,,,,,,,,,,,, |
| \$0 | \$0 | \$0 |
| 0 | 0 | 0 |
| 330,489 | 406,016 | 191,387 |
| 0 | 0 | 0 |
| 144,961 | 88,525 | 237,973 |
| 1,185,389 | 1,384,399 | 1,578,884 |
| 0 | 0 | 0 |
| 71,159 | 81,397 | 66,717 |
| \$1,731,998 | \$1,960,337 | \$2,074,961 |
| \$285,915 | \$(252,619) | \$(707,416) |
| | | |
| \$11,854,268 | \$11,859,461 | \$11,714,900 |
| 0 | 0 | 0 |
| 8,796 | 7,787 | 11,748 |
| \$11,863,064 | \$11,867,248 | \$11,726,648 |
| \$12,148,979 | \$11,614,629 | \$11,019,232 |
| | \$630,992 90,505 104,814 0 10,317 0 844,446 0 310,785 0 26,054 0 26,054 0 26,054 0 0 \$2,017,913 \$0 0 \$2,017,913 \$0 0 \$2,017,913 \$0 0 \$1,185,389 0 71,159 \$1,731,998 \$11,854,268 0 8,796 \$11,863,064 | \$630,992 \$597,617 90,505 117,824 104,814 147,895 0 0 10,317 32,590 0 0 844,446 474,953 0 0 844,446 474,953 0 0 310,785 310,785 0 0 26,054 26,054 0 0 26,054 26,054 0 0 0 0 330,489 \$1,707,718 \$0 0 330,489 406,016 0 0 330,489 406,016 0 0 144,961 88,525 1,185,389 1,384,399 0 0 71,159 813,397 \$11,854,268 \$11,859,461 0 0 8,796 7,787 \$11,863,064 \$11,867,248 |



Created on 6/27/2025 12:52:42PM

| Town of Castor | | M | unicipal Code: 0058 |
|-----------------------------------|-------------|-------------|---------------------|
| | <u>2021</u> | <u>2020</u> | <u>2019</u> |
| Accumulated Surplus | | | |
| Unrestricted Surplus | 981,616 | 641,083 | 592,599 |
| Restricted Surplus | 498,484 | 498,484 | 290,617 |
| Equity in Tangible Capital Assets | 10,668,879 | 10,475,062 | 10,136,016 |

| | <u>2021</u> | <u>2020</u> | <u>2019</u> |
|------------------------|-------------|-------------|-------------|
| Debt Limit Information | | | |
| Debt limit | 5,869,181 | 5,395,413 | 5,239,488 |
| Actual debt | 1,185,389 | 1,384,399 | 1,578,884 |
| Debt servicing limit | 978,197 | 899,236 | 873,248 |
| Actual servicing | 205,464 | 256,557 | 260,968 |
| | | | |
| Education Taxes | 214,546 | 213,086 | 210,596 |

lberta Government

Property Tax Rates Profile

Created on 6/27/2025 12:53:40PM

Municipal Code:

Property Tax Rates (expressed in mills)

1berta Government

Assessment Profile

Created on 6/27/2025 12:54:45PM

| Town of Castor | | Ν | lunicipal Code: 0058 |
|---|-----------------------------|----------------------------|----------------------|
| | <u>2024</u> | <u>2023</u> | <u>2022</u> |
| Equalized Assessment | | | |
| Residential | \$63,399,443 | \$62,936,390 | \$63,217,117 |
| Farmland | 26,460 | 26,460 | 26,460 |
| Non-residential | 12,597,739 | 12,183,189 | 12,635,145 |
| Non-residential linear | 1,617,470 | 1,468,610 | 1,432,440 |
| Non-residential railway | 0 | 0 | 0 |
| Non-res. co-generating M&E | 0 | 0 | 0 |
| Machinery and equipment | 87,430 | 82,060 | 80,090 |
| Total | \$77,728,542 | \$76,696,709 | \$77,391,252 |
| Equalized municipal tax rates* | 0 | 0 | 0.0162 |
| * The formula is to divide prior year's Municipal I | Property Taxes by current y | ear's Total Equalized Asse | essment |
| Assessment Statistics | | | |
| Total assessment services cost | \$0 | \$0 | \$0 |
| Number of Asst. Complaints Heard by Assessment Review Board | 0 | 0 | 0 |

| Gove | | | Location and History Profile Created on 6/27/2025 12:47:17PM | | |
|---|--|--|---|--|--|
| Town | of Clare | sholm | | | Municipal Code: 00 |
| Location | Descriptio | n | View Location Map (url to the pdf location map) | | |
| Twp | Rge | Mer | Longit | tude | Latitude |
| 12 | 27 | W4 | 113 | 3°35' | 50°2' |
| ncorpora | ation Histor | ry | histrict of Willow Creek No. 26 | F's) | |
| Incorpora Municipa | ation Histor | r y Documen | nt <u>Search</u> (url to search results page of Annexation PDF | | August 31, 1905 |
| Incorpora <u>Municipa</u> <u>Status</u> : | ation Histor Il Boundary Tow | r y Documen n | n <u>t Search</u> (url to search results page of Annexation PDF Effective D | Date: | August 31, 1905 August 19, 1905 |
| Incorpora <u>Municipa</u> <u>Status</u> : Authority | ation Histor Il Boundary Tow y : Prod | r y Documen n clamation | n <u>t Search</u> (url to search results page of Annexation PDF <u>Effective D</u> Order in Council 398/05 <u>Authority I</u> | Date: | • |
| Incorpora <u>Municipa</u> <u>Status</u> : <u>Authority</u> <u>Gazette</u> : | ation Histor I Boundary Tow Y: Prod Oct nts: Ered | ry Documen n clamation 31, 1905, cted as the | n <u>t Search</u> (url to search results page of Annexation PDF <u>Effective D</u> Order in Council 398/05 <u>Authority I</u> | <u>Date</u> : <u>Date</u> : n as a tow | August 19, 1905 |
| Incorpora Municipa | ation Histor I Boundary Tow Y: Prod Oct nts: Ered | r y Documen n clamation 31, 1905, cted as the official ac | nt Search (url to search results page of Annexation PDF Effective D Order in Council 398/05 , p. 4 e Town of Claresholm. The incorporation of Claresholm | <u>Date</u> : Date: n as a tow | August 19, 1905 |
| Incorpora <u>Municipa</u> <u>Status</u> : <u>Authority</u> <u>Gazette</u> : <u>Commen</u> | ation Histor Il Boundary Tow Y: Prod Oct Dts: Ered last | ry Documen n clamation 31, 1905, cted as the official ac | at Search (url to search results page of Annexation PDF Effective D Order in Council 398/05 Authority I , p. 4 e Town of Claresholm. The incorporation of Claresholm. ct carried out by the Northwest Territorial Administration | <u>Date</u> : Date: n as a tow | August 19, 1905 m was the |
| Incorpora <u>Municipa</u> <u>Status</u> : <u>Authority</u> <u>Gazette</u> : <u>Commen</u> <u>Status</u> : | ation Histor Il Boundary Tow Y: Prod Oct Oct <u>tts</u> : Erec last Villa Y: Ord Jun | ry Documen n clamation 31, 1905, cted as the official ac official ac ge er in Cour 15, 1903, | at Search (url to search results page of Annexation PDF Effective D Order in Council 398/05 Authority I order of Claresholm. The incorporation of Claresholm at carried out by the Northwest Territorial Administration Effective D attribute Authority I attribute Authority I attribute Authority I attribute Authority I attribute Authority I | <u>Date</u> : Date: n as a tow | August 19, 1905 n was the May 30, 1903 |

The Municipal Profiles are a compilation of statistical, financial, and other information about municipalities in the Province of Alberta. The information is based on reports submitted and data made available to Alberta Municipal Affairs as of today. The Ministry is not responsible for the accuracy of the information. Users are encouraged to verify the accuracy of the information contained in the Municipal Profiles before relving on it



Contacts Profile

Created on 6/27/2025 12:49:09PM

Town of Claresholm

Web Site: www.claresholm.ca

Email: info@claresholm.ca

Hours of Operation:

8:30am-4:00pm Mon-Thur; 8:30am-12:00pm, 1:00pm-4:00pm Fri

Mayor

Brad Schlossberger Email: brad.schlossberger@claresholm.ca

Councillors

Kieth Carlson Kandice Meister

Mike Cutler Diana P. Ross **Rod Kettles** Craig Zimmer

Chief Administrative Officer

Abe Tinney Email: abe@claresholm.ca

MLA & Constituency

Chelsae Petrovic, Livingstone-Macleod

The Municipal Profiles are a compilation of statistical, financial, and other information about municipalities in the Province of Alberta . The information is based on reports submitted and data made available to Alberta Municipal Affairs as of today. The Ministry is not responsible for the accuracy of the information. Users are encouraged to verify the accuracy of the information contained in the Municipal Profiles before relvina on it 1

Municipal Code: 0065

PO Box 1000 Claresholm, AB T0L 0T0 Phone: 403-625-3381 Fax: 403-625-3869



Statistics Profile Created on 6/27/2025 12:50:50PM

Town of Claresholm

Municipal Code:0065

Membership in regional services commissions

Oldman River Regional Services Commission

Willow Creek Regional Waste Management Services Commission

| | <u>2021</u> | <u>2020</u> | <u>2019</u> | <u>2018</u> | <u>2017</u> |
|--|-------------|-------------|-------------|-------------|-------------|
| Population | | | 3,780 | 3,780 | 3,780 |
| Total Full-Time Municipal Positions | 28 | 28 | 28 | 28 | 27 |
| Total Area of Municipality (Hectares) | 1,026.0 | 1,024.0 | 1,024.0 | 1,023.4 | 1,023.4 |
| Number of Hamlets (Specialized Municipalities & Municipal Districts Only) | | | | | |
| Length of all Open Roads Maintained (Kilometers) | 51.38 | 51.03 | 50.03 | 42.08 | 42.08 |
| Water Mains Length (Kilometers) | 53.45 | 53.45 | 53.45 | 70.63 | 70.63 |
| Wastewater Mains Length (Kilometers) | 40.34 | 40.34 | 40.34 | 49.01 | 49.01 |
| Storm Drainage Mains Length (Kilometers) | 13.11 | 13.11 | 13.11 | 11.90 | 11.90 |
| Number of Residences (Summer Villages Only) | | | | | |
| Number of Dwelling Units | 1,795 | 1,795 | 1,780 | 1,779 | 1,778 |



Created on 6/27/2025 12:52:42PM

Town of Claresholm

Municipal Code: 0065

| Assets | <u>2021</u> | <u>2020</u> | <u>2019</u> |
|---|-------------------------|---------------|--------------|
| Cash and Temporary Investments | \$3,180,024 | \$5,492,547 | \$3,466,495 |
| Taxes & Grants in Place of Taxes Receivable | φ3, 100,02 4 | ψ0,+92,0+7 | ψ3,+00,+33 |
| Current | 182,635 | 165,480 | 121,022 |
| Arrears | 46,216 | 34,262 | 39,110 |
| Allowance | 40,210 | 0,202 | 00,110 |
| Receivable From Other Governments | 44,677 | 50,735 | 118,190 |
| Loans Receivable | 0 | 0 | 0 |
| Trade and Other Receivables | 592,416 | 622,978 | 465,560 |
| Debt Charges Recoverable | 0 | 0 | 0 |
| Inventories Held for Resale | - | - | - |
| Land | 12,442 | 12,845 | 122,820 |
| Other | 0 | 0 | 0 |
| Long Term Investments | 2,400,000 | 0 | 0 |
| Other Current Assets | 0 | 0 | 0 |
| Other Long Term Assets | 0 | 0 | 0 |
| Total Financial Assets | \$6,458,410 | \$6,378,847 | \$4,333,197 |
| Liabilities | | | . , , |
| Temporary Loans Payable | \$0 | \$0 | \$0 |
| Payable to Other Governments | 0 | 0 | 0 |
| Accounts Payable & Accrued Liabilities | 767,001 | 1,203,964 | 731,492 |
| Deposit Liabilities | 13,494 | 15,005 | 10,505 |
| Deferred Revenue | 1,176,787 | 1,497,417 | 681,161 |
| Long Term Debt | 5,706,118 | 6,135,555 | 3,817,778 |
| Other Current Liabilities | 0 | 0 | 0 |
| Other Long Term Liabilities | 0 | 0 | 0 |
| Total Liabilities | \$7,663,400 | \$8,851,941 | \$5,240,936 |
| Net Financial Assets (Net Debt) | \$(1,204,990) | \$(2,473,094) | \$(907,739) |
| Non-Financial Assets | | | |
| Tangible Capital Assets | \$33,120,826 | \$32,259,548 | \$29,594,404 |
| Inventory for Consumption | 118,225 | 122,304 | 130,533 |
| Prepaid Expenses | 98,152 | 170,956 | 39,335 |
| Total Non-Financial Assets | \$33,337,203 | \$32,552,808 | \$29,764,272 |
| Accumulated Surplus | \$32,132,213 | \$30,079,714 | \$28,856,533 |



Created on 6/27/2025 12:52:42PM

| Town of Claresholm | | Μι | unicipal Code: 0065 |
|-----------------------------------|-------------|-------------|---------------------|
| Accumulated Surplus | <u>2021</u> | <u>2020</u> | <u>2019</u> |
| Unrestricted Surplus | 1,554,855 | 1,554,855 | 1,554,854 |
| Restricted Surplus | 3,162,650 | 2,400,866 | 1,525,053 |
| Equity in Tangible Capital Assets | 27,414,708 | 26,123,993 | 25,776,626 |

| | <u>2021</u> | <u>2020</u> | <u>2019</u> |
|------------------------|-------------|-------------|-------------|
| Debt Limit Information | | | |
| Debt limit | 12,519,360 | 11,881,164 | 10,368,467 |
| Actual debt | 5,706,118 | 6,135,555 | 3,817,778 |
| Debt servicing limit | 2,086,560 | 1,980,194 | 1,728,078 |
| Actual servicing | 557,453 | 666,622 | 630,952 |
| | | | |
| Education Taxes | 1,241,618 | 1,179,413 | 1,148,477 |

lberta Government

Property Tax Rates Profile

Created on 6/27/2025 12:53:40PM

Municipal Code:

Property Tax Rates (expressed in mills)

Assessment Profile

1berta

Government

Created on 6/27/2025 12:54:46PM

| Town of Claresholm | | | Municipal Code: 0065 |
|---|-----------------------------|----------------------------|----------------------|
| | <u>2024</u> | <u>2023</u> | <u>2022</u> |
| Equalized Assessment | | | |
| Residential | \$417,570,246 | \$377,491,643 | \$355,791,745 |
| Farmland | 154,780 | 154,900 | 154,900 |
| Non-residential | 93,108,342 | 92,478,842 | 93,542,940 |
| Non-residential linear | 8,347,220 | 7,884,690 | 7,707,700 |
| Non-residential railway | 0 | 0 | 0 |
| Non-res. co-generating M&E | 0 | 0 | 0 |
| Machinery and equipment | 1,208,030 | 1,172,380 | 1,178,860 |
| Total = | \$520,388,618 | \$479,182,455 | \$458,376,145 |
| Equalized municipal tax rates* | 0 | 0 | 0.0077 |
| • * The formula is to divide prior year's Municipal | Property Taxes by current y | year's Total Equalized Ass | essment |
| Assessment Statistics | | | |
| Total assessment services cost | \$0 | \$0 | \$0 |
| Number of Asst. Complaints Heard by Assessment Review Board | 0 | 0 | 0 |

| Gove | erta rnment | | Location and History Pro Created on 6/27/2025 12:47:17 | | |
|---|---|--|---|---|---------------------------------------|
| Town o | of Coald | lale | | | Municipal Code: 00 |
| Location I | Descriptio | n | View Location Map (url to the pdf l | ocation map) | |
| Twp 9 | Rge 20 | Mer W4 | | Longitude 112°37' | Latitude 49°43' |
| | ghbour: Le | | County | | |
| Incorpora | tion Histor | ту Ту | County nt Search (url to search results page | e of Annexation PDF's) | |
| Incorpora | tion Histor | 'y Docume | | e of Annexation PDF's) <u>Effective Date</u> : | January 07, 1952 |
| Incorpora <u>Municipal</u> <u>Status</u> : | tion Histor Boundary Tow | 'y Docume n | | | January 07, 1952 January 07, 1952 |
| Incorpora <u>Municipal</u> <u>Status</u> : <u>Authority</u> <u>Gazette</u> : | tion Histor Boundary Tow : Prod | y Docume n clamation 15, 1952 | nt <u>Search</u> (<i>url to search results page</i> n Order in Council 08/52 2, p. 2 | Effective Date: | - |
| Incorpora <u>Municipal</u> <u>Status</u> : <u>Authority</u> <u>Gazette</u> : | tion Histor Boundary Tow : Prod | y Docume n clamation 15, 1952 | nt Search (url to search results page | Effective Date: | - |
| Incorpora <u>Municipal</u> <u>Status</u> : Authority | tion Histor Boundary Tow : Prod | y Docume n clamation 15, 1952 ned as th | nt <u>Search</u> (<i>url to search results page</i> n Order in Council 08/52 2, p. 2 | Effective Date: | - |
| Incorpora <u>Municipal</u> <u>Status</u> : <u>Authority</u> <u>Gazette</u> : <u>Commen</u> | tion Histor Boundary Tow r: Prod Jan ts: Forr Villa | y Docume n clamation 15, 1952 ned as th | nt <u>Search</u> (url to search results page n Order in Council 08/52 2, p. 2 he Town of Coaldale. | Effective Date: Authority Date: | January 07, 1952 |
| Incorpora <u>Municipal</u> <u>Status</u> : <u>Authority</u> <u>Gazette</u> : <u>Comment</u> <u>Status</u> : | tion Histor Boundary Tow r: Prod Jan ts: Forr ts: Forr Villa r: Mini Jan | Ty Docume n clamation 15, 1952 ned as th ge sterial O 15, 1920 | nt <u>Search</u> (url to search results page n Order in Council 08/52 2, p. 2 he Town of Coaldale. | Effective Date: Authority Date: Effective Date: | January 07, 1952 December 27, 1919 |

The Municipal Profiles are a compilation of statistical, financial, and other information about municipalities in the Province of Alberta. The information is based on reports submitted and data made available to Alberta Municipal Affairs as of today. The Ministry is not responsible for the accuracy of the information. Users are encouraged to verify the accuracy of the information contained in the Municipal Profiles before relving on it



Contacts Profile

Created on 6/27/2025 12:49:09PM

Town of Coaldale

Web Site: <u>www.coaldale.ca</u> Email: admin@coaldale.ca

Hours of Operation:

8:30am-4:30pm Mon-Fri

Mayor

Jack Van Rijn Email: jack.vanrijn@coaldale.ca

Councillors

Jacen Abrey Dale Pickering Jason Beekman Lisa Reis Bill Chapman Jordan Sailer

Chief Administrative Officer

Kalen Hastings Email: kalen.hastings@coaldale.ca

MLA & Constituency

Honourable Grant Hunter, Taber-Warner

The Municipal Profiles are a compilation of statistical, financial, and other information about municipalities in the Province of Alberta. The information is based on reports submitted and data made available to Alberta Municipal Affairs as of today. The Ministry is not responsible for the accuracy of the information. Users are encouraged to verify the accuracy of the information contained in the Municipal Profiles before relying on it

Municipal Code: 0069

P.O. Box 1236 Coaldale, AB T1M 1N1 **Phone:** 403-345-1306 **Fax:** 403-345-1311



Statistics Profile Created on 6/27/2025 12:50:50PM

Town of Coaldale

Municipal Code:0069

Membership in regional services commissions

Lethbridge Regional Water Services Commission

| | <u>2021</u> | <u>2020</u> | <u>2019</u> | <u>2018</u> | <u>2017</u> |
|--|-------------|-------------|-------------|-------------|-------------|
| Population | | | 8,691 | 8,215 | 8,215 |
| Total Full-Time Municipal Positions | 53 | 51 | 48 | 51 | 42 |
| Total Area of Municipality (Hectares) | 1,410.0 | 1,410.0 | 1,410.0 | 1,415.0 | 798.5 |
| Number of Hamlets (Specialized Municipalities & Municipal Districts Only) | | | | | |
| Length of all Open Roads Maintained (Kilometers) | 65.00 | 65.00 | 62.82 | 62.82 | 73.82 |
| Water Mains Length (Kilometers) | 66.00 | 66.00 | 65.01 | 65.01 | 64.04 |
| Wastewater Mains Length (Kilometers) | 71.00 | 71.00 | 68.00 | 59.30 | 70.10 |
| Storm Drainage Mains Length (Kilometers) | 28.00 | 28.00 | 26.53 | 26.53 | 24.26 |
| Number of Residences (Summer Villages Only) | | | | | |
| Number of Dwelling Units | 3,340 | 3,266 | 3,173 | 3,108 | 3,277 |

hosta

Created on 6/27/2025 12:52:42PM

Town of Coaldale

2021 2020 <u>2019</u> Assets \$9,769,431 \$31,240,145 \$26,464,018 Cash and Temporary Investments Taxes & Grants in Place of Taxes Receivable Current 479,415 479,494 405.094 Arrears 187,230 165,987 93,099 0 0 0 Allowance **Receivable From Other Governments** 1,129,592 231,949 219,487 Loans Receivable 0 0 0 Trade and Other Receivables 1,163,882 1,208,335 864,226 **Debt Charges Recoverable** 0 0 0 Inventories Held for Resale Land 6,196 39,672 3,810,109 Other 0 0 0 21,465,978 0 0 Long Term Investments 0 0 0 Other Current Assets 0 0 0 Other Long Term Assets **Total Financial Assets** \$34,201,724 \$31,856,033 \$33,365,582 Liabilities \$0 \$0 \$0 **Temporary Loans Payable** Payable to Other Governments 0 0 0 6,424,184 3,101,384 2,765,194 Accounts Payable & Accrued Liabilities **Deposit Liabilities** 463,182 109,612 130,029 **Deferred Revenue** 4,843,132 7,693,878 2,007,610 Long Term Debt 16,730,268 14,844,478 14,455,562 Other Current Liabilities 227,660 0 0 0 Other Long Term Liabilities 0 0 **Total Liabilities** \$26,802,636 \$25,360,436 \$21,633,101 \$7,399,088 \$8,005,146 \$10,222,932 Net Financial Assets (Net Debt) **Non-Financial Assets** \$121,954,013 \$110,061,295 \$104,489,165 **Tangible Capital Assets** 251,355 Inventory for Consumption 251,355 259,534 Prepaid Expenses 125,715 90.285 123,142 **Total Non-Financial Assets** \$125,627,172 \$113,750,753 \$105,066,841 Accumulated Surplus \$133,026,260 \$121,755,899 \$115,289,773

The Municipal Profiles are a compilation of statistical, financial, and other information about municipalities in the Province of Alberta. The information is based on reports submitted and data made available to Alberta Municipal Affairs as of today. The Ministry is not responsible for the accuracy of the information. Users are encouraged to verify the accuracy of the information contained in the Municipal Profiles before relving on it

Municipal Code: 0069



Created on 6/27/2025 12:52:42PM

| Town of Coaldale | | М | unicipal Code: 0069 |
|-----------------------------------|-------------|-------------|---------------------|
| Accumulated Surplus | <u>2021</u> | <u>2020</u> | <u>2019</u> |
| Unrestricted Surplus | 1,248,342 | 1,248,342 | 2,405,167 |
| Restricted Surplus | 23,385,854 | 24,901,824 | 23,724,288 |
| Equity in Tangible Capital Assets | 108,392,064 | 95,605,733 | 89,160,318 |

| | <u>2021</u> | <u>2020</u> | <u>2019</u> |
|------------------------|-------------|-------------|-------------|
| Debt Limit Information | | | |
| Debt limit | 32,480,523 | 29,195,316 | 25,953,969 |
| Actual debt | 14,844,478 | 14,455,562 | 16,730,268 |
| Debt servicing limit | 5,413,421 | 4,865,886 | 4,325,662 |
| Actual servicing | 1,414,914 | 1,314,197 | 1,425,224 |
| | | | |
| Education Taxes | 2,851,508 | 2,712,597 | 2,551,952 |

lberta Government

Property Tax Rates Profile

Created on 6/27/2025 12:53:40PM

Municipal Code:

Property Tax Rates (expressed in mills)

1berta Government

Assessment Profile

Created on 6/27/2025 12:54:46PM

| Town of Coaldale Municipal Code: 0069 | | | | | | | |
|---|-----------------------------|---------------------------|-----------------|--|--|--|--|
| | <u>2024</u> | <u>2023</u> | <u>2022</u> | | | | |
| Equalized Assessment | | | | | | | |
| Residential | \$1,078,255,448 | \$977,745,989 | \$947,496,711 | | | | |
| Farmland | 390,030 | 392,260 | 408,140 | | | | |
| Non-residential | 168,859,002 | 142,895,359 | 128,612,004 | | | | |
| Non-residential linear | 10,236,530 | 9,834,300 | 9,373,530 | | | | |
| Non-residential railway | 0 | 0 | 0 | | | | |
| Non-res. co-generating M&E | 0 | 0 | 0 | | | | |
| Machinery and equipment | 2,558,720 | 2,483,880 | 2,469,050 | | | | |
| Total = | \$1,260,299,730 | \$1,133,351,788 | \$1,088,359,435 | | | | |
| Equalized municipal tax rates* | 0 | 0 | 0.0081 | | | | |
| * The formula is to divide prior year's Municipa | I Property Taxes by current | year's Total Equalized As | sessment | | | | |
| Assessment Statistics | | | | | | | |
| Total assessment services cost | \$0 | \$0 | \$0 | | | | |
| Number of Asst. Complaints Heard by Assessment Review Board | 0 | 0 | 0 | | | | |

| Governm | nent | Created on 6/27/2025 12:4 | 7:18PM | |
|--|-------------------|--|--|--|
| Town of | Coalhur | st | | Municipal Code: 03 |
| Location De | scription | View Location Map (url to the | pdf location map) | |
| Twp I 9 | Rge 22 | Mer W4 | Longitude 112°56' | Latitude 49°45' |
| ncorporatio Municipal Bo | - | cument Search (url to search results | s page of Annexation PDF's) | |
| <u>Status</u> : <u>Authority</u> : <u>Gazette</u> : <u>Comments</u> : | May 31 | n Council 324/95 , 1995, p. 1148 shed as the Town of Coalhurst. | <u>Effective Date</u> : <u>Authority Date</u> : | June 01, 1995 April 12, 1995 |
| <u>Status</u> : <u>Authority</u> : <u>Gazette</u> : Comments: | Jan 31, | n Council 32/79 1979, p. 252 I as the Village of Coalhurst. | <u>Effective Date</u> : <u>Authority Date</u> : | January 15, 1979 January 09, 1979 |
| <u>Status</u> : Authority: <u>Gazette</u> : Comments: | Dec 15 Dissolv | n Council 1657/36 , 1936, p. 1282 ed the Village of Coalhurst to becon ement District No. 68. | <u>Effective Date</u> : <u>Authority Date</u> : ne a hamlet. This area was add | December 31, 1936 December 01, 1936 led to |
| <u>Status</u> : <u>Authority</u> : <u>Gazette</u> : <u>Comments</u> : | Dec 31 | rial Order , 1913, p. 1079 I as the Village of Coalhurst. | <u>Effective Date</u> : <u>Authority Date</u> : | December 17, 1913 December 17, 1913 |

The Municipal Profiles are a compilation of statistical, financial, and other information about municipalities in the Province of Alberta. The information is based on reports submitted and data made available to Alberta Municipal Affairs as of today. The Ministry is not responsible for the accuracy of the information. Users are encouraged to verify the accuracy of the information contained in the Municipal Profiles before relving on it



Contacts Profile

Created on 6/27/2025 12:49:10PM

Town of Coalhurst

Web Site: <u>www.coalhurst.ca</u> Email: main@coalhurst.ca

Hours of Operation: 9:00am-4:30pm Mon-Fri

Mayor

Lyndsay Montina Email: Imontina@coalhurst.ca

Councillors

Scott Akkermans Jesse Potrie Heather Caldwell

Deborah Florence

Chief Administrative Officer

Karlene Betteridge Email: cao@coalhurst.ca

MLA & Constituency

Honourable Joseph Schow, Cardston-Siksika

The Municipal Profiles are a compilation of statistical, financial, and other information about municipalities in the Province of Alberta. The information is based on reports submitted and data made available to Alberta Municipal Affairs as of today. The Ministry is not responsible for the accuracy of the information. Users are encouraged to verify the accuracy of the information contained in the Municipal Profiles before relying on it

Municipal Code: 0360

PO Box 456 Coalhurst, AB T0L 0V0 Phone: 403-381-3033 Fax: 403-381-2924



Statistics Profile

Created on 6/27/2025 12:50:51PM

Town of Coalhurst

Municipal Code:0360

Membership in regional services commissions

Oldman River Regional Services Commission

| | <u>2021</u> | <u>2020</u> | <u>2019</u> | <u>2018</u> | <u>2017</u> |
|--|-------------|-------------|-------------|-------------|-------------|
| Population | | | 2,784 | 2,767 | 2,668 |
| Total Full-Time Municipal Positions | 12 | 12 | 11 | 11 | 11 |
| Total Area of Municipality (Hectares) | 272.0 | 272.0 | 272.0 | 272.1 | 272.1 |
| Number of Hamlets (Specialized Municipalities & Municipal Districts Only) | | | | | |
| Length of all Open Roads Maintained (Kilometers) | 25.79 | 25.79 | 24.18 | 24.18 | 24.18 |
| Water Mains Length (Kilometers) | 24.65 | 24.65 | 30.68 | 30.68 | 30.68 |
| Wastewater Mains Length (Kilometers) | 20.89 | 20.89 | 25.00 | 25.00 | 25.00 |
| Storm Drainage Mains Length (Kilometers) | 2.08 | 2.08 | 2.08 | 2.08 | 2.08 |
| Number of Residences (Summer Villages Only) | | | | | |
| Number of Dwelling Units | 1,027 | 1,101 | 1,101 | 1,078 | 1,078 |



Created on 6/27/2025 12:52:43PM

Town of Coalhurst

<u>2021</u> 2020 <u>2019</u> Assets \$11,706,841 \$11,985,687 \$8,571,790 Cash and Temporary Investments Taxes & Grants in Place of Taxes Receivable Current 100,141 99,406 122,112 Arrears 36,834 51,196 28,164 0 0 0 Allowance 0 0 **Receivable From Other Governments** 526,084 0 0 Loans Receivable 0 1,072,061 Trade and Other Receivables 211,859 3,114,580 **Debt Charges Recoverable** 0 0 0 Inventories Held for Resale Land 0 0 0 Other 0 0 0 0 0 0 Long Term Investments 0 0 0 Other Current Assets 0 0 0 Other Long Term Assets **Total Financial Assets** \$12,874,232 \$11,836,646 \$12,915,877 Liabilities \$0 \$0 \$0 **Temporary Loans Payable** Payable to Other Governments 0 0 0 168.002 133,614 Accounts Payable & Accrued Liabilities 357,128 **Deposit Liabilities** 332,371 319,564 1,176,180 **Deferred Revenue** 1,558,149 2,397,578 1,808,355 Long Term Debt 3,796,202 3,646,461 3,941,105 Other Current Liabilities 0 0 0 0 0 0 Other Long Term Liabilities **Total Liabilities** \$5,894,109 \$6,681,346 \$7,059,254 \$7,021,768 \$6,192,886 \$4,777,392 Net Financial Assets (Net Debt) **Non-Financial Assets Tangible Capital Assets** \$29,134,841 \$28,072,623 \$26,875,956 Inventory for Consumption 0 0 0 0 0 33,091 Prepaid Expenses **Total Non-Financial Assets** \$29,134,841 \$28,072,623 \$26,909,047 **Accumulated Surplus** \$36,156,609 \$34,265,509 \$31,686,439

The Municipal Profiles are a compilation of statistical, financial, and other information about municipalities in the Province of Alberta. The information is based on reports submitted and data made available to Alberta Municipal Affairs as of today. The Ministry is not responsible for the accuracy of the information. Users are encouraged to verify the accuracy of the information contained in the Municipal Profiles before relving on it

Municipal Code: 0360



Created on 6/27/2025 12:52:43PM

| Town of Coalhurst | | М | inicipal Code: 0360 |
|-----------------------------------|-------------|-------------|---------------------|
| | <u>2021</u> | <u>2020</u> | <u>2019</u> |
| Accumulated Surplus | | | |
| Unrestricted Surplus | 2,599,243 | 1,906,981 | 1,087,015 |
| Restricted Surplus | 7,161,987 | 7,148,234 | 6,704,639 |
| Equity in Tangible Capital Assets | 26,395,379 | 25,210,294 | 23,894,785 |

| | <u>2021</u> | <u>2020</u> | <u>2019</u> |
|------------------------|-------------|-------------|-------------|
| Debt Limit Information | | | |
| Debt limit | 6,978,246 | 7,605,125 | 7,192,028 |
| Actual debt | 3,646,461 | 3,796,202 | 3,941,105 |
| Debt servicing limit | 1,163,041 | 1,267,521 | 1,198,671 |
| Actual servicing | 266,586 | 266,586 | 266,586 |
| | | | |
| Education Taxes | 718,221 | 690,923 | 678,758 |

lberta Government

Property Tax Rates Profile

Created on 6/27/2025 12:53:40PM

Municipal Code:

Property Tax Rates (expressed in mills)

Assessment Profile

1berta

Government

Created on 6/27/2025 12:54:46PM

| Town of Coalhurst | | | Municipal Code: 0360 |
|---|-----------------------------|----------------------------|----------------------|
| | <u>2024</u> | <u>2023</u> | <u>2022</u> |
| Equalized Assessment | | | |
| Residential | \$311,391,942 | \$276,875,112 | \$267,912,765 |
| Farmland | 40,760 | 40,760 | 40,760 |
| Non-residential | 11,732,630 | 11,495,680 | 11,336,140 |
| Non-residential linear | 3,023,310 | 2,851,710 | 2,751,570 |
| Non-residential railway | 0 | 0 | 0 |
| Non-res. co-generating M&E | 0 | 0 | 0 |
| Machinery and equipment | 19,580 | 18,370 | 17,930 |
| Total = | \$326,208,222 | \$291,281,632 | \$282,059,165 |
| Equalized municipal tax rates* | 0 | 0 | 0.0074 |
| • * The formula is to divide prior year's Municipal | Property Taxes by current y | year's Total Equalized Ass | sessment |
| Assessment Statistics | | | |
| Total assessment services cost | \$0 | \$0 | \$0 |
| Number of Asst. Complaints Heard by Assessment Review Board | 0 | 0 | 0 |

| Gover | nment | | Location and History Profile Created on 6/27/2025 12:47:18PM | |
|--|---|--|---|--|
| Town o | of Cochi | rane | | Municipal Code: 00 |
| Location D | Description | า | View Location Map (url to the pdf location map) | |
| Twp | Rge | Mer | Longitude | Latitude |
| 26 | 4 | W5 | 114°28' | 51°11' |
| Incorporat | ion Histor | у У | | |
| Incorporat | ion Histor | у У | w County ant Search (url to search results page of Annexation PDF's) | |
| Incorporat Municipal <u>Status</u> : | tion Histor Boundary Tow | y Docume | ent Search (url to search results page of Annexation PDF's) | February 15, 1971 |
| Incorporat <u>Municipal</u> <u>Status</u> : <u>Authority</u> : | tion Histor Boundary Tow Orde | y Docume n er in Cou | ant Search (url to search results page of Annexation PDF's) Effective Date: uncil 239/71 | February 15, 1971 February 09, 1971 |
| Incorporat Municipal Status: Authority: Gazette: | tion Histor Boundary Tow Orde Feb | y Docume n er in Cou 27, 197 | ant Search (url to search results page of Annexation PDF's) Effective Date: Authority Date: 1, p. 587 | |
| Incorporat Municipal Status: Authority: Gazette: | tion Histor Boundary Tow Orde Feb | y Docume n er in Cou 27, 197 | ant Search (url to search results page of Annexation PDF's) Effective Date: uncil 239/71 | |
| Rural neig Incorporat <u>Municipal</u> <u>Status</u> : <u>Authority</u> : <u>Gazette</u> : <u>Comment</u> <u>Status</u> : | tion Histor Boundary Tow Orde Feb | y Docume n er in Cou 27, 197 ned as ti | ant Search (url to search results page of Annexation PDF's) Effective Date: Authority Date: 1, p. 587 | |
| Incorporat <u>Municipal</u> <u>Status</u> : <u>Authority</u> : <u>Gazette</u> : <u>Comment</u> | tion Histor Boundary Tow Orde Feb <u>s</u> : Forr Villa | y Docume n er in Cou 27, 197 ned as ti | ant Search (url to search results page of Annexation PDF's) Effective Date: Uncil 239/71 Authority Date: 1, p. 587 he Town of Cochrane. | February 09, 1971 |
| Incorporat Municipal Status: Authority: Gazette: Comment Status: | tion Histor Boundary Tow Orde Feb <u>s</u> : Forr Villa Orde | y Docume n er in Cou 27, 197 ned as ti | ant Search (url to search results page of Annexation PDF's) Luncil 239/71 1, p. 587 he Town of Cochrane. Lincil 229/03 Effective Date: Authority Date: Authority Date: | February 09, 1971 June 17, 1903 |

The Municipal Profiles are a compilation of statistical, financial, and other information about municipalities in the Province of Alberta. The information is based on reports submitted and data made available to Alberta Municipal Affairs as of today. The Ministry is not responsible for the accuracy of the information. Users are encouraged to verify the accuracy of the information contained in the Municipal Profiles before relving on it



Contacts Profile

Created on 6/27/2025 12:49:10PM

Town of Cochrane

Web Site: <u>www.cochrane.ca</u> Email: cochrane@cochrane.ca

Hours of Operation:

8:30am-4:30pm Mon-Fri

Mayor Jeff Genung Email: jeff.genung@cochrane.ca

Councillors

Marni Fedeyko Morgan Nagel Susan Flowers Alex Reed Tara McFadden Patrick Wilson

Chief Administrative Officer

Mike Derricott Email: mike.derricott@cochrane.ca

MLA & Constituency

Honourable Pete Guthrie, Airdrie-Cochrane

The Municipal Profiles are a compilation of statistical, financial, and other information about municipalities in the Province of Alberta. The information is based on reports submitted and data made available to Alberta Municipal Affairs as of today. The Ministry is not responsible for the accuracy of the information. Users are encouraged to verify the accuracy of the information contained in the Municipal Profiles before relying on it

Municipal Code: 0070

101 RancheHouse Road Cochrane, AB T4C 2K8 **Phone:** 403-851-2500 **Fax:** 403-932-6032



Statistics Profile Created on 6/27/2025 12:50:51PM

Town of Cochrane

Municipal Code:0070

Membership in regional services commissions

(None)

| | <u>2021</u> | <u>2020</u> | <u>2019</u> | <u>2018</u> | <u>2017</u> |
|--|-------------|-------------|-------------|-------------|-------------|
| Population | | | 29,277 | 27,960 | 26,320 |
| Total Full-Time Municipal Positions | 191 | 171 | 207 | 185 | 162 |
| Total Area of Municipality (Hectares) | 3,173.0 | 3,173.0 | 3,173.0 | 3,094.7 | 3,094.7 |
| Number of Hamlets (Specialized Municipalities & Municipal Districts Only) | | | | | |
| Length of all Open Roads Maintained (Kilometers) | 152.55 | 151.65 | 187.20 | 171.54 | 176.50 |
| Water Mains Length (Kilometers) | 155.55 | 154.83 | 155.60 | 147.75 | 146.20 |
| Wastewater Mains Length (Kilometers) | 150.37 | 147.52 | 152.60 | 148.88 | 143.40 |
| Storm Drainage Mains Length (Kilometers) | 107.30 | 106.56 | 106.40 | 98.30 | 97.30 |
| Number of Residences (Summer Villages Only) | | | | | |
| Number of Dwelling Units | 12,909 | 12,135 | 12,383 | 11,819 | 11,669 |



Created on 6/27/2025 12:52:43PM

Town of Cochrane

Municipal Code: 0070

| | <u>2021</u> | <u>2020</u> | <u>2019</u> |
|---|---------------|---------------|---------------|
| Assets | | | |
| Cash and Temporary Investments | \$85,402,344 | \$72,121,528 | \$65,194,025 |
| Taxes & Grants in Place of Taxes Receivable | | | |
| Current | 738,006 | 1,038,486 | 711,337 |
| Arrears | 293,563 | 275,414 | 174,052 |
| Allowance | 0 | 0 | 0 |
| Receivable From Other Governments | 2,238,493 | 10,016,011 | 665,651 |
| Loans Receivable | 0 | 0 | 0 |
| Trade and Other Receivables | 9,338,961 | 4,686,553 | 12,681,751 |
| Debt Charges Recoverable | 0 | 0 | 0 |
| Inventories Held for Resale | | | |
| Land | 0 | 0 | 0 |
| Other | 2,625 | 4,155 | 4,155 |
| Long Term Investments | 155,798 | 2,017,688 | 6,958,134 |
| Other Current Assets | 0 | 0 | 0 |
| Other Long Term Assets | 0 | 0 | 0 |
| Total Financial Assets | \$98,169,790 | \$90,159,835 | \$86,389,105 |
| Temporary Loans Payable | \$0 | \$0 | \$0 |
| Payable to Other Governments | ¢0 0 | ¢0 0 | ¢0 0 |
| Accounts Payable & Accrued Liabilities | 11,154,606 | 7,707,529 | 11,397,741 |
| Deposit Liabilities | 1,486,982 | 1,822,309 | 1,941,443 |
| Deferred Revenue | 10,991,729 | 16,267,740 | 7,057,569 |
| Long Term Debt | 21,635,051 | 14,102,243 | 15,634,368 |
| Other Current Liabilities | 21,000,001 | 0 | 13,034,000 |
| Other Long Term Liabilities | 0 | 0 | 0 |
| Total Liabilities | \$45,268,368 | \$39,899,821 | \$36,031,121 |
| Not Financial Accesta (Not Dabá) | ¢52 001 422 | \$50,260,014 | |
| Net Financial Assets (Net Debt) | \$52,901,422 | \$50,260,014 | \$50,357,984 |
| Non-Financial Assets | | | |
| Tangible Capital Assets | \$491,392,980 | \$472,767,302 | \$454,815,932 |
| Inventory for Consumption | 0 | 0 | 0 |
| Prepaid Expenses | 2,774 | 64,553 | 72,602 |
| Total Non-Financial Assets | \$491,395,754 | \$472,831,855 | \$454,888,534 |
| Accumulated Surplus | \$544,297,176 | \$523,091,869 | \$505,246,518 |



Created on 6/27/2025 12:52:43PM

| Town of Cochrane | | Ν | Iunicipal Code: 0070 |
|-----------------------------------|-------------|-------------|----------------------|
| | <u>2021</u> | <u>2020</u> | <u>2019</u> |
| Accumulated Surplus | | | |
| Unrestricted Surplus | 26,504,693 | 18,882,187 | 991,108 |
| Restricted Surplus | 48,034,554 | 45,544,623 | 65,073,846 |
| Equity in Tangible Capital Assets | 469,757,929 | 458,665,059 | 439,181,564 |

| | <u>2021</u> | <u>2020</u> | <u>2019</u> |
|------------------------|-------------|-------------|-------------|
| Debt Limit Information | | | |
| Debt limit | 101,074,663 | 88,996,003 | 93,180,456 |
| Actual debt | 21,635,051 | 14,102,243 | 15,634,368 |
| Debt servicing limit | 16,845,777 | 14,832,667 | 15,530,076 |
| Actual servicing | 2,953,913 | 2,295,751 | 2,373,994 |
| | | | |
| Education Taxes | 15,500,204 | 15,224,439 | 14,753,120 |

lberta Government

Property Tax Rates Profile

Created on 6/27/2025 12:53:40PM

Municipal Code:

Property Tax Rates (expressed in mills)

1berta Government

Assessment Profile

Created on 6/27/2025 12:54:46PM

| Town of Cochrane | | | Municipal Code: 0070 |
|---|-----------------------------|---------------------------|----------------------|
| | <u>2024</u> | <u>2023</u> | <u>2022</u> |
| Equalized Assessment | | | |
| Residential | \$6,636,705,904 | \$5,660,052,236 | \$5,111,340,500 |
| Farmland | 162,700 | 165,500 | 165,600 |
| Non-residential | 630,870,331 | 592,257,365 | 599,276,884 |
| Non-residential linear | 54,561,230 | 52,172,640 | 50,793,810 |
| Non-residential railway | 0 | 0 | 0 |
| Non-res. co-generating M&E | 0 | 0 | 0 |
| Machinery and equipment | 14,150,380 | 13,494,920 | 13,445,310 |
| Total = | \$7,336,450,545 | \$6,318,142,661 | \$5,775,022,104 |
| Equalized municipal tax rates* | 0 | 0 | 0.0051 |
| * The formula is to divide prior year's Municipal | l Property Taxes by current | year's Total Equalized As | sessment |
| Assessment Statistics | | | |
| Total assessment services cost | \$0 | \$0 | \$0 |
| Number of Asst. Complaints Heard by Assessment Review Board | 0 | 0 | 0 |

| Abe | | | Location and History Profile Created on 6/27/2025 12:47:18PM | |
|---|---|--|--|--|
| Town o | f Coror | nation | | Municipal Code: 00 |
| Location D | escriptio | n | View Location Map (url to the pdf location map) | |
| Twp 36 | Rge 11 | Mer W4 | Longitude 111°27' | Latitude 52°5' |
| Incorporat | on Histor | у У | Paintearth No. 18 | |
| Incorporati Municipal E | on Histor | y Docume | nt Search (url to search results page of Annexation PDF's) | Anril 29, 1912 |
| Incorporati Municipal E <u>Status</u> : | on Histor Boundary Tow | y Docume | ent Search (url to search results page of Annexation PDF's) | • |
| Incorporati <u>Municipal E</u> <u>Status</u> : <u>Authority</u> : | on Histor Boundary Tow Orde | y Docume n er in Cou | ant Search (url to search results page of Annexation PDF's) Effective Date: uncil 377/12 <u>Authority Date</u> : | • |
| Incorporati Municipal E <u>Status</u> : | on Histor Boundary Tow Ord May | y Docume n er in Cou | ent Search (url to search results page of Annexation PDF's) | • |
| Incorporati Municipal E <u>Status</u> : <u>Authority</u> : <u>Gazette</u> : | on Histor Boundary Tow Ord May | y Docume n er in Cou 15, 191 iicipal sta | ant Search (url to search results page of Annexation PDF's) Luncil 377/12 2, p. 286, May 31,1912 p. 312 | • |
| Incorporati <u>Municipal E</u> <u>Status</u> : <u>Authority</u> : <u>Gazette</u> : <u>Comments</u> | on Histor Boundary Tow Ord May E: Mur Villa | Ty Docume n er in Cou 15, 191 iicipal sta | ant Search (url to search results page of Annexation PDF's) Effective Date: Juncil 377/12 Authority Date: 2, p. 286, May 31,1912 p. 312 atus and name changed from Village to Town of Coronation. | April 29, 1912 May 03, 1912 December 16, 1911 December 16, 1911 |
| Incorporati Municipal E Status: Authority: Gazette: Comments Status: | on Histor Boundary Tow Orde May s: Mur Villa Orde Dec | Docume n er in Cou 15, 191 iicipal sta ge er in Cou | Int Search (url to search results page of Annexation PDF's) Effective Date: uncil 377/12 Authority Date: 2, p. 286, May 31,1912 p. 312 atus and name changed from Village to Town of Coronation. Effective Date: Effective Date: | May 03, 1912 December 16, 1911 |

The Municipal Profiles are a compilation of statistical, financial, and other information about municipalities in the Province of Alberta. The information is based on reports submitted and data made available to Alberta Municipal Affairs as of today. The Ministry is not responsible for the accuracy of the information. Users are encouraged to verify the accuracy of the information contained in the Municipal Profiles before relving on it



Contacts Profile

Created on 6/27/2025 12:49:10PM

Town of Coronation

Web Site: <u>www.town.coronation.ab.ca</u> Email: admin@town.coronation.ab.ca

Hours of Operation:

8:30am-4:30pm Mon-Fri

Mayor

Ronald Checkel **Email:** ronc@coronation.ca

Councillors

Brett Alderdice Mark Stannard Cody Hillmer

Matthew Peacock

Interim Chief Administrative Officer

Delayne Golby Email: delayneg@town.coronation.ab.ca

MLA & Constituency

Honourable Nate Horner, Drumheller-Stettler

The Municipal Profiles are a compilation of statistical, financial, and other information about municipalities in the Province of Alberta. The information is based on reports submitted and data made available to Alberta Municipal Affairs as of today. The Ministry is not responsible for the accuracy of the information. Users are encouraged to verify the accuracy of the information contained in the Municipal Profiles before relying on it

Municipal Code: 0075

PO Box 219 Coronation, AB T0C 1C0 **Phone:** 403-578-3679 **Fax:** 403-578-3020



Statistics Profile Created on 6/27/2025 12:50:51PM

Town of Coronation

Municipal Code:0075

Membership in regional services commissions

Shirley McClellan Regional Water Services Commission

| | <u>2021</u> | <u>2020</u> | <u>2019</u> | <u>2018</u> | <u>2017</u> |
|--|-------------|-------------|-------------|-------------|-------------|
| Population | | | 940 | 940 | 940 |
| Total Full-Time Municipal Positions | 9 | 9 | 9 | 9 | 9 |
| Total Area of Municipality (Hectares) | 357.0 | 357.0 | 357.0 | 369.0 | 369.0 |
| Number of Hamlets (Specialized Municipalities & Municipal Districts Only) | | | | | |
| Length of all Open Roads Maintained (Kilometers) | 22.00 | 22.00 | 22.00 | 22.00 | 22.00 |
| Water Mains Length (Kilometers) | 35.00 | 35.00 | 35.00 | 35.00 | 35.00 |
| Wastewater Mains Length (Kilometers) | 23.50 | 23.50 | 23.50 | 23.50 | 23.50 |
| Storm Drainage Mains Length (Kilometers) | | | | | |
| Number of Residences (Summer Villages Only) | | | | | |
| Number of Dwelling Units | 462 | 462 | 462 | 462 | 467 |



Created on 6/27/2025 12:52:43PM

Town of Coronation

2021 2020 <u>2019</u> Assets \$2,539,114 \$1,641,954 \$2,258,697 Cash and Temporary Investments Taxes & Grants in Place of Taxes Receivable Current 176,281 184,568 134,367 Arrears 309,787 303,440 366,242 (83, 854)(74, 477)(64, 190)Allowance **Receivable From Other Governments** 210,027 14,425 124,093 Loans Receivable 0 0 0 355,860 Trade and Other Receivables 288,326 215.867 **Debt Charges Recoverable** 0 0 0 Inventories Held for Resale Land 597,097 606,194 494,967 Other 0 0 0 0 0 0 Long Term Investments 0 0 0 Other Current Assets 0 0 0 Other Long Term Assets **Total Financial Assets** \$4,104,312 \$3,581,173 \$2,913,300 Liabilities \$0 \$0 \$0 **Temporary Loans Payable** Payable to Other Governments 0 0 0 210,829 210,985 136,493 Accounts Payable & Accrued Liabilities **Deposit Liabilities** 4,030 2,950 1,650 **Deferred Revenue** 492,416 463,613 401,170 Long Term Debt 0 0 90,661 Other Current Liabilities 27,377 35,004 32,739 Other Long Term Liabilities 0 0 0 **Total Liabilities** \$734,652 \$712,552 \$662,713 \$3,369,660 \$2,868,621 \$2,250,587 Net Financial Assets (Net Debt) **Non-Financial Assets Tangible Capital Assets** \$9,321,860 \$9,312,906 \$9,298,081 Inventory for Consumption 0 0 0 0 0 0 Prepaid Expenses **Total Non-Financial Assets** \$9,321,860 \$9,312,906 \$9,298,081 Accumulated Surplus \$12,691,520 \$12,181,527 \$11,548,668

The Municipal Profiles are a compilation of statistical, financial, and other information about municipalities in the Province of Alberta. The information is based on reports submitted and data made available to Alberta Municipal Affairs as of today. The Ministry is not responsible for the accuracy of the information. Users are encouraged to verify the accuracy of the information contained in the Municipal Profiles before relving on it

Municipal Code: 0075



Created on 6/27/2025 12:52:43PM

| Town of Coronation | | Mu | nicipal Code: 0075 |
|-----------------------------------|-------------|-------------|--------------------|
| Accumulated Surplus | <u>2021</u> | <u>2020</u> | <u>2019</u> |
| Unrestricted Surplus | 617,336 | 229,509 | (214,136) |
| Restricted Surplus | 2,752,324 | 2,639,112 | 2,555,384 |
| Equity in Tangible Capital Assets | 9,321,860 | 9,312,906 | 9,207,420 |

| | <u>2021</u> | <u>2020</u> | <u>2019</u> |
|------------------------|-------------|-------------|-------------|
| Debt Limit Information | | | |
| Debt limit | 4,326,719 | 4,140,341 | 4,229,645 |
| Actual debt | 0 | 0 | 90,661 |
| Debt servicing limit | 721,120 | 690,057 | 704,941 |
| Actual servicing | 0 | 0 | 92,620 |
| | | | |
| Education Taxes | 222,535 | 220,781 | 218,782 |

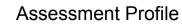
lberta Government

Property Tax Rates Profile

Created on 6/27/2025 12:53:40PM

Municipal Code:

Property Tax Rates (expressed in mills)



1berta

Government

Created on 6/27/2025 12:54:47PM

| Town of Coronation | | Ν | Junicipal Code: 0075 |
|---|-----------------------------|----------------------------|----------------------|
| | <u>2024</u> | <u>2023</u> | <u>2022</u> |
| Equalized Assessment | | | |
| Residential | \$55,780,362 | \$55,533,759 | \$55,192,792 |
| Farmland | 12,320 | 12,320 | 12,320 |
| Non-residential | 20,136,576 | 19,936,491 | 19,668,751 |
| Non-residential linear | 2,075,870 | 1,949,100 | 1,924,650 |
| Non-residential railway | 0 | 0 | 0 |
| Non-res. co-generating M&E | 0 | 0 | 0 |
| Machinery and equipment | 106,040 | 101,970 | 101,980 |
| Total = | \$78,111,168 | \$77,533,640 | \$76,900,493 |
| Equalized municipal tax rates* | 0 | 0 | 0.0164 |
| * The formula is to divide prior year's Municipal | Property Taxes by current y | ear's Total Equalized Asse | essment |
| Assessment Statistics | | | |
| Total assessment services cost | \$0 | \$0 | \$0 |
| Number of Asst. Complaints Heard by Assessment Review Board | 0 | 0 | 0 |

| Albe Govern | nment | | Location and History Profile Created on 6/27/2025 12:47:19PM | |
|--|--|---|---|--|
| Town o | f Cross | field | | Municipal Code: 00 |
| Location D | escriptio | n <u>V</u> | View Location Map (url to the pdf location map) | |
| Twp 28 | Rge 1 | Mer W5 | Longitude 114°2' | Latitude 51°26' |
| ncorporat | ion Histor | у У | | |
| Incorporat | ion Histor Boundary | 'y Document | t <u>Search</u> (url to search results page of Annexation PDF's) | August 01, 1080 |
| Incorporat <u>Municipal E</u> <u>Status</u> : | ion Histor Boundary Tow | y Document | t <u>Search</u> (url to search results page of Annexation PDF's) <u>Effective Date</u> : | August 01, 1980 |
| <u>Status</u> : <u>Authority</u> : | ion Histor Boundary Tow Orde | y Document n er in Counc | t <u>Search</u> (url to search results page of Annexation PDF's) <u>Effective Date</u> : acil 719/80 <u>Authority Date</u> : | • |
| Incorporat <u>Municipal E</u> <u>Status</u> : <u>Authority</u> : <u>Gazette</u> : | ion Histor Boundary Tow Orde Aug | y <u>Document</u> n er in Counc 15, 1980, | t <u>Search</u> (url to search results page of Annexation PDF's) <u>Effective Date</u> : acil 719/80 <u>Authority Date</u> : | • |
| Incorporat <u>Municipal E</u> <u>Status</u> : | ion Histor Boundary Tow Orde Aug | y Document n er in Cound 15, 1980, ned as the | t <u>Search</u> (url to search results page of Annexation PDF's) Effective Date: ncil 719/80 Authority Date: p. 2795 P. 2795 | July 23, 1980 |
| Incorporat <u>Municipal E</u> <u>Status</u> : <u>Authority</u> : <u>Gazette</u> : <u>Comments</u> | ion Histor Boundary Tow Orde Aug S: Forr Villa | y Document n er in Cound 15, 1980, ned as the | t Search (url to search results page of Annexation PDF's) Effective Date: p. 2795 e Town of Crossfield. Effective Date: Effective Date: Effectiv | August 01, 1980 July 23, 1980 June 03, 1907 June 03, 1907 |
| Incorporat Municipal E Status: Authority: Gazette: Comments Status: | ion Histor Boundary Tow Orde Aug s: Forr Villa Orde | y Document n er in Cound 15, 1980, ned as the ge | t Search (url to search results page of Annexation PDF's) Effective Date: Authority Date: p. 2795 e Town of Crossfield. Effective Date: Effective Date: | July 23, 1980 June 03, 1907 |

The Municipal Profiles are a compilation of statistical, financial, and other information about municipalities in the Province of Alberta. The information is based on reports submitted and data made available to Alberta Municipal Affairs as of today. The Ministry is not responsible for the accuracy of the information. Users are encouraged to verify the accuracy of the information contained in the Municipal Profiles before relving on it



Contacts Profile

Created on 6/27/2025 12:49:11PM

Town of Crossfield

Web Site: <u>www.crossfieldalberta.com</u> Email: town@crossfieldalberta.com

Hours of Operation:

9:00am-4:30pm Mon-Fri

Mayor

Kim Harris Email: mayorharris@crossfieldalberta.com

Councillors

Luke Brennan Michael Knight Joanne Fox Jo Lambert Justin Gustafson Shawn Vang

Chief Administrative Officer

Kinza Barney Email: kinzab@crossfieldalberta.com

MLA & Constituency

Honourable Nathan Cooper, Olds-Didsbury-Three Hills

The Municipal Profiles are a compilation of statistical, financial, and other information about municipalities in the Province of Alberta. The information is based on reports submitted and data made available to Alberta Municipal Affairs as of today. The Ministry is not responsible for the accuracy of the information. Users are encouraged to verify the accuracy of the information contained in the Municipal Profiles before relying on it

Municipal Code: 0079

PO Box 500 Crossfield, AB T0M 0S0 **Phone:** 403-946-5565 **Fax:** 403-946-4523



Statistics Profile Created on 6/27/2025 12:50:51PM

Town of Crossfield

Municipal Code:0079

Membership in regional services commissions

Mountain View Regional Water Services Commission

| | <u>2021</u> | <u>2020</u> | <u>2019</u> | <u>2018</u> | <u>2017</u> |
|--|-------------|-------------|-------------|-------------|-------------|
| Population | | | 3,377 | 3,308 | 3,055 |
| Total Full-Time Municipal Positions | 22 | 22 | 22 | 23 | 19 |
| Total Area of Municipality (Hectares) | 1,184.0 | 1,184.0 | 1,184.0 | 1,177.2 | 1,177.2 |
| Number of Hamlets (Specialized Municipalities & Municipal Districts Only) | | | | | |
| Length of all Open Roads Maintained (Kilometers) | 39.97 | 36.84 | 36.84 | 36.84 | 36.84 |
| Water Mains Length (Kilometers) | 48.15 | 19.29 | 19.29 | 19.29 | 19.29 |
| Wastewater Mains Length (Kilometers) | 30.99 | 13.28 | 13.28 | 13.28 | 13.28 |
| Storm Drainage Mains Length (Kilometers) | 7.38 | 2.00 | 1.00 | 1.00 | 1.00 |
| Number of Residences (Summer Villages Only) | | | | | |
| Number of Dwelling Units | 1,425 | 1,288 | 1,252 | 1,248 | 1,210 |



Created on 6/27/2025 12:52:43PM

Town of Crossfield

<u>2021</u> 2020 <u>2019</u> Assets \$4,699,119 \$10,095,211 \$3,376,479 Cash and Temporary Investments Taxes & Grants in Place of Taxes Receivable Current 394,967 301,360 189,479 154,770 137,335 Arrears 189,807 0 0 Allowance 2,875,074 1,570,663 **Receivable From Other Governments** 482,862 628,000 791,857 Loans Receivable 0 Trade and Other Receivables 577,589 404,142 588,353 **Debt Charges Recoverable** 0 0 Inventories Held for Resale Land 0 0 Other 0 0 0 0 Long Term Investments 0 0 Other Current Assets 0 0 Other Long Term Assets **Total Financial Assets** \$7,739,825 \$6,344,344 \$13,372,898 Liabilities \$0 \$0 \$0 **Temporary Loans Payable** Payable to Other Governments 0 1,881,890 33,065 607,268 0 1,219,002 Accounts Payable & Accrued Liabilities **Deposit Liabilities** 200,488 175,466 225,426 **Deferred Revenue** 1,660,587 1,397,619 1,132,173 Long Term Debt 8,468,914 7,994,728 8,937,096 Other Current Liabilities 0 0 Other Long Term Liabilities 0 0 **Total Liabilities** \$10,463,071 \$11,923,889 \$11,546,762 \$(4,118,727) \$(4,184,064) \$1,826,136 Net Financial Assets (Net Debt) **Non-Financial Assets Tangible Capital Assets** \$53,975,364 \$49,871,817 \$42,295,782 Inventory for Consumption 0 0 95,129 220,105 Prepaid Expenses 90,561 **Total Non-Financial Assets** \$54,070,493 \$49,962,378 \$42,515,887 **Accumulated Surplus** \$49,951,766 \$45,778,314 \$44,342,023

The Municipal Profiles are a compilation of statistical, financial, and other information about municipalities in the Province of Alberta . The information is based on reports submitted and data made available to Alberta Municipal Affairs as of today. The Ministry is not responsible for the accuracy of the information. Users are encouraged to verify the accuracy of the information contained in the Municipal Profiles before relvina on it

Municipal Code: 0079

0

0

0

0

0

0

0

0 0

0



Created on 6/27/2025 12:52:43PM

| Town of Crossfield | | Μι | inicipal Code: 0079 |
|-----------------------------------|-------------|-------------|---------------------|
| | <u>2021</u> | <u>2020</u> | <u>2019</u> |
| Accumulated Surplus | | | |
| Unrestricted Surplus | 67,784 | (438,595) | 3,047,688 |
| Restricted Surplus | 3,903,346 | 4,814,006 | 7,935,649 |
| Equity in Tangible Capital Assets | 45,980,636 | 41,402,903 | 33,358,686 |

| | <u>2021</u> | <u>2020</u> | <u>2019</u> |
|------------------------|-------------|-------------|-------------|
| Debt Limit Information | | | |
| Debt limit | 11,806,632 | 11,495,036 | 11,488,374 |
| Actual debt | 7,994,728 | 8,468,914 | 8,937,096 |
| Debt servicing limit | 1,967,772 | 1,915,839 | 1,914,729 |
| Actual servicing | 718,582 | 718,582 | 726,206 |
| | | | |
| Education Taxes | 1,771,030 | 1,775,327 | 1,708,801 |

lberta Government

Property Tax Rates Profile

Created on 6/27/2025 12:53:40PM

Municipal Code:

Property Tax Rates (expressed in mills)



Assessment Profile

Created on 6/27/2025 12:54:47PM

| Town of Crossfield | | | Municipal Code: 0079 |
|---|-----------------------------|----------------------------|----------------------|
| | <u>2024</u> | <u>2023</u> | <u>2022</u> |
| Equalized Assessment | | | |
| Residential | \$542,310,904 | \$462,674,746 | \$431,458,525 |
| Farmland | 359,000 | 367,370 | 367,370 |
| Non-residential | 182,766,084 | 181,357,527 | 174,647,997 |
| Non-residential linear | 8,000,270 | 7,676,620 | 7,277,740 |
| Non-residential railway | 0 | 0 | 0 |
| Non-res. co-generating M&E | 0 | 0 | 0 |
| Machinery and equipment | 5,346,620 | 5,409,740 | 5,366,940 |
| Total = | \$738,782,878 | \$657,486,003 | \$619,118,572 |
| Equalized municipal tax rates* | 0 | 0 | 0.0062 |
| * The formula is to divide prior year's Municipal | Property Taxes by current y | vear's Total Equalized Ass | sessment |
| Assessment Statistics | | | |
| Total assessment services cost | \$0 | \$0 | \$0 |
| Number of Asst. Complaints Heard by Assessment Review Board | 0 | 0 | 0 |

| Gover | nment | | Location and History Profi Created on 6/27/2025 12:47:19PM | | |
|---|---|--|--|---|--|
| Town o | of Days | and | | | Municipal Code: 00 |
| Location D | Descriptio | n | View Location Map (url to the pdf loc | ation map) | |
| Twp 45 | Rge 16 | Mer W4 | | Longitude 112°15' | Latitude 52°52' |
| | | | ounty | | |
| Incorporat Municipal | tion Histo Boundary | r y Docume | ounty <u>nt Search</u> (url to search results page o | | April 02 1907 |
| Incorporat Municipal <u>Status</u> : | tion Histo Boundary Tow | r y Docume n | | Effective Date: | April 02, 1907 April 02, 1907 |
| Rural neig Incorporat <u>Municipal</u> <u>Status</u> : <u>Authority</u> : <u>Gazette</u> : | tion Histor Boundary Tow : Ord | r y Docume n | nt Search (url to search results page of an | | • |
| Incorporat Municipal <u>Status</u> : <u>Authority</u> : <u>Gazette</u> : | tion Histo Boundary Tow : Ord Apr | r y Docume n er in Cou 15, 1907 | nt Search (url to search results page of an | Effective Date: | • |
| Incorporat <u>Municipal</u> <u>Status</u> : <u>Authority</u> : | tion Histo Boundary Tow : Ord Apr | r y Docume n er in Cou 15, 1907 cted as th | nt <u>Search</u> (url to search results page o uncil 145/07 ′, p. 4 | Effective Date: | April 02, 1907 |
| Incorporat <u>Municipal</u> <u>Status</u> : <u>Authority</u> : <u>Gazette</u> : Comment | tion Histor Boundary Tow : Ord Apr <u>s</u> : Erec Villa | ry Docume n er in Cou 15, 1907 cted as th | nt <u>Search</u> (url to search results page o uncil 145/07 ′, p. 4 | Effective Date: Authority Date: | April 02, 1907 April 02, 1907 April 23, 1906 April 23, 1906 |
| Incorporat Municipal Status: Authority: Gazette: Comment Status: | tion Histor Boundary Tow : Ord Apr <u>s</u> : Ere Villa : Ord May | ry Docume on er in Cou 15, 1907 cted as th oge er in Cou v 31, 190 | nt <u>Search</u> (url to search results page of incil 145/07 ', p. 4 ne Town of Daysland. | Effective Date: Authority Date: Effective Date: | April 02, 1907 April 23, 1906 |

The Municipal Profiles are a compilation of statistical, financial, and other information about municipalities in the Province of Alberta. The information is based on reports submitted and data made available to Alberta Municipal Affairs as of today. The Ministry is not responsible for the accuracy of the information. Users are encouraged to verify the accuracy of the information contained in the Municipal Profiles before relving on it



Contacts Profile

Created on 6/27/2025 12:49:11PM

Town of Daysland

Web Site: www.daysland.ca

Email: info@daysland.ca

Hours of Operation:

8:30am-4:30pm Mon-Thur, 8:30am-1:00pm Fri

Mayor

Wayne Button Email: wayne.button@daysland.ca

Councillors

Stephen Gay Dianne Roth Gary Longhe

James Robertson

Chief Administrative Officer

Jennifer Hodel Email: cao@daysland.ca

MLA & Constituency

Jackie Lovely, Camrose

The Municipal Profiles are a compilation of statistical, financial, and other information about municipalities in the Province of Alberta. The information is based on reports submitted and data made available to Alberta Municipal Affairs as of today. The Ministry is not responsible for the accuracy of the information. Users are encouraged to verify the accuracy of the information contained in the Municipal Profiles before relying on it

Municipal Code: 0082

PO Box 610 Daysland, AB T0B 1A0 Phone: 780-374-3767 Fax: 780-374-2455



Statistics Profile Created on 6/27/2025 12:50:52PM

Town of Daysland

Municipal Code:0082

Membership in regional services commissions

(None)

| | <u>2021</u> | <u>2020</u> | <u>2019</u> | <u>2018</u> | <u>2017</u> |
|--|-------------|-------------|-------------|-------------|-------------|
| Population | | | 824 | 824 | 824 |
| Total Full-Time Municipal Positions | 8 | 8 | 8 | 8 | 8 |
| Total Area of Municipality (Hectares) | 183.0 | 183.0 | 183.0 | 165.8 | 165.8 |
| Number of Hamlets (Specialized Municipalities & Municipal Districts Only) | | | | | |
| Length of all Open Roads Maintained (Kilometers) | 14.60 | 14.60 | 14.60 | 14.60 | 14.60 |
| Water Mains Length (Kilometers) | 9.21 | 9.21 | 9.21 | 9.21 | 9.21 |
| Wastewater Mains Length (Kilometers) | 10.95 | 10.95 | 10.95 | 10.95 | 10.95 |
| Storm Drainage Mains Length (Kilometers) | | | | | |
| Number of Residences (Summer Villages Only) | | | | | |
| Number of Dwelling Units | 359 | 359 | 359 | 358 | 362 |

herta

Created on 6/27/2025 12:52:44PM

Town of Daysland

<u>2021</u> 2020 <u>2019</u> Assets \$2,981,787 \$1,602,880 \$1,058,186 Cash and Temporary Investments Taxes & Grants in Place of Taxes Receivable 74,369 Current 63,802 63,179 Arrears 123,710 134,899 121,293 0 0 Allowance 420,873 **Receivable From Other Governments** 493,966 371.066 Loans Receivable 0 0 Trade and Other Receivables 217,929 154,046 201,850 **Debt Charges Recoverable** 0 0 Inventories Held for Resale Land 160,089 160,089 118,401 Other 0 0 0 0 Long Term Investments 0 0 Other Current Assets Other Long Term Assets 39,246 39,449 39,038 **Total Financial Assets** \$4,080,529 \$2,575,415 \$1,984,203 Liabilities \$0 \$0 \$0 **Temporary Loans Payable** Payable to Other Governments 0 0 471,816 183,433 192,651 Accounts Payable & Accrued Liabilities **Deposit Liabilities** 0 0 19,184 **Deferred Revenue** 1,300,241 839,184 349,269 Long Term Debt 1,102,338 1,913,017 1,159,229 Other Current Liabilities 0 0 0 Other Long Term Liabilities 0 **Total Liabilities** \$3,685,074 \$2,124,955 \$1,720,333 \$395,455 \$450,460 \$263,870 Net Financial Assets (Net Debt) **Non-Financial Assets Tangible Capital Assets** \$13,722,908 \$11,746,775 \$11,812,045 Inventory for Consumption 0 0 0 0 Prepaid Expenses

Total Non-Financial Assets \$13,722,908 \$11,746,775 \$11,812,045 **Accumulated Surplus** \$14,118,363 \$12,197,235 \$12,075,915

The Municipal Profiles are a compilation of statistical, financial, and other information about municipalities in the Province of Alberta . The information is based on reports submitted and data made available to Alberta Municipal Affairs as of today. The Ministry is not responsible for the accuracy of the information. Users are encouraged to verify the accuracy of the information contained in the Municipal Profiles before relvina on it

Municipal Code: 0082

0

0

0

0

0

0

0

0

0

0

0



Created on 6/27/2025 12:52:44PM

| Town of Daysland | | Mu | unicipal Code: 0082 |
|-----------------------------------|-------------|-------------|---------------------|
| | <u>2021</u> | <u>2020</u> | <u>2019</u> |
| Accumulated Surplus | | | |
| Unrestricted Surplus | 1,032,602 | 656,838 | 469,267 |
| Restricted Surplus | 1,275,870 | 895,960 | 953,832 |
| Equity in Tangible Capital Assets | 11,809,891 | 10,644,437 | 10,652,816 |

| | <u>2021</u> | <u>2020</u> | <u>2019</u> |
|------------------------|-------------|-------------|-------------|
| Debt Limit Information | | | |
| Debt limit | 3,911,913 | 3,558,278 | 3,550,988 |
| Actual debt | 2,315,089 | 1,504,410 | 1,604,843 |
| Debt servicing limit | 651,986 | 593,046 | 591,831 |
| Actual servicing | 224,093 | 178,257 | 171,114 |
| | | | |
| Education Taxes | 187,329 | 191,723 | 225,097 |

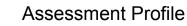
lberta Government

Property Tax Rates Profile

Created on 6/27/2025 12:53:40PM

Municipal Code:

Property Tax Rates (expressed in mills)



1berta

Government

Created on 6/27/2025 12:54:47PM

| Town of Daysland | | Ν | Iunicipal Code: 0082 |
|--|-----------------------------|----------------------------|----------------------|
| | <u>2024</u> | <u>2023</u> | <u>2022</u> |
| Equalized Assessment | | | |
| Residential | \$76,146,833 | \$68,757,117 | \$64,754,495 |
| Farmland | 1,480 | 1,480 | 1,480 |
| Non-residential | 6,240,703 | 5,493,141 | 5,181,465 |
| Non-residential linear | 1,271,430 | 1,161,190 | 1,135,530 |
| Non-residential railway | 0 | 0 | 0 |
| Non-res. co-generating M&E | 0 | 0 | 0 |
| Machinery and equipment | 0 | 0 | 0 |
| Total | \$83,660,446 | \$75,412,928 | \$71,072,970 |
| Equalized municipal tax rates* | 0 | 0 | 0.0121 |
| * The formula is to divide prior year's Municipal F | Property Taxes by current y | ear's Total Equalized Asse | essment |
| Assessment Statistics | | | |
| Total assessment services cost | \$0 | \$0 | \$0 |
| Number of Asst. Complaints Heard by Assessment Review Board | 0 | 0 | 0 |

| Gover | nment | | Location and History Profile Created on 6/27/2025 12:47:19PM | | |
|--|--|--|---|-------------------------|--|
| Town c | of Devoi | n | | | Municipal Code: 00 |
| Location E | Description | ר <u>י</u> | View Location Map (url to the pdf location map) | | |
| Twp | Rge | Mer | Longit | ude | Latitude |
| 50 | 26 | W4 | 113 | 3°44' | 53°22' |
| Incorporat | tion Histor | У | · | | |
| Incorporat | tion Histor | У | ity <u>t Search</u> (url to search results page of Annexation PDF | ='s) | |
| Incorporat Municipal <u>Status</u> : | tion Histor Boundary Tow | y Document | t <u>Search</u> (url to search results page of Annexation PDF <u>Effective D</u> |)ate: | February 24, 1950 |
| <u>Status</u> : <u>Authority</u> : | tion Histor Boundary Tow : Proc | y Document n clamation | <u>t Search</u> (url to search results page of Annexation PDF <u>Effective D</u> Order in Council 183/50 <u>Authority I</u> |)ate: | February 24, 1950 February 24, 1950 |
| Incorporat <u>Municipal</u> <u>Status</u> : <u>Authority</u> : <u>Gazette</u> : | tion Histor Boundary Tow : Proc Feb. | y Document n clamation . 28, 1950 | t <u>Search</u> (url to search results page of Annexation PDF <u>Effective D</u> Order in Council 183/50 <u>Authority I</u> 9, p. 259 |)ate: | • |
| Incorporat Municipal Status: Authority: Gazette: | tion Histor Boundary Tow : Proc Feb. | y Document n clamation . 28, 1950 | <u>t Search</u> (url to search results page of Annexation PDF <u>Effective D</u> Order in Council 183/50 <u>Authority I</u> |)ate: | • |
| Incorporat Municipal <u>Status</u> : | tion Histor Boundary Tow : Proc Feb. | y Document n clamation . 28, 1950 ned as the | t <u>Search</u> (url to search results page of Annexation PDF <u>Effective D</u> Order in Council 183/50 <u>Authority I</u> 9, p. 259 | Date: Date: | • |
| Incorporat <u>Municipal</u> <u>Status</u> : <u>Authority:</u> <u>Gazette</u> : <u>Comment</u> | tion Histor Boundary Tow : Proc Feb. <u>s</u> : Forr Villa | y Document n clamation . 28, 1950 ned as the | t <u>Search</u> (url to search results page of Annexation PDF <u>Effective D</u> Order in Council 183/50 Authority I p. 259 e Town of Devon. <u>Effective D</u> | Date: Date: Date: | February 24, 1950 |
| Incorporat Municipal Status: Authority: Gazette: Comment Status: | tion Histor Boundary Tow : Proc Feb : Forr Se: Forr Villa : Mini | y Document n clamation . 28, 1950 ned as the ge | t <u>Search</u> (url to search results page of Annexation PDF <u>Effective D</u> Order in Council 183/50 9, p. 259 e Town of Devon. <u>Effective D</u> der <u>Authority I</u> | Date: Date: Date: | February 24, 1950 December 31, 1949 |

The Municipal Profiles are a compilation of statistical, financial, and other information about municipalities in the Province of Alberta. The information is based on reports submitted and data made available to Alberta Municipal Affairs as of today. The Ministry is not responsible for the accuracy of the information. Users are encouraged to verify the accuracy of the information contained in the Municipal Profiles before relving on it



Contacts Profile

Created on 6/27/2025 12:49:11PM

Town of Devon

Web Site: <u>www.devon.ca</u> Email: information@devon.ca

Hours of Operation:

8:30am-4:30pm Mon-Fri

Mayor

Jeffrey P. Craddock Email: mayorcraddock@devon.ca

Councillors

Brian Bowles Michael Francis Hanley Gurkirpal Dhanoa Tanya Hugh Benjamin Gronberg Vacant

Chief Administrative Officer

Corey Levasseur Email: clevasseur@devon.ca

MLA & Constituency

Andrew Boitchenko, Drayton Valley-Devon

The Municipal Profiles are a compilation of statistical, financial, and other information about municipalities in the Province of Alberta. The information is based on reports submitted and data made available to Alberta Municipal Affairs as of today. The Ministry is not responsible for the accuracy of the information. Users are encouraged to verify the accuracy of the information contained in the Municipal Profiles before relying on it

Municipal Code: 0086

1 Columbia Avenue West Devon, AB T9G 1A1 **Phone:** 780-987-8300 **Fax:** 780-987-4778



Statistics Profile Created on 6/27/2025 12:50:52PM

Town of Devon

Municipal Code:0086

Membership in regional services commissions

Capital Region Assessment Services Commission

Leduc and District Regional Waste Management Commission

| | <u>2021</u> | <u>2020</u> | <u>2019</u> | <u>2018</u> | <u>2017</u> |
|--|-------------|-------------|-------------|-------------|-------------|
| Population | | | 6,578 | 6,578 | 6,578 |
| Total Full-Time Municipal Positions | 60 | 60 | 60 | 55 | 55 |
| Total Area of Municipality (Hectares) | 1,431.0 | 1,431.0 | 1,431.0 | 1,438.0 | 1,438.0 |
| Number of Hamlets (Specialized Municipalities & Municipal Districts Only) | | | | | |
| Length of all Open Roads Maintained (Kilometers) | 39.00 | 39.00 | 39.00 | 54.00 | 54.00 |
| Water Mains Length (Kilometers) | 40.00 | 39.00 | 39.00 | 45.00 | 45.00 |
| Wastewater Mains Length (Kilometers) | 37.00 | 37.00 | 37.00 | 36.00 | 36.00 |
| Storm Drainage Mains Length (Kilometers) | 24.00 | 24.00 | 24.00 | 24.00 | 24.00 |
| Number of Residences (Summer Villages Only) | | | | | |
| Number of Dwelling Units | 2,630 | 2,630 | 2,630 | 2,622 | 2,622 |

lberta Government

Created on 6/27/2025 12:52:44PM

Town of Devon

| Assets | <u>2021</u> | <u>2020</u> | <u>2019</u> |
|---|----------------|---------------|-------------------------|
| Cash and Temporary Investments | \$10,475,154 | \$11,896,428 | \$10,296,734 |
| Taxes & Grants in Place of Taxes Receivable | ψ10, 470, 104 | φ11,000,420 | ψ10,200,70 4 |
| Current | 138,553 | 587,442 | 121,929 |
| Arrears | 92,352 | 44,175 | 49,496 |
| Allowance | (2,113) | (2,113) | (2,113) |
| Receivable From Other Governments | 705,165 | 1,373,081 | (2,110) |
| Loans Receivable | 87,500 | 0 | 0 |
| Trade and Other Receivables | 2,454,190 | 1,808,078 | 4,016,656 |
| Debt Charges Recoverable | 0 | 108,238 | 0 |
| Inventories Held for Resale | | , | |
| Land | 2,233,085 | 2,233,085 | 2,233,085 |
| Other | 0 | 0 | 0 |
| Long Term Investments | 3,293,947 | 0 | 3,708,675 |
| Other Current Assets | 0 | 1,307,970 | 0 |
| Other Long Term Assets | 0 | 0 | 0 |
| Total Financial Assets | \$19,477,833 | \$19,356,384 | \$20,424,462 |
| Liabilities | | | |
| Temporary Loans Payable | \$0 | \$0 | \$0 |
| Payable to Other Governments | 0 | 0 | 0 |
| Accounts Payable & Accrued Liabilities | 3,154,770 | 3,541,097 | 4,077,797 |
| Deposit Liabilities | 463,907 | 72,050 | 64,637 |
| Deferred Revenue | 7,023,339 | 4,658,076 | 2,779,338 |
| Long Term Debt | 19,249,543 | 15,605,252 | 16,029,018 |
| Other Current Liabilities | 0 | 0 | 0 |
| Other Long Term Liabilities | 55,583 | 59,790 | 63,846 |
| Total Liabilities | \$29,947,142 | \$23,936,265 | \$23,014,636 |
| Net Financial Assets (Net Debt) | \$(10,469,309) | \$(4,579,881) | \$(2,590,174) |
| Non-Financial Assets | | | |
| Tangible Capital Assets | \$100,786,154 | \$95,345,462 | \$93,535,718 |
| Inventory for Consumption | 0 | 0 | 0 |
| Prepaid Expenses | 239,142 | 234,298 | 227,333 |
| Total Non-Financial Assets | \$101,025,296 | \$95,579,760 | \$93,763,051 |
| Accumulated Surplus | \$90,555,987 | \$90,999,879 | \$91,172,877 |

The Municipal Profiles are a compilation of statistical, financial, and other information about municipalities in the Province of Alberta. The information is based on reports submitted and data made available to Alberta Municipal Affairs as of today. The Ministry is not responsible for the accuracy of the information. Users are encouraged to verify the accuracy of the information contained in the Municipal Profiles before reliving on it

Municipal Code: 0086



Created on 6/27/2025 12:52:44PM

| Town of Devon | | Municipal Code: 008 | | |
|-----------------------------------|-------------|---------------------|-------------|--|
| | <u>2021</u> | <u>2020</u> | <u>2019</u> | |
| Accumulated Surplus | | | | |
| Unrestricted Surplus | 3,985,872 | 3,367,233 | 5,361,548 | |
| Restricted Surplus | 5,512,740 | 8,611,290 | 8,699,203 | |
| Equity in Tangible Capital Assets | 81,057,375 | 79,021,356 | 77,112,126 | |

| | <u>2021</u> | <u>2020</u> | <u>2019</u> |
|------------------------|-------------|-------------|-------------|
| Debt Limit Information | | | |
| Debt limit | 25,802,363 | 25,134,672 | 25,359,359 |
| Actual debt | 19,425,126 | 15,900,354 | 16,420,305 |
| Debt servicing limit | 4,300,394 | 4,189,112 | 4,226,560 |
| Actual servicing | 1,116,151 | 906,082 | 906,082 |
| | | | |
| Education Taxes | 2,417,055 | 2,438,516 | 2,418,944 |

lberta Government

Property Tax Rates Profile

Created on 6/27/2025 12:53:40PM

Municipal Code:

Property Tax Rates (expressed in mills)

1berta Government

Assessment Profile

Created on 6/27/2025 12:54:48PM

| Town of Devon | | | Municipal Code: 0086 |
|---|-----------------------------|----------------------------|----------------------|
| | <u>2024</u> | <u>2023</u> | <u>2022</u> |
| Equalized Assessment | | | |
| Residential | \$830,594,512 | \$800,360,812 | \$757,152,625 |
| Farmland | 361,780 | 362,880 | 365,680 |
| Non-residential | 117,401,484 | 108,638,929 | 109,134,519 |
| Non-residential linear | 13,527,520 | 12,336,070 | 12,973,000 |
| Non-residential railway | 0 | 0 | 0 |
| Non-res. co-generating M&E | 0 | 0 | 0 |
| Machinery and equipment | 312,340 | 300,250 | 297,160 |
| Total = | \$962,197,636 | \$921,998,941 | \$879,922,984 |
| Equalized municipal tax rates* | 0 | 0 | 0.0067 |
| * The formula is to divide prior year's Municipal | Property Taxes by current y | vear's Total Equalized Ass | essment |
| Assessment Statistics | | | |
| Total assessment services cost | \$0 | \$0 | \$0 |
| Number of Asst. Complaints Heard by Assessment Review Board | 0 | 0 | 0 |

| Governme | ent | Location and History F Created on 6/27/2025 12:47 | | |
|--|------------------------|---|--|---|
| Town of E | Diamond | Valley | | Municipal Code: 7662 |
| Location Des | cription | View Location Map (url to the p | odf location map) | |
| Twp R | ge Me W | | Longitude 。' | Latitude |
| Rural neighbo | History | | | |
| | | n <u>ent Search</u> (url to search results p | - | |
| <u>Status</u> : <u>Authority</u> : <u>Gazette</u> : <u>Comments</u> : | page no 4 Town of D | Council O.C. 156/2022 35- June 15,2022 iamond Valley formed by the amalg of Turner Valley. | <u>Effective Date</u> : <u>Authority Date</u> : gamation of the Town of Black Di | January 01, 2023 May 25, 2022 amond and |



Contacts Profile

Created on 6/27/2025 12:49:12PM

Town of Diamond Valley

Web Site: www.diamondvalley.town Email: info@diamondvalley.town

Hours of Operation:

8:00am-4:30pm Mon-Thurs

Mavor

Barry Crane Email: mayor@diamondvalley.town

Councillors

Jonathan Gordon Hazel Martin

Cindy Marie Holladay Heather Thomson

Brendan Kelly Vacant

Chief Administrative Officer

Adam Davey Email: cao@diamondvalley.town

MLA & Constituency

Honourable R.J. Sigurdson, Highwood

The Municipal Profiles are a compilation of statistical, financial, and other information about municipalities in the Province of Alberta . The information is based on reports submitted and data made available to Alberta Municipal Affairs as of today. The Ministry is not responsible for the accuracy of the information. Users are encouraged to verify the accuracy of the information contained in the Municipal Profiles before relvina on it 1

Municipal Code: 7662

Box 10 Black Diamond, AB T0L 0H0 Phone: 403-933-4348 Fax:



Statistics Profile Created on 6/27/2025 12:50:52PM

Municipal Code:

Membership in regional services commissions

Population

Total Full-Time Municipal Positions

Total Area of Municipality (Hectares)

Number of Hamlets (Specialized Municipalities & Municipal Districts Only)

Length of all Open Roads Maintained (Kilometers)

Water Mains Length (Kilometers)

Wastewater Mains Length (Kilometers)

Storm Drainage Mains Length (Kilometers)

Number of Residences (Summer Villages Only)

Number of Dwelling Units

7662: DIAMOND VALLEY

No Financial data available for 2009 and later

lberta Government

Property Tax Rates Profile

Created on 6/27/2025 12:53:40PM

Municipal Code:

Property Tax Rates (expressed in mills)

lberta Government

Assessment Profile

Created on 6/27/2025 12:54:48PM

Town of Diamond Valley

Municipal Code: 7662

| | | <u>2024</u> |
|----------------------------|-------|---------------|
| Equalized Assessment | | |
| Residential | | \$862,419,147 |
| Farmland | | 202,100 |
| Non-residential | | 74,942,729 |
| Non-residential linear | | 9,195,660 |
| Non-residential railway | | 0 |
| Non-res. co-generating M&E | | 0 |
| Machinery and equipment | | 2,633,620 |
| | Total | \$949,393,256 |

| Equalized municipal tax rates* | 0 | |
|--------------------------------|---|--|
|--------------------------------|---|--|

* The formula is to divide prior year's Municipal Property Taxes by current year's Total Equalized Assessment

Assessment Statistics

| Total assessment services cost | \$0 |
|--|-----|
| Number of Asst. Complaints Heard by Assessment Review Board | 0 |

| Govern | Man tent | | ocation and History F reated on 6/27/2025 12:47: | | |
|---|---|--|--|---|--|
| Town o | f Didsb | ury | | | Municipal Code: 00 |
| Location D | escriptio | ח <u>∨</u> | iew Location Map (url to the p | odf location map) | |
| Twp 31 | Rge 1 | Mer W5 | | Longitude 114°8' | Latitude 51°40' |
| | | | w County | | |
| Incorporati | ion Histor Boundary | 'y Document : | w County <u>Search</u> (url to search results p | bage of Annexation PDF's) | |
| Incorporati Municipal E <u>Status</u> : | i on Histor Boundary Tow | y Document : n | Search (url to search results p | Effective Date: | September 27, 1906 |
| <u>Status</u> : <u>Authority</u> : | i on Histor Boundary Tow Orde | y Document : n er in Counc | Search (url to search results p | | September 27, 1906 September 26, 1906 |
| Incorporati Municipal E <u>Status</u> : <u>Authority</u> : <u>Gazette</u> : | ion Histor Boundary Tow Orde Oct | y Document n er in Counc 15, 1906, p | Search (url to search results p sil 549/06 5. 5 | Effective Date: | • |
| Incorporati Municipal E <u>Status</u> : <u>Authority</u> : <u>Gazette</u> : | ion Histor Boundary Tow Orde Oct | y Document n er in Counc 15, 1906, p | Search (url to search results p | Effective Date: | • |
| Incorporati Municipal E <u>Status</u> : | ion Histor Boundary Tow Orde Oct | y Document n er in Counc 15, 1906, p cted as the | Search (url to search results p sil 549/06 5. 5 | Effective Date: | • |
| Incorporati <u>Municipal E</u> <u>Status</u> : <u>Authority</u> : <u>Gazette</u> : <u>Comments</u> | ion Histor Boundary Tow Orde Oct E: Erec Villa | y Document n er in Counc 15, 1906, p cted as the | Search (url to search results p sil 549/06 5. 5 Town of Didsbury. | <u>Effective Date</u> : <u>Authority Date</u> : | September 26, 1906 |
| Incorporati Municipal E Status: Authority: Gazette: Comments Status: | ion Histor Boundary Tow Orde Oct <u>s</u> : Erec Villa Orde Jan | y Document i n er in Counc 15, 1906, p cted as the ge er in Counc 31, 1902, p | Search (url to search results p il 549/06 5. 5 Town of Didsbury. | Effective Date: Authority Date: Effective Date: | September 26, 1906 December 24, 1901 |

The Municipal Profiles are a compilation of statistical, financial, and other information about municipalities in the Province of Alberta. The information is based on reports submitted and data made available to Alberta Municipal Affairs as of today. The Ministry is not responsible for the accuracy of the information. Users are encouraged to verify the accuracy of the information contained in the Municipal Profiles before relving on it



Contacts Profile

Created on 6/27/2025 12:49:12PM

Town of Didsbury

Municipal Code: 0088

Fax: 403-335-9794

Didsbury, AB T0M 0W0 Phone: 403-335-3391

PO Box 790

Web Site: <u>www.didsbury.ca</u> Email: inquiries@didsbury.ca

Hours of Operation:

8:30am-4:30pm Mon-Fri

Mayor Rhonda Hunter Email: rhunter@didsbury.ca

Councillors

John Baswick Vacant Curt Engel Vacant Dorothy Moore Bill Windsor

Interim Chief Administrative Officer

Amanda Riley Email: ariley@didsbury.ca

MLA & Constituency

Honourable Nathan Cooper, Olds-Didsbury-Three Hills



Statistics Profile Created on 6/27/2025 12:50:52PM

Town of Didsbury

Municipal Code:0088

Membership in regional services commissions

Mountain View Regional Waste Management Commission Mountain View Regional Water Services Commission

| | <u>2021</u> | <u>2020</u> | <u>2019</u> | <u>2018</u> | <u>2017</u> |
|--|-------------|-------------|-------------|-------------|-------------|
| Population | | | 5,268 | 5,268 | 5,268 |
| Total Full-Time Municipal Positions | 43 | 40 | 40 | 40 | 45 |
| Total Area of Municipality (Hectares) | 1,536.0 | 1,536.0 | 1,536.0 | 1,537.0 | 1,537.0 |
| Number of Hamlets (Specialized Municipalities & Municipal Districts Only) | | | | | |
| Length of all Open Roads Maintained (Kilometers) | 73.20 | 73.20 | 73.20 | 73.20 | 73.20 |
| Water Mains Length (Kilometers) | 47.00 | 47.00 | 47.00 | 47.00 | 47.00 |
| Wastewater Mains Length (Kilometers) | 35.90 | 35.90 | 35.90 | 35.90 | 35.90 |
| Storm Drainage Mains Length (Kilometers) | 11.40 | 10.80 | 10.00 | 10.00 | 10.00 |
| Number of Residences (Summer Villages Only) | | | | | |
| Number of Dwelling Units | 2,064 | 2,052 | 2,054 | 2,053 | 2,030 |

hosta 🛛

Created on 6/27/2025 12:52:44PM

Town of Didsbury

<u>2021</u> 2020 <u>2019</u> Assets \$8,271,775 \$5,730,689 \$7,297,096 Cash and Temporary Investments Taxes & Grants in Place of Taxes Receivable Current 283,718 317,619 265.635 Arrears 67,120 146,698 77,239 0 0 0 Allowance 0 0 0 **Receivable From Other Governments** 284,504 277,123 0 Loans Receivable Trade and Other Receivables 2,824,109 1,429,484 1,904,450 **Debt Charges Recoverable** 0 0 0 Inventories Held for Resale Land 1,508,958 1,508,958 1,508,958 Other 0 0 0 0 0 0 Long Term Investments 0 0 0 Other Current Assets 0 0 0 Other Long Term Assets **Total Financial Assets** \$13,240,184 \$10,976,978 \$9,486,971 Liabilities \$0 \$0 \$0 **Temporary Loans Payable** Payable to Other Governments 0 0 0 901,602 877,730 567,464 Accounts Payable & Accrued Liabilities **Deposit Liabilities** 37,624 32,001 13,428 **Deferred Revenue** 3,934,661 2,477,397 2,295,194 Long Term Debt 3,196,289 3,790,458 4,354,769 Other Current Liabilities 0 699,189 0 0 0 Other Long Term Liabilities 0 **Total Liabilities** \$8,070,176 \$7,876,775 \$7,230,855 \$5,170,008 \$3,100,203 \$2,256,116 Net Financial Assets (Net Debt) **Non-Financial Assets Tangible Capital Assets** \$62,385,630 \$62,543,357 \$61,426,990 Inventory for Consumption 52,593 53,322 71,581 Prepaid Expenses 31,297 547,406 241,686 **Total Non-Financial Assets** \$62,469,520 \$63,144,085 \$61,740,257 **Accumulated Surplus** \$66,244,288 \$63,996,373 \$67,639,528

The Municipal Profiles are a compilation of statistical, financial, and other information about municipalities in the Province of Alberta. The information is based on reports submitted and data made available to Alberta Municipal Affairs as of today. The Ministry is not responsible for the accuracy of the information. Users are encouraged to verify the accuracy of the information contained in the Municipal Profiles before relving on it

Municipal Code: 0088



Created on 6/27/2025 12:52:44PM

| Town of Didsbury | | Μι | inicipal Code: 0088 |
|-----------------------------------|-------------|-------------|---------------------|
| | <u>2021</u> | <u>2020</u> | <u>2019</u> |
| Accumulated Surplus | | | |
| Unrestricted Surplus | 3,739,951 | 2,326,280 | 2,176,757 |
| Restricted Surplus | 4,710,236 | 5,165,109 | 4,747,395 |
| Equity in Tangible Capital Assets | 59,189,341 | 58,752,899 | 57,072,221 |

| | <u>2021</u> | <u>2020</u> | <u>2019</u> |
|------------------------|-------------|-------------|-------------|
| Debt Limit Information | | | |
| Debt limit | 17,958,813 | 17,264,567 | 17,543,349 |
| Actual debt | 3,196,289 | 3,790,458 | 4,354,769 |
| Debt servicing limit | 2,993,136 | 2,877,428 | 2,923,892 |
| Actual servicing | 646,431 | 599,066 | 736,805 |
| | | | |
| Education Taxes | 1,542,415 | 1,556,874 | 1,603,776 |

lberta Government

Property Tax Rates Profile

Created on 6/27/2025 12:53:41PM

Municipal Code:

Property Tax Rates (expressed in mills)

1berta Government

Assessment Profile

Created on 6/27/2025 12:54:48PM

| Town of Didsbury | | | Municipal Code: 0088 |
|---|-----------------------------|----------------------------|----------------------|
| | <u>2024</u> | <u>2023</u> | <u>2022</u> |
| Equalized Assessment | | | |
| Residential | \$593,629,505 | \$541,011,382 | \$480,229,607 |
| Farmland | 533,520 | 533,520 | 533,520 |
| Non-residential | 73,366,071 | 69,824,227 | 61,157,408 |
| Non-residential linear | 8,452,080 | 8,116,870 | 7,809,880 |
| Non-residential railway | 0 | 0 | 0 |
| Non-res. co-generating M&E | 0 | 0 | 0 |
| Machinery and equipment | 178,650 | 168,180 | 213,550 |
| Total = | \$676,159,826 | \$619,654,179 | \$549,943,965 |
| Equalized municipal tax rates* | 0 | 0 | 0.0086 |
| * The formula is to divide prior year's Municipal | Property Taxes by current y | vear's Total Equalized Ass | essment |
| Assessment Statistics | | | |
| Total assessment services cost | \$0 | \$0 | \$0 |
| Number of Asst. Complaints Heard by Assessment Review Board | 0 | 0 | 0 |

| Governn | ient | | | |
|--|---|---|---|---|
| Town of | Drayton V | /alley | | Municipal Code: 00 |
| Location De | scription | View Location Map (url to the pdf loc | cation map) | |
| 49 | Rge M 7 W Dour: Brazeau | /5 | Longitude 114°59' | Latitude 53°13' |
| ncorporatio | n History | | | |
| Municipal Bo | - | <u>ment Search</u> (url to search results page o | of Annexation PDF's) <u>Effective Date</u> : | February 01, 1957 |
| - | Town Town Order in C Mar 30, 19 Establishe | ment Search <i>(url to search results page o</i> Council 403/57 957, p. 524 ed as the Town of Drayton Valley. The N ed as a town to be known as the Town of | <u>Effective Date</u> : <u>Authority Date</u> : lew Town of Drayton Valle | February 01, 1957 March 11, 1957 ey was |
| <u>Municipal Bo</u> <u>Status</u> : <u>Authority</u> : <u>Gazette</u> : | Town Order in C Mar 30, 19 Establishe establishe Town Order in C May 31, 1 | Council 403/57 957, p. 524 ed as the Town of Drayton Valley. The N | <u>Effective Date</u> : <u>Authority Date</u> : lew Town of Drayton Valle | March 11, 1957 |

The Municipal Profiles are a compilation of statistical, financial, and other information about municipalities in the Province of Alberta. The information is based on reports submitted and data made available to Alberta Municipal Affairs as of today. The Ministry is not responsible for the accuracy of the information. Users are encouraged to verify the accuracy of the information contained in the Municipal Profiles before relving on it



Contacts Profile

Created on 6/27/2025 12:49:12PM

Town of Drayton Valley

Web Site: www.draytonvalley.ca Email: info@draytonvalley.ca

Hours of Operation:

8:00am-5:00pm Mon-Fri

Mavor

Nancy Dodds Email: mayor@draytonvalley.ca

Councillors

Colin Clarke Tom McGee

Rick Evans Monika Sherriffs Amila Gammana Vacant

Chief Administrative Officer

Jocelyn Whaley Email: jwhaley@draytonvalley.ca

MLA & Constituency

Andrew Boitchenko, Drayton Valley-Devon

The Municipal Profiles are a compilation of statistical, financial, and other information about municipalities in the Province of Alberta . The information is based on reports submitted and data made available to Alberta Municipal Affairs as of today. The Ministry is not responsible for the accuracy of the information. Users are encouraged to verify the accuracy of the information contained in the Municipal Profiles before relvina on it 1

Municipal Code: 0091

PO Box 6837 Drayton Valley, AB T7A 1A1 Phone: 780-514-2202 Fax: 780-542-5753



Statistics Profile Created on 6/27/2025 12:50:53PM

Town of Drayton Valley

Municipal Code:0091

Membership in regional services commissions

(None)

| | <u>2021</u> | <u>2020</u> | <u>2019</u> | <u>2018</u> | <u>2017</u> |
|--|-------------|-------------|-------------|-------------|-------------|
| Population | | | 7,235 | 7,235 | 7,235 |
| Total Full-Time Municipal Positions | 88 | 124 | 124 | 102 | 100 |
| Total Area of Municipality (Hectares) | 3,150.0 | 3,150.0 | 3,150.0 | 3,154.0 | 3,154.0 |
| Number of Hamlets (Specialized Municipalities & Municipal Districts Only) | | | | | |
| Length of all Open Roads Maintained (Kilometers) | 94.39 | 94.39 | 94.39 | 94.39 | 94.39 |
| Water Mains Length (Kilometers) | 83.21 | 83.21 | 83.21 | 83.21 | 83.21 |
| Wastewater Mains Length (Kilometers) | 87.94 | 87.94 | 87.94 | 87.94 | 87.94 |
| Storm Drainage Mains Length (Kilometers) | 19.27 | 19.27 | 19.27 | 19.27 | 19.27 |
| Number of Residences (Summer Villages Only) | | | | | |
| Number of Dwelling Units | 2,911 | 2,911 | 2,911 | 2,703 | 2,703 |



Created on 6/27/2025 12:52:44PM

Town of Drayton Valley

Municipal Code: 0091

| Accesto | <u>2021</u> | <u>2020</u> | <u>2019</u> |
|---|---------------|---------------|---------------|
| Assets | \$20,603,899 | \$11,039,743 | \$22,548,696 |
| Cash and Temporary Investments Taxes & Grants in Place of Taxes Receivable | φ20,003,099 | φ11,059,745 | \$22,540,090 |
| | (58,635) | (22,122) | 184,761 |
| Current Arrears | 416,023 | 1,064,856 | 602,669 |
| Allowance | (71,481) | (657,275) | (619,766) |
| Receivable From Other Governments | 325,859 | 747,326 | 3,378,502 |
| Loans Receivable | 020,000 | 0 | 0,070,002 |
| Trade and Other Receivables | 7,245,777 | 8,007,700 | 1,941,230 |
| Debt Charges Recoverable | 0 | 0 | 0 |
| Inventories Held for Resale | 0 | Ũ | Ū |
| Land | 286,274 | 286,274 | 286,274 |
| Other | 0 | 0 | 0 |
| Long Term Investments | 0 | 0 | 0 |
| Other Current Assets | 0 | 0 | 0 |
| Other Long Term Assets | 0 | 0 | 0 |
| Total Financial Assets | \$28,747,716 | \$20,466,502 | \$28,322,366 |
| Liabilities | | | . , , |
| Temporary Loans Payable | \$0 | \$0 | \$0 |
| Payable to Other Governments | 0 | 0 | 740,495 |
| Accounts Payable & Accrued Liabilities | 4,203,873 | 3,028,971 | 4,042,890 |
| Deposit Liabilities | 324,376 | 313,268 | 310,764 |
| Deferred Revenue | 6,794,226 | 3,649,226 | 5,174,450 |
| Long Term Debt | 15,929,481 | 11,222,916 | 12,500,418 |
| Other Current Liabilities | 0 | 0 | 0 |
| Other Long Term Liabilities | 3,870,000 | 3,650,000 | 3,300,000 |
| Total Liabilities | \$31,121,956 | \$21,864,381 | \$26,069,017 |
| Net Financial Assets (Net Debt) | \$(2,374,240) | \$(1,397,879) | \$2,253,349 |
| Non-Financial Assets | | | |
| Tangible Capital Assets | \$131,125,683 | \$125,569,362 | \$120,846,948 |
| Inventory for Consumption | 158,118 | 88,651 | 125,965 |
| Prepaid Expenses | 57,054 | 37,561 | 27,218 |
| Total Non-Financial Assets | \$131,340,855 | \$125,695,574 | \$121,000,131 |
| Accumulated Surplus | \$128,966,615 | \$124,297,695 | \$123,253,480 |



Created on 6/27/2025 12:52:44PM

| Town of Drayton Valley | | Ν | lunicipal Code: 0091 |
|-----------------------------------|-------------|-------------|----------------------|
| Accumulated Surplus | <u>2021</u> | <u>2020</u> | <u>2019</u> |
| Unrestricted Surplus | 1,614,772 | 1,036,474 | 5,252,991 |
| Restricted Surplus | 12,155,641 | 8,914,776 | 9,653,959 |
| Equity in Tangible Capital Assets | 115,196,202 | 114,346,445 | 108,346,530 |

| | <u>2021</u> | <u>2020</u> | <u>2019</u> |
|------------------------|-------------|-------------|-------------|
| Debt Limit Information | | | |
| Debt limit | 37,385,859 | 36,274,122 | 39,830,123 |
| Actual debt | 15,929,481 | 11,222,916 | 12,500,418 |
| Debt servicing limit | 6,230,977 | 6,045,687 | 6,638,354 |
| Actual servicing | 2,067,390 | 1,740,020 | 1,755,381 |
| | | | |
| Education Taxes | 3,644,200 | 3,762,646 | 3,843,207 |

lberta Government

Property Tax Rates Profile

Created on 6/27/2025 12:53:41PM

Municipal Code:

Property Tax Rates (expressed in mills)



1berta

Government

Created on 6/27/2025 12:54:48PM

| Town of Drayton Valley | | | Municipal Code: 0091 |
|---|---------------------------|---------------------------|----------------------|
| | <u>2024</u> | <u>2023</u> | <u>2022</u> |
| Equalized Assessment | | | |
| Residential | \$693,023,203 | \$688,815,323 | \$686,840,442 |
| Farmland | 383,590 | 384,890 | 385,550 |
| Non-residential | 414,367,534 | 406,758,119 | 424,407,041 |
| Non-residential linear | 41,552,510 | 38,233,300 | 38,405,230 |
| Non-residential railway | 0 | 0 | 0 |
| Non-res. co-generating M&E | 0 | 0 | 0 |
| Machinery and equipment | 35,868,130 | 34,987,110 | 34,968,100 |
| Total = | \$1,185,194,967 | \$1,169,178,742 | \$1,185,006,363 |
| Equalized municipal tax rates* | 0 | 0 | 0.0090 |
| • • • • • • • • • • • • • • • • • • • | Property Taxes by current | year's Total Equalized As | sessment |
| Assessment Statistics | | | |
| Total assessment services cost | \$0 | \$0 | \$0 |
| Number of Asst. Complaints Heard by Assessment Review Board | 0 | 0 | 0 |

| - | . | | | |
|---|---|--|--|--|
| Town of [| Jrumnelle | 2r | | Municipal Code: 05 |
| Location Des | cription | View Location Map (url to the pdf locati | ion map) | |
| | g e Me 20 W4 | | Longitude 112°42' | Latitude 51°28' |
| Rural neighb | our: Town of | Drumheller | | |
| ncorporatior | History | | | |
| Municipal Bou | Indary Docum | nent Search (url to search results page of a | Annexation PDF's) | |
| <u>Status</u> : Authority: | Town Order in C | ouncil 414/97 | <u>Effective Date</u> : <u>Authority Date</u> : | January 01, 1998 September 24, 1997 |
| <u>Gazette</u> : <u>Comments</u> : | Amalgama | 97, p. 2114 ated The City of Drumheller and The Munic n having the name "Town of Drumheller." | ipal District of Badland | s No. 7 to |
| | . | | Effective Date: | April 03, 1930 |
| | City | | | |
| <u>Authority</u> : <u>Gazette</u> : | Statutes of No Gazette | ed into the City of Drumheller by an Act co | Authority Date: | |
| <u>Authority</u> : <u>Gazette</u> : Comments: | Statutes of No Gazette Incorporate | e ed into the City of Drumheller by an Act co | Authority Date: | of the City of |
| <u>Authority</u> : <u>Gazette</u> : <u>Comments</u> : <u>Status</u> : <u>Authority</u> : <u>Gazette</u> : | Statutes of No Gazette Incorporate Drumhelle Town Proclamati Mar 15, 19 | e ed into the City of Drumheller by an Act co r. ion Order in Council 265/16 | Authority Date: | April 03, 1930 of the City of March 02, 1916 March 06, 1916 |
| <u>Status</u> : <u>Authority</u> : <u>Gazette</u> : <u>Comments</u> : <u>Status</u> : <u>Authority</u> : <u>Gazette</u> : <u>Comments</u> : <u>Status</u> : | Statutes of No Gazette Incorporate Drumhelle Town Proclamati Mar 15, 19 | e ed into the City of Drumheller by an Act co r. ion Order in Council 265/16 016, p. 113 | Authority Date: | of the City of March 02, 1916 |

The Municipal Profiles are a compilation of statistical, financial, and other information about municipalities in the Province of Alberta. The information is based on reports submitted and data made available to Alberta Municipal Affairs as of today. The Ministry is not responsible for the accuracy of the information. Users are encouraged to verify the accuracy of the information contained in the Municipal Profiles before relving on it



Contacts Profile

Created on 6/27/2025 12:49:13PM

Town of Drumheller

Web Site: <u>www.drumheller.ca</u> Email: cao@drumheller.ca

Hours of Operation:

8:00am-4:30pm Mon-Fri

Mayor

Heather Joanne Colberg Email: mayor@drumheller.ca

Councillors

Patrick Kolafa Crystal Sereda Tony Lacher Vacant Stephanie Price Tom Zariski

Chief Administrative Officer

Darryl Drohomerski Email: cao@drumheller.ca Darryl Drohomerski Email: ddrohomerski@drumheller.ca

The Municipal Profiles are a compilation of statistical, financial, and other information about municipalities in the Province of Alberta. The information is based on reports submitted and data made available to Alberta Municipal Affairs as of today. The Ministry is not responsible for the accuracy of the information. Users are encouraged to verify the accuracy of the information contained in the Municipal Profiles before relying on it

Municipal Code: 0532

224 Centre Street Drumheller, AB T0J 0Y4 Phone: 403-823-1312 Fax: 403-823-7739



Contacts Profile

Created on 6/27/2025 12:49:13PM

MLA & Constituency

Honourable Nate Horner, Drumheller-Stettler



Statistics Profile Created on 6/27/2025 12:50:53PM

Town of Drumheller

Municipal Code:0532

Membership in regional services commissions

(None)

| | <u>2021</u> | <u>2020</u> | <u>2019</u> | <u>2018</u> | <u>2017</u> |
|--|-------------|-------------|-------------|-------------|-------------|
| Population | | | 7,982 | 7,982 | 7,982 |
| Total Full-Time Municipal Positions | 65 | 60 | 62 | 60 | 60 |
| Total Area of Municipality (Hectares) | 11,120.0 | 11,120.0 | 11,120.0 | 11,253.0 | 11,253.0 |
| Number of Hamlets (Specialized Municipalities & Municipal Districts Only) | | | | | |
| Length of all Open Roads Maintained (Kilometers) | 94.78 | 142.93 | 142.93 | 142.93 | 142.93 |
| Water Mains Length (Kilometers) | 128.51 | 121.95 | 121.95 | 121.95 | 121.95 |
| Wastewater Mains Length (Kilometers) | 81.62 | 85.80 | 85.80 | 85.80 | 85.80 |
| Storm Drainage Mains Length (Kilometers) | 28.18 | 28.41 | 28.41 | 28.41 | 28.41 |
| Number of Residences (Summer Villages Only) | | | | | |
| Number of Dwelling Units | 3,487 | 3,487 | 3,500 | 3,498 | 3,397 |



Created on 6/27/2025 12:52:45PM

Town of Drumheller

2021 2020 <u>2019</u> Assets \$48,898,419 \$47,786,813 \$5,462,817 Cash and Temporary Investments Taxes & Grants in Place of Taxes Receivable Current 422,943 600,709 571,289 Arrears 857.320 966,556 972,511 (440, 332)(518, 223)(424, 225)Allowance **Receivable From Other Governments** 3,476,545 2,228,447 2,876,155 Loans Receivable 0 0 0 Trade and Other Receivables 2,781,648 1,556,906 1,296,467 **Debt Charges Recoverable** 0 0 0 Inventories Held for Resale Land 2,192,985 1,796,945 1,860,514 Other 0 0 0 0 0 27,562,526 Long Term Investments 201,250 76,959 94,612 Other Current Assets Other Long Term Assets 0 0 0 **Total Financial Assets** \$54,495,112 \$40,272,666 \$58,390,778 Liabilities \$0 \$0 \$0 **Temporary Loans Payable** Payable to Other Governments 0 0 0 4,468,985 2,259,307 2,680,280 Accounts Payable & Accrued Liabilities **Deposit Liabilities** 0 0 0 **Deferred Revenue** 23,992,382 24,315,898 11,308,677 Long Term Debt 7,097,616 7.822.678 8,521,612 Other Current Liabilities 0 0 0 560,701 510,540 484,601 Other Long Term Liabilities **Total Liabilities** \$36,119,684 \$34,908,423 \$22,995,170 \$22,271,094 \$19,586,689 \$17,277,496 Net Financial Assets (Net Debt) **Non-Financial Assets** \$150,973,353 \$146,542,862 \$140,495,217 **Tangible Capital Assets** Inventory for Consumption 1,130,798 924,442 594,652 Prepaid Expenses 259,370 249,084 290,580 **Total Non-Financial Assets** \$152,363,521 \$147,716,388 \$141,380,449 **Accumulated Surplus** \$174,634,615 \$167,303,077 \$158,657,945

The Municipal Profiles are a compilation of statistical, financial, and other information about municipalities in the Province of Alberta. The information is based on reports submitted and data made available to Alberta Municipal Affairs as of today. The Ministry is not responsible for the accuracy of the information. Users are encouraged to verify the accuracy of the information contained in the Municipal Profiles before relving on it

Municipal Code: 0532



Created on 6/27/2025 12:52:45PM

| Town of Drumheller | | Μ | lunicipal Code: 0532 |
|-----------------------------------|-------------|-------------|----------------------|
| | <u>2021</u> | <u>2020</u> | <u>2019</u> |
| Accumulated Surplus | | | |
| Unrestricted Surplus | 477,059 | (14,280) | 420,798 |
| Restricted Surplus | 30,281,819 | 28,597,173 | 26,263,542 |
| Equity in Tangible Capital Assets | 143,875,737 | 138,720,184 | 131,973,605 |

| | <u>2021</u> | <u>2020</u> | <u>2019</u> |
|------------------------|-------------|-------------|-------------|
| Debt Limit Information | | | |
| Debt limit | 32,036,352 | 30,901,224 | 30,248,757 |
| Actual debt | 7,097,616 | 7,822,678 | 8,521,612 |
| Debt servicing limit | 5,339,392 | 5,150,204 | 5,041,460 |
| Actual servicing | 1,051,973 | 1,057,423 | 1,023,679 |
| | | | |
| Education Taxes | 2,661,874 | 2,678,614 | 2,719,521 |

lberta Government

Property Tax Rates Profile

Created on 6/27/2025 12:53:41PM

Municipal Code:

Property Tax Rates (expressed in mills)



Assessment Profile

Created on 6/27/2025 12:54:49PM

| Town of Drumheller | | | Municipal Code: 0532 |
|---|---------------------------|----------------------------|----------------------|
| | <u>2024</u> | <u>2023</u> | <u>2022</u> |
| Equalized Assessment | | | |
| Residential | \$707,225,566 | \$671,906,674 | \$662,741,421 |
| Farmland | 1,412,000 | 1,402,000 | 1,401,540 |
| Non-residential | 200,409,647 | 191,748,115 | 200,316,759 |
| Non-residential linear | 33,004,760 | 31,670,960 | 30,851,250 |
| Non-residential railway | 0 | 0 | 0 |
| Non-res. co-generating M&E | 0 | 0 | 0 |
| Machinery and equipment | 2,668,790 | 2,615,950 | 2,815,280 |
| Total = | \$944,720,763 | \$899,343,699 | \$898,126,250 |
| Equalized municipal tax rates* | 0 | 0 | 0.0100 |
| • • * The formula is to divide prior year's Municipal | Property Taxes by current | year's Total Equalized Ass | essment |
| Assessment Statistics | | | |
| Total assessment services cost | \$0 | \$0 | \$0 |
| Number of Asst. Complaints Heard by Assessment Review Board | 0 | 0 | 0 |

| Ab | ernment | | Location and History Profile Created on 6/27/2025 12:47:21PM | |
|---|--|---|--|------------------------------------|
| Town | of Eckvi | lle | | Municipal Code: 0 |
| Location | Description | ı | View Location Map (url to the pdf location map) | |
| Twp | Rge | Mer | Longitude | Latitude |
| 39 | 3 | W5 | 114°22' | 52°21' |
| Incorpora | ighbour: La | у | | |
| Incorpora | ation Histor | у | County ont Search (url to search results page of Annexation PDF's) | |
| Incorpora | ation Histor | 'y Docume | | July 01, 1966 |
| Incorpora <u>Municipa</u> <u>Status</u> : Authority | ation Histor <u>I Boundary</u> Tow <u>y</u> : Ord | y Docume n er in Cou | ent Search (url to search results page of Annexation PDF's) <u>Effective Date</u> : uncil 1268/66 <u>Authority Date</u> : | • |
| Incorpora <u>Municipa</u> <u>Status</u> : <u>Authority</u> <u>Gazette</u> : | ation Histor al Boundary Tow <u>y</u> : Orda July | y Docume n er in Cou 30, 196 | ant Search (url to search results page of Annexation PDF's) <u>Effective Date</u> : uncil 1268/66 <u>Authority Date</u> : 6, p. 1349 | • |
| Incorpora <u>Municipa</u> <u>Status</u> : | ation Histor al Boundary Tow <u>y</u> : Orda July | y Docume n er in Cou 30, 196 | ent Search (url to search results page of Annexation PDF's) <u>Effective Date</u> : uncil 1268/66 <u>Authority Date</u> : | • |
| Incorpora <u>Municipa</u> <u>Status</u> : <u>Authority</u> <u>Gazette</u> : | ation Histor al Boundary Tow <u>y</u> : Orda July | y Docume n er in Cou 30, 196 ned as t | ant Search (url to search results page of Annexation PDF's) <u>Effective Date</u> : uncil 1268/66 <u>Authority Date</u> : 6, p. 1349 | • |
| Incorpora <u>Municipa</u> <u>Status</u> : <u>Authority</u> <u>Gazette</u> : <u>Commen</u> | ation Histor al Boundary Tow Y: Orde July <u>nts</u> : Forr Villa | y Docume n er in Cou 30, 196 ned as t | ent Search (url to search results page of Annexation PDF's) uncil 1268/66 6, p. 1349 he Town of Eckville. <u>Effective Date</u> : <u>Effective Date</u> : | July 13, 1966 November 03, 1921 |
| Incorpora <u>Municipa</u> <u>Status</u> : <u>Authority</u> <u>Gazette</u> : <u>Commen</u> <u>Status</u> : | ation Histor <u>Al Boundary</u> Tow <u>y</u> : Orda July <u>nts</u> : Forr Villa <u>y</u> : Mini Nov | y Docume n er in Cou 30, 196 ned as t ned as t ge sterial C 15, 192 | ent Search (url to search results page of Annexation PDF's) uncil 1268/66 6, p. 1349 he Town of Eckville. <u>Effective Date</u> : <u>Effective Date</u> : | July 13, 1966 November 03, 1921 |



Contacts Profile

Created on 6/27/2025 12:49:13PM

Town of Eckville

Web Site: www.eckville.com

Email: info@eckville.com

Hours of Operation:

9:00am-4:00 pm Mon-Thurs; 9:00am-1:00pm Fri

Mayor

Colleen Ebden Email: colleen@eckville.com

Councillors

Karin Engen Jacqueline Palm-Fraser Dwayne Meyers Kevin See Collin Pacholek Delaney Thoreson

Chief Administrative Officer

Jack Ramsden Email: jackramsden@eckville.com

MLA & Constituency

Honourable Jason Nixon, Rimbey-Rocky Mountain House-Sundre

The Municipal Profiles are a compilation of statistical, financial, and other information about municipalities in the Province of Alberta. The information is based on reports submitted and data made available to Alberta Municipal Affairs as of today. The Ministry is not responsible for the accuracy of the information. Users are encouraged to verify the accuracy of the information contained in the Municipal Profiles before relying on it

Municipal Code: 0095

PO Box 578 Eckville, AB TOM 0X0 Phone: 403-746-2171 Fax: 403-746-2900



Statistics Profile

Created on 6/27/2025 12:50:53PM

Town of Eckville

Municipal Code:0095

Membership in regional services commissions

Lacombe Regional Waste Services Commission

| | <u>2021</u> | <u>2020</u> | <u>2019</u> | <u>2018</u> | <u>2017</u> |
|--|-------------|-------------|-------------|-------------|-------------|
| Population | | | 1,163 | 1,163 | 1,125 |
| Total Full-Time Municipal Positions | 7 | 7 | 7 | 7 | 7 |
| Total Area of Municipality (Hectares) | 161.0 | 161.0 | 161.0 | 160.7 | 160.7 |
| Number of Hamlets (Specialized Municipalities & Municipal Districts Only) | | | | | |
| Length of all Open Roads Maintained (Kilometers) | 16.90 | 16.90 | 16.90 | 16.90 | 16.90 |
| Water Mains Length (Kilometers) | 17.40 | 17.40 | 17.40 | 17.40 | 17.40 |
| Wastewater Mains Length (Kilometers) | 21.17 | 21.17 | 21.17 | 21.17 | 21.17 |
| Storm Drainage Mains Length (Kilometers) | 6.38 | 6.38 | 6.38 | 6.38 | 6.38 |
| Number of Residences (Summer Villages Only) | | | | | |
| Number of Dwelling Units | 499 | 499 | 499 | 499 | 499 |

hosta

Created on 6/27/2025 12:52:45PM

Town of Eckville

2021 2020 <u>2019</u> Assets \$1,502,299 \$1,918,911 \$1,872,965 Cash and Temporary Investments Taxes & Grants in Place of Taxes Receivable Current 65,364 82,665 68,848 Arrears 28,371 35,034 27,462 0 0 0 Allowance 201,140 15.085 23,732 **Receivable From Other Governments** 0 Loans Receivable 0 0 Trade and Other Receivables 165,788 264,689 399,806 **Debt Charges Recoverable** 0 0 0 Inventories Held for Resale Land 5,631 5.631 161,183 Other 0 0 0 0 0 0 Long Term Investments 0 0 0 Other Current Assets Other Long Term Assets 159,815 177,574 195,332 **Total Financial Assets** \$2,128,408 \$2,453,643 \$2,795,274 Liabilities \$0 \$0 \$0 **Temporary Loans Payable** Payable to Other Governments 0 0 54,003 239,931 196,954 206,792 Accounts Payable & Accrued Liabilities **Deposit Liabilities** 0 0 0 **Deferred Revenue** 233,831 294,834 327,347 Long Term Debt 834.054 917,633 837,103 Other Current Liabilities 0 0 0 0 0 0 Other Long Term Liabilities **Total Liabilities** \$1,409,421 \$1,307,816 \$1,425,245 \$820,592 \$1,044,222 \$1,370,029 Net Financial Assets (Net Debt) **Non-Financial Assets Tangible Capital Assets** \$11,739,716 \$10,754,108 \$10,385,117 Inventory for Consumption 0 0 0 22,279 448 15,215 Prepaid Expenses **Total Non-Financial Assets** \$12,208,690 \$11,206,509 \$10,726,042 **Accumulated Surplus** \$13,029,282 \$12,250,731 \$12,096,071

The Municipal Profiles are a compilation of statistical, financial, and other information about municipalities in the Province of Alberta. The information is based on reports submitted and data made available to Alberta Municipal Affairs as of today. The Ministry is not responsible for the accuracy of the information. Users are encouraged to verify the accuracy of the information contained in the Municipal Profiles before relving on it

Municipal Code: 0095



Created on 6/27/2025 12:52:45PM

| Town of Eckville | | Mu | nicipal Code: 0095 |
|-----------------------------------|-------------|-------------|--------------------|
| | <u>2021</u> | <u>2020</u> | <u>2019</u> |
| Accumulated Surplus | | | |
| Unrestricted Surplus | 1,024,194 | 1,078,644 | 1,186,638 |
| Restricted Surplus | 1,065,736 | 1,287,448 | 1,299,084 |
| Equity in Tangible Capital Assets | 10,939,352 | 9,884,639 | 9,610,349 |

| | <u>2021</u> | <u>2020</u> | <u>2019</u> |
|------------------------|-------------|-------------|-------------|
| Debt Limit Information | | | |
| Debt limit | 3,446,438 | 3,555,153 | 3,449,031 |
| Actual debt | 834,054 | 917,633 | 837,103 |
| Debt servicing limit | 574,406 | 592,526 | 574,839 |
| Actual servicing | 111,936 | 111,936 | 101,465 |
| | | | |
| Education Taxes | 311,222 | 311,444 | 319,548 |

lberta Government

Property Tax Rates Profile

Created on 6/27/2025 12:53:41PM

Municipal Code:

Property Tax Rates (expressed in mills)

1berta Government

Assessment Profile

Created on 6/27/2025 12:54:49PM

| Town of Eckville | | | Municipal Code: 0095 |
|---|-----------------------------|---------------------------|----------------------|
| | <u>2024</u> | <u>2023</u> | <u>2022</u> |
| Equalized Assessment | | | |
| Residential | \$96,857,552 | \$90,460,625 | \$91,224,929 |
| Farmland | 0 | 0 | 0 |
| Non-residential | 19,199,627 | 18,393,420 | 18,079,849 |
| Non-residential linear | 2,303,920 | 2,105,570 | 2,081,870 |
| Non-residential railway | 0 | 0 | 0 |
| Non-res. co-generating M&E | 0 | 0 | 0 |
| Machinery and equipment | 0 | 0 | 0 |
| Total = | \$118,361,099 | \$110,959,615 | \$111,386,648 |
| Equalized municipal tax rates* | 0 | 0 | 0.0102 |
| * The formula is to divide prior year's Municipal | Property Taxes by current y | vear's Total Equalized As | ssessment |
| Assessment Statistics | | | |
| Total assessment services cost | \$0 | \$0 | \$0 |
| Number of Asst. Complaints Heard by Assessment Review Board | 0 | 0 | 0 |

| Gover | nment | | Location and History Pro Created on 6/27/2025 12:47:21 | | |
|--|---|--|---|---|---|
| Town o | of Edsoi | า | | | Municipal Code: 01 |
| Location D | Descriptio | า | View Location Map (url to the pdf | location map) | |
| Twp | Rge | Mer | | Longitude | Latitude |
| 53 | 17 | W5 | | 116°26' | 53°35' |
| Incorporat | tion Histor | у | | | |
| Incorporat | tion Histor | у | d County nt Search (url to search results pag | ge of Annexation PDF's) | |
| Incorporat Municipal | tion Histor Boundary Tow | 'y Documer n | nt Search (url to search results pag | Effective Date: | September 21, 1911 |
| Incorporat <u>Municipal</u> <u>Status</u> : <u>Authority</u> : | tion Histor Boundary Tow : Proc | 'y Docume n clamatior | n <u>t Search</u> (<i>url to search results pag</i> n Order in Council 840/11 | | September 21, 1911 November 03, 1911 |
| Incorporat Municipal Status: Authority: Gazette: | tion Histor Boundary Tow : Proc Nov | y Docume n clamatior 15, 1911 | n <u>t Search</u> (<i>url to search results pag</i> n Order in Council 840/11 1, p. 696 | Effective Date: | • |
| Incorporat <u>Municipal</u> <u>Status</u> : <u>Authority</u> : <u>Gazette</u> : | tion Histor Boundary Tow : Proc Nov | y Docume n clamatior 15, 1911 | n <u>t Search</u> (<i>url to search results pag</i> n Order in Council 840/11 | Effective Date: | • |
| Incorporat <u>Municipal</u> <u>Status</u> : <u>Authority</u> : <u>Gazette</u> : <u>Comment</u> | tion Histor Boundary Tow : Proc Nov | y Documer n clamatior 15, 1911 cted as th | n <u>t Search</u> (<i>url to search results pag</i> n Order in Council 840/11 1, p. 696 | Effective Date: | • |
| Rural neig Incorporat <u>Municipal</u> <u>Status</u> : <u>Authority</u> : <u>Gazette</u> : <u>Comment</u> <u>Status</u> : <u>Authority</u> : | tion Histor Boundary Tow : Proc Nov <u>s</u> : Erec Villa | y Documen n 15, 191 ² cted as th ge | n <u>t Search</u> (<i>url to search results pag</i> n Order in Council 840/11 1, p. 696 | Effective Date: Authority Date: | November 03, 1911 |
| Incorporat Municipal I Status: Authority: Gazette: Comment: Status: | tion Histor Boundary Tow : Proo Nov <u>s</u> : Erec Villa : Orde | y Documen n 15, 191 ² cted as th ge | nt <u>Search</u> (url to search results page n Order in Council 840/11 1, p. 696 ne Town of Edson. | Effective Date: Authority Date: Effective Date: | November 03, 1911 January 09, 1911 |

The Municipal Profiles are a compilation of statistical, financial, and other information about municipalities in the Province of Alberta. The information is based on reports submitted and data made available to Alberta Municipal Affairs as of today. The Ministry is not responsible for the accuracy of the information. Users are encouraged to verify the accuracy of the information contained in the Municipal Profiles before relving on it



Contacts Profile

Created on 6/27/2025 12:49:14PM

Town of Edson

Web Site: www.edson.ca

Email: civiccentre@edson.ca

Hours of Operation: 8:00am-4:00pm Mon-Fri

Mayor Kevin Zahara

Email: KevinZ@edson.ca

Councillors

Trevor Bevan Ed Moore Krystal Cacka Greg Pasychny Gean Chouinard Peter Taylor

Chief Administrative Officer

Christine Beveridge Email: christineb@edson.ca

MLA & Constituency

Honourable Martin Long, West Yellowhead

The Municipal Profiles are a compilation of statistical, financial, and other information about municipalities in the Province of Alberta. The information is based on reports submitted and data made available to Alberta Municipal Affairs as of today. The Ministry is not responsible for the accuracy of the information. Users are encouraged to verify the accuracy of the information contained in the Municipal Profiles before relying on it

Municipal Code: 0100

PO Box 6300 Edson, AB T7E 1T7 Phone: 780-723-4401 Fax: 780-723-8617



Statistics Profile Created on 6/27/2025 12:50:53PM

Town of Edson

Municipal Code:0100

Membership in regional services commissions

(None)

| | <u>2021</u> | <u>2020</u> | <u>2019</u> | <u>2018</u> | <u>2017</u> |
|--|-------------|-------------|-------------|-------------|-------------|
| Population | | | 8,414 | 8,414 | 8,414 |
| Total Full-Time Municipal Positions | 86 | 81 | 81 | 82 | 79 |
| Total Area of Municipality (Hectares) | 2,604.0 | 2,604.0 | 2,604.0 | 2,633.0 | 2,633.0 |
| Number of Hamlets (Specialized Municipalities & Municipal Districts Only) | | | | | |
| Length of all Open Roads Maintained (Kilometers) | 91.00 | 116.31 | 116.31 | 116.31 | 115.71 |
| Water Mains Length (Kilometers) | 84.00 | 87.10 | 87.10 | 86.95 | 85.49 |
| Wastewater Mains Length (Kilometers) | 74.00 | 72.00 | 72.00 | 71.91 | 70.99 |
| Storm Drainage Mains Length (Kilometers) | 36.00 | 31.71 | 31.71 | 31.71 | 31.31 |
| Number of Residences (Summer Villages Only) | | | | | |
| Number of Dwelling Units | 3,723 | 3,723 | 3,723 | 3,722 | 3,730 |

ronta I

Created on 6/27/2025 12:52:45PM

Town of Edson

2021 2020 <u>2019</u> Assets \$24,007,809 \$32,899,513 \$29,250,174 Cash and Temporary Investments Taxes & Grants in Place of Taxes Receivable Current 660,336 703,981 710,964 366,475 Arrears 203,525 206,633 (66, 242)(66, 242)(66, 242)Allowance **Receivable From Other Governments** 1,983,321 2,272,598 2,128,914 300,000 Loans Receivable 300,000 0 Trade and Other Receivables 1,012,559 1,111,543 761,049 **Debt Charges Recoverable** 0 0 0 Inventories Held for Resale Land 1,163,108 1,163,108 1,224,895 Other 990 1,286 1,136 4,167,544 0 0 Long Term Investments 32,484 18,515 46,304 Other Current Assets Other Long Term Assets 0 0 0 **Total Financial Assets** \$42,357,284 \$34,961,300 \$29,181,454 Liabilities \$0 \$0 **Temporary Loans Payable** \$0 Payable to Other Governments 836,115 933,106 691,015 1,969,775 Accounts Payable & Accrued Liabilities 1,540,667 1,944,431 **Deposit Liabilities** 670,644 754,838 852,498 **Deferred Revenue** 7,925,778 5,309,537 3,807,510 Long Term Debt 11,585,883 12,646,198 12,992,568 Other Current Liabilities 0 0 0 1,943,955 1,785,300 Other Long Term Liabilities 1,936,100 **Total Liabilities** \$24,932,150 \$23,120,446 \$22,073,322 \$17,425,134 \$11,840,854 \$7,108,132 Net Financial Assets (Net Debt) **Non-Financial Assets** \$113,226,844 \$112,688,032 \$112,828,114 **Tangible Capital Assets** Inventory for Consumption 743,236 543,239 630,160 Prepaid Expenses 63,986 199,684 221,617 **Total Non-Financial Assets** \$114,034,066 \$113,430,955 \$113,679,891 Accumulated Surplus \$131,459,200 \$125,271,809 \$120,788,023

The Municipal Profiles are a compilation of statistical, financial, and other information about municipalities in the Province of Alberta. The information is based on reports submitted and data made available to Alberta Municipal Affairs as of today. The Ministry is not responsible for the accuracy of the information. Users are encouraged to verify the accuracy of the information contained in the Municipal Profiles before relving on it

Municipal Code: 0100



Created on 6/27/2025 12:52:45PM

Town of Edson Municipal Code: 0100 <u>2021</u> <u>2020</u> <u>2019</u> **Accumulated Surplus** 1,090,318 68,919 **Unrestricted Surplus** 169,295 **Restricted Surplus** 28,727,921 25,060,680 20,883,558 Equity in Tangible Capital Assets 101,640,961 100,041,834 99,835,546

| | <u>2021</u> | <u>2020</u> | <u>2019</u> |
|------------------------|-------------|-------------|-------------|
| Debt Limit Information | | | |
| Debt limit | 44,331,015 | 40,791,561 | 39,983,628 |
| Actual debt | 11,585,883 | 12,646,198 | 12,992,568 |
| Debt servicing limit | 7,388,503 | 6,798,594 | 6,663,938 |
| Actual servicing | 1,488,836 | 1,503,082 | 1,419,140 |
| | | | |
| Education Taxes | 3,773,671 | 3,801,035 | 3,791,148 |

lberta Government

Property Tax Rates Profile

Created on 6/27/2025 12:53:41PM

Municipal Code:

Property Tax Rates (expressed in mills)

1berta Government

Assessment Profile

Created on 6/27/2025 12:54:49PM

| Town of Edson | | | Municipal Code: 0100 |
|---|-----------------------------|---------------------------|----------------------|
| | <u>2024</u> | <u>2023</u> | <u>2022</u> |
| Equalized Assessment | | | |
| Residential | \$876,510,895 | \$880,849,897 | \$865,298,908 |
| Farmland | 29,300 | 27,580 | 27,580 |
| Non-residential | 373,743,621 | 361,688,707 | 354,437,800 |
| Non-residential linear | 26,550,420 | 25,714,720 | 25,223,320 |
| Non-residential railway | 0 | 0 | 0 |
| Non-res. co-generating M&E | 0 | 0 | 0 |
| Machinery and equipment | 37,124,540 | 36,396,640 | 31,467,750 |
| Total = | \$1,313,958,776 | \$1,304,677,544 | \$1,276,455,358 |
| Equalized municipal tax rates* | 0 | 0 | 0.0089 |
| * The formula is to divide prior year's Municipal | l Property Taxes by current | year's Total Equalized As | sessment |
| Assessment Statistics | | | |
| Total assessment services cost | \$0 | \$0 | \$0 |
| Number of Asst. Complaints Heard by Assessment Review Board | 0 | 0 | 0 |

| Govern | nment | | on and History Profile on 6/27/2025 12:47:21PM | | |
|--|---|--|---|------------------------------------|--------------------------------------|
| Town o | f Elk P | oint | | | Municipal Code: 0 |
| Location D | escriptio | n <u>View Loo</u> | cation Map (url to the pdf location ma | ap) | |
| Twp 57 | Rge 7 | Mer W4 | | Longitude 110°54' | Latitude 53°54' |
| ncorporat | ion Histo | - | | | |
| Incorporat | ion Histo Boundary | y Document Search | (url to search results page of Annex | | |
| Incorporat <u>Municipal I</u> <u>Status</u> : | ion Histo Boundary Tow | y Document Search | (url to search results page of Annex | Effective Date: | January 01, 1962 |
| Incorporat <u>Municipal I</u> <u>Status</u> : <u>Authority</u> : | i on Histo Boundary Tow Ord | y Document Search n er in Council 33/62 | (url to search results page of Annex | | January 01, 1962 January 09, 1962 |
| Incorporat <u>Municipal I</u> <u>Status</u> : <u>Authority</u> : <u>Gazette</u> : | t ion Histo Boundary Tow Ord Jan | y Document Search n er in Council 33/62 31, 1962, p. 183 | (url to search results page of Annex E | Effective Date: | • |
| Incorporat <u>Municipal I</u> <u>Status</u> : <u>Authority</u> : <u>Gazette</u> : | t ion Histo Boundary Tow Ord Jan | y Document Search n er in Council 33/62 | (url to search results page of Annex E | Effective Date: | • |
| Incorporat <u>Municipal I</u> <u>Status</u> : | t ion Histo Boundary Tow Ord Jan | y Document Search n er in Council 33/62 31, 1962, p. 183 ned as the Town o | (url to search results page of Annex E f Elk Point. | Effective Date: | • |
| Incorporat <u>Municipal I</u> <u>Status</u> : <u>Authority</u> : <u>Gazette</u> : <u>Comments</u> | tion Histor Boundary Tow Ord Jan <u>s</u> : Forr Villa | y Document Search n er in Council 33/62 31, 1962, p. 183 ned as the Town o | (url to search results page of Annex E f Elk Point. E | ffective Date: Authority Date: | January 09, 1962 |
| Incorporat Municipal I Status: Authority: Gazette: Comment: Status: | ion Histor Boundary Tow Ord Jan <u>s</u> : Forn Villa Min Jun | y Document Search n er in Council 33/62 31, 1962, p. 183 ned as the Town o | (url to search results page of Annex E f Elk Point. E A | Effective Date: Authority Date: | January 09, 1962 May 31, 1938 |



Contacts Profile

Created on 6/27/2025 12:49:14PM

Town of Elk Point

Web Site: www.elkpoint.ca Email: town@elkpoint.ca

Hours of Operation: 8:30am-4:30pm Mon-Fri

Mavor

Parrish Chi-Kin Tung Email: parrishtung@elkpoint.ca

Councillors

Jason David Boorse **Dwayne Yaremkevich** Wanda Lynn Cochrane

Tim Smereka

Chief Administrative Officer

Darrell Lessmeister Email: cao@elkpoint.ca

MLA & Constituency

Scott Cyr, Bonnyville-Cold Lake-St. Paul

The Municipal Profiles are a compilation of statistical, financial, and other information about municipalities in the Province of Alberta . The information is based on reports submitted and data made available to Alberta Municipal Affairs as of today. The Ministry is not responsible for the accuracy of the information. Users are encouraged to verify the accuracy of the information contained in the Municipal Profiles before relvina on it 1

Municipal Code: 0101

PO Box 448 Elk Point, AB T0A 1A0 Phone: 780-724-3810 Fax: 780-724-2762



Town of Elk Point

Statistics Profile

Created on 6/27/2025 12:50:53PM

Municipal Code:0101

Membership in regional services commissions

Elk Point/St. Paul Regional Water Commission

Evergreen Regional Waste Management Services Commission

| | <u>2021</u> | <u>2020</u> | <u>2019</u> | <u>2018</u> | <u>2017</u> |
|--|-------------|-------------|-------------|-------------|-------------|
| Population | | | 1,452 | 1,452 | 1,452 |
| Total Full-Time Municipal Positions | 11 | 11 | 11 | 11 | 10 |
| Total Area of Municipality (Hectares) | 476.0 | 476.0 | 476.0 | 194.2 | 194.2 |
| Number of Hamlets (Specialized Municipalities & Municipal Districts Only) | | | | | |
| Length of all Open Roads Maintained (Kilometers) | 28.00 | 28.00 | 28.00 | 28.00 | 28.00 |
| Water Mains Length (Kilometers) | 22.71 | 22.71 | 22.71 | 22.71 | 22.71 |
| Wastewater Mains Length (Kilometers) | 21.66 | 21.66 | 21.66 | 21.66 | 21.66 |
| Storm Drainage Mains Length (Kilometers) | 2.57 | 2.57 | 2.57 | 2.57 | 2.57 |
| Number of Residences (Summer Villages Only) | | | | | |
| Number of Dwelling Units | 685 | 685 | 685 | 685 | 685 |

berta Government

Municipal Code: 0101

Created on 6/27/2025 12:52:45PM

Town of Elk Point

| Accoto | <u>2021</u> | <u>2020</u> | <u>2019</u> |
|---|--------------|--------------|--------------|
| Assets | \$2,816,007 | \$1,939,262 | \$1,467,966 |
| Cash and Temporary Investments Taxes & Grants in Place of Taxes Receivable | φ2,010,007 | φ1,959,202 | φ1,407,900 |
| | 212,436 | 139,529 | 196,041 |
| Current Arrears | 116,977 | 64,311 | 206,993 |
| Allowance | 0 | 04,311 | 200,993 |
| Receivable From Other Governments | 815,368 | 220,183 | 107,588 |
| Loans Receivable | 124,543 | 109,787 | 141,298 |
| Trade and Other Receivables | 199,528 | 205,708 | 183,679 |
| Debt Charges Recoverable | 0 | 0 | 0 |
| Inventories Held for Resale | 0 | Ŭ | 0 |
| Land | 317,430 | 350,588 | 350,588 |
| Other | 0 | 0 | 0 |
| Long Term Investments | 10,970 | 732,631 | 10,378 |
| Other Current Assets | 0 | 0 | 0 |
| Other Long Term Assets | 0 | 0 | 0 |
| Total Financial Assets | \$4,613,259 | \$3,761,999 | \$2,664,531 |
| Liabilities – | | | |
| Temporary Loans Payable | \$0 | \$0 | \$0 |
| Payable to Other Governments | 82,175 | 0 | 0 |
| Accounts Payable & Accrued Liabilities | 479,642 | 532,249 | 311,494 |
| Deposit Liabilities | 59,749 | 57,775 | 30,775 |
| Deferred Revenue | 266,514 | 508,920 | 97,954 |
| Long Term Debt | 1,468,688 | 1,673,665 | 1,875,899 |
| Other Current Liabilities | 52,112 | 22,876 | 40,964 |
| Other Long Term Liabilities | 0 | 111,875 | 111,875 |
| Total Liabilities | \$2,481,493 | \$2,907,360 | \$2,468,961 |
| Net Financial Assets (Net Debt) | \$2,131,766 | \$854,639 | \$195,570 |
| Non-Financial Assets | | | |
| Tangible Capital Assets | \$23,197,682 | \$23,149,313 | \$23,314,310 |
| Inventory for Consumption | 0 | 0 | 0 |
| Prepaid Expenses | 12,175 | 3,837 | 5,406 |
| Total Non-Financial Assets | \$23,209,857 | \$23,153,150 | \$23,319,716 |
| Accumulated Surplus | \$25,341,623 | \$24,007,789 | \$23,515,286 |



Created on 6/27/2025 12:52:45PM

| Town of Elk Point | | Μι | unicipal Code: 0101 |
|-----------------------------------|-------------|-------------|---------------------|
| | <u>2021</u> | <u>2020</u> | <u>2019</u> |
| Accumulated Surplus | | | |
| Unrestricted Surplus | 2,091,632 | 995,671 | 577,480 |
| Restricted Surplus | 1,520,997 | 1,536,470 | 1,499,395 |
| Equity in Tangible Capital Assets | 21,728,994 | 21,475,648 | 21,438,411 |

| | <u>2021</u> | <u>2020</u> | <u>2019</u> |
|------------------------|-------------|-------------|-------------|
| Debt Limit Information | | | |
| Debt limit | 6,200,268 | 5,547,903 | 5,953,961 |
| Actual debt | 1,624,470 | 1,861,537 | 2,080,294 |
| Debt servicing limit | 1,033,378 | 924,651 | 992,327 |
| Actual servicing | 1,041,175 | 249,695 | 252,535 |
| | | | |
| Education Taxes | 470,662 | 503,705 | 525,057 |

lberta Government

Property Tax Rates Profile

Created on 6/27/2025 12:53:41PM

Municipal Code:

Property Tax Rates (expressed in mills)

1berta Assessment Profile

Government

Created on 6/27/2025 12:54:50PM

| Town of Elk Point | | | Municipal Code: 0101 |
|---|-----------------------------|----------------------------|----------------------|
| | <u>2024</u> | <u>2023</u> | <u>2022</u> |
| Equalized Assessment | | | |
| Residential | \$105,289,424 | \$101,726,684 | \$99,267,421 |
| Farmland | 89,480 | 89,480 | 89,480 |
| Non-residential | 39,079,808 | 40,315,900 | 39,653,516 |
| Non-residential linear | 3,396,240 | 3,248,250 | 3,176,820 |
| Non-residential railway | 0 | 0 | 0 |
| Non-res. co-generating M&E | 0 | 0 | 0 |
| Machinery and equipment | 98,170 | 92,140 | 89,930 |
| Total = | \$147,953,122 | \$145,472,454 | \$142,277,167 |
| Equalized municipal tax rates* | 0 | 0 | 0.0121 |
| * The formula is to divide prior year's Municipal | Property Taxes by current y | year's Total Equalized Ass | essment |
| Assessment Statistics | | | |
| Total assessment services cost | \$0 | \$0 | \$0 |
| Number of Asst. Complaints Heard by Assessment Review Board | 0 | 0 | 0 |

| Gove | erta rnment | | nd History Profile 27/2025 12:47:22PM | | |
|--|--|--|--|---|----------------------------------|
| Town o | of Fairvi | ew | | | Municipal Code: 0 |
| Location | Descriptio | N View Location | Map (url to the pdf location | map) | |
| Twp | Rge | Mer | | Longitude | Latitude |
| 82 | 3 | W6 | | 118°23' | 56°4' |
| Incorpora | ation Histo | - | | (, , , , , , , , , , , , , , , , , , , | |
| Incorpora | ation Histo | y | w No. 136 search results page of Anr | nexation PDF's) | |
| Incorpora <u>Municipal</u> <u>Status</u> : | ation Histor Boundary Tow | y <u>Document Search</u> (<i>url to</i> | search results page of Anr | Effective Date: | April 25, 1949 |
| Incorpora <u>Municipal</u> <u>Status</u> : Authority | tion Histor Boundary Tow | y <u>Document Search</u> (url to n clamation Order in Counc | search results page of Anr | | April 25, 1949 April 25, 1949 |
| Incorpora <u>Municipal</u> <u>Status</u> : <u>Authority</u> <u>Gazette</u> : | tion Histor Boundary Tow <u>:</u> Prod | y <u>Document Search</u> (url to n clamation Order in Counc 14, 1949 p. 505 | search results page of Anr cil 465/49 | Effective Date: | • |
| Incorpora <u>Municipal</u> <u>Status</u> : Authority | tion Histor Boundary Tow <u>:</u> Prod | y <u>Document Search</u> (url to n clamation Order in Counc | search results page of Anr cil 465/49 | Effective Date: | • |
| Incorpora <u>Municipal</u> <u>Status</u> : <u>Authority</u> <u>Gazette</u> : | tion Histor Boundary Tow <u>:</u> Prod | y <u>Document Search</u> (url to n clamation Order in Cound 14, 1949 p. 505 ned as the Town of Fairv | search results page of Anr cil 465/49 | Effective Date: | • |
| Incorpora <u>Municipal</u> <u>Status</u> : <u>Authority</u> <u>Gazette</u> : <u>Commen</u> <u>Status</u> : <u>Authority</u> | tion Histor Boundary Tow <u>r</u> : Prov May <u>ts</u> : Forr <u>villa</u> <u>r</u> : Min | y Document Search (url to n clamation Order in Counc 14, 1949 p. 505 ned as the Town of Fairv ge sterial Order | search results page of Anr cil 465/49 | Effective Date: Authority Date: | April 25, 1949 |
| Incorpora <u>Municipal</u> <u>Status</u> : <u>Authority</u> <u>Gazette</u> : <u>Commen</u> <u>Status</u> : | tion Histor Boundary Tow <u>c</u> : Prov May <u>ts</u> : For <u>ts</u> : For Villa <u>c</u> : Min Apr | y <u>Document Search</u> (url to n clamation Order in Counc 14, 1949 p. 505 ned as the Town of Fairv ge | search results page of Anr cil 465/49 iew. | Effective Date: Authority Date: Effective Date: | April 25, 1949 March 28, 1929 |



Contacts Profile

Created on 6/27/2025 12:49:14PM

Town of Fairview

Municipal Code: 0106

Fairview, AB T0H 1L0 Phone: 780-835-5461

Fax: 780-835-3576

PO Box 730

Web Site: www.fairview.ca

Email: reception@fairview.ca

Hours of Operation: 8:30am-4:30pm Mon-Fri

Mayor

Gordon MacLeod Email: mayor@fairview.ca

Councillors

John Paul Buck Stan Golob Jo Anne Fleming Christopher Laue Amanda Leigh Golob Vacant

Chief Administrative Officer

Daryl Greenhill Email: cao@fairview.ca

MLA & Constituency

Honourable Todd Loewen, Central Peace-Notley



Statistics Profile

Created on 6/27/2025 12:50:54PM

Town of Fairview

Municipal Code:0106

Membership in regional services commissions

North Peace Regional Landfill Commission

| | <u>2021</u> | <u>2020</u> | <u>2019</u> | <u>2018</u> | <u>2017</u> |
|--|-------------|-------------|-------------|-------------|-------------|
| Population | | | 2,998 | 2,998 | 2,998 |
| Total Full-Time Municipal Positions | 26 | 23 | 23 | 23 | 23 |
| Total Area of Municipality (Hectares) | 1,141.0 | 1,141.0 | 1,141.0 | 1,068.0 | 1,068.0 |
| Number of Hamlets (Specialized Municipalities & Municipal Districts Only) | | | | | |
| Length of all Open Roads Maintained (Kilometers) | 50.00 | 50.00 | 50.00 | 50.00 | 50.00 |
| Water Mains Length (Kilometers) | 45.00 | 45.00 | 45.00 | 45.00 | 48.00 |
| Wastewater Mains Length (Kilometers) | 40.60 | 40.60 | 40.60 | 40.60 | 40.60 |
| Storm Drainage Mains Length (Kilometers) | 13.20 | 13.20 | 13.20 | 13.20 | 13.20 |
| Number of Residences (Summer Villages Only) | | | | | |
| Number of Dwelling Units | 1,470 | 1,470 | 1,470 | 1,470 | 1,470 |

renta 1

Created on 6/27/2025 12:52:46PM

Town of Fairview

2021 2020 <u>2019</u> Assets \$6,986,422 \$6,226,725 \$4,313,917 Cash and Temporary Investments Taxes & Grants in Place of Taxes Receivable 173,166 Current 175,140 162,671 Arrears 175,031 119,004 117,631 0 0 0 Allowance 0 0 0 **Receivable From Other Governments** 96,713 105.617 0 Loans Receivable Trade and Other Receivables 1,127,133 1,170,092 1,471,415 **Debt Charges Recoverable** 100.647 114,847 128,399 Inventories Held for Resale Land 243,572 204,650 204,650 Other 0 0 0 0 0 0 Long Term Investments 0 0 0 Other Current Assets 0 0 0 Other Long Term Assets **Total Financial Assets** \$8,902,684 \$8,116,075 \$6,398,683 Liabilities \$0 \$0 \$0 **Temporary Loans Payable** Payable to Other Governments 0 0 0 1,093,517 517,677 487,367 Accounts Payable & Accrued Liabilities **Deposit Liabilities** 283,852 17,964 50,609 **Deferred Revenue** 373,743 824,019 82,011 Long Term Debt 1,700,356 1,936,060 1,471,240 Other Current Liabilities 0 0 0 0 0 Other Long Term Liabilities 0 **Total Liabilities** \$3,222,352 \$2,556,047 \$3,060,016 \$5,680,332 \$5,056,059 \$3,842,636 Net Financial Assets (Net Debt) **Non-Financial Assets Tangible Capital Assets** \$37,642,843 \$37,001,103 \$38,205,925 Inventory for Consumption 0 0 0 27,056 138,995 Prepaid Expenses 15,436 **Total Non-Financial Assets** \$37,669,899 \$37,140,098 \$38,221,361 **Accumulated Surplus** \$43,350,231 \$42,196,157 \$42,063,997

The Municipal Profiles are a compilation of statistical, financial, and other information about municipalities in the Province of Alberta. The information is based on reports submitted and data made available to Alberta Municipal Affairs as of today. The Ministry is not responsible for the accuracy of the information. Users are encouraged to verify the accuracy of the information contained in the Municipal Profiles before relving on it

Municipal Code: 0106



Created on 6/27/2025 12:52:46PM

| Town of Fairview | | Μι | inicipal Code: 0106 |
|-----------------------------------|-------------|-------------|---------------------|
| | <u>2021</u> | <u>2020</u> | <u>2019</u> |
| Accumulated Surplus | | | |
| Unrestricted Surplus | 605,120 | 605,120 | 605,120 |
| Restricted Surplus | 6,472,859 | 6,175,442 | 5,060,613 |
| Equity in Tangible Capital Assets | 36,272,252 | 35,415,595 | 36,398,264 |

| | <u>2021</u> | <u>2020</u> | <u>2019</u> |
|------------------------|-------------|-------------|-------------|
| Debt Limit Information | | | |
| Debt limit | 10,839,869 | 11,631,263 | 10,981,851 |
| Actual debt | 1,471,240 | 1,700,356 | 1,936,060 |
| Debt servicing limit | 1,806,645 | 1,938,544 | 1,830,309 |
| Actual servicing | 302,143 | 302,143 | 320,334 |
| | | | |
| Education Taxes | 832,287 | 856,969 | 859,668 |

lberta Government

Property Tax Rates Profile

Created on 6/27/2025 12:53:41PM

Municipal Code:

Property Tax Rates (expressed in mills)

Aberta Government

Assessment Profile

Created on 6/27/2025 12:54:50PM

| Town of Fairview | | | Municipal Code: 0106 |
|---|-----------------------------|----------------------------|----------------------|
| | <u>2024</u> | <u>2023</u> | <u>2022</u> |
| Equalized Assessment | | | |
| Residential | \$223,294,532 | \$220,328,743 | \$225,339,255 |
| Farmland | 138,660 | 138,660 | 138,660 |
| Non-residential | 59,454,877 | 58,621,710 | 54,161,599 |
| Non-residential linear | 7,201,720 | 6,618,470 | 6,458,630 |
| Non-residential railway | 0 | 0 | 0 |
| Non-res. co-generating M&E | 0 | 0 | 0 |
| Machinery and equipment | 0 | 0 | 0 |
| Total = | \$290,089,789 | \$285,707,583 | \$286,098,144 |
| Equalized municipal tax rates* | 0 | 0 | 0.0111 |
| * The formula is to divide prior year's Municipal | Property Taxes by current y | year's Total Equalized Ass | essment |
| Assessment Statistics | | | |
| Total assessment services cost | \$0 | \$0 | \$0 |
| Number of Asst. Complaints Heard by Assessment Review Board | 0 | 0 | 0 |

| Governm | Location and History Created on 6/27/2025 12:4 | | |
|--|--|--|---|
| Town of | Falher | | Municipal Code: 0 |
| Location Des | cription <u>View Location Map</u> (url to the | e pdf location map) | |
| 78 | 2ge Mer 21 W5 Jo our: Municipal District of Smoky River No. 130 | Longitude 117°12' | Latitude 55°44' |
| Incorporatio | n History undary Document Search (url to search result | s page of Annexation PDF's) | |
| <u>Status</u> : <u>Authority</u> : <u>Gazette</u> : <u>Comments</u> : | Town Order In Council 1674/54 Dec 31, 1954, p. 2115 Formed as the Town of Falher. | <u>Effective Date</u> : <u>Authority Date</u> : | January 01, 195 December 10, 1954 |
| <u>Status</u> : <u>Authority</u> : <u>Gazette</u> : <u>Comments</u> : | Village Ministerial Order Mar 30, 1929, p. 230 Erected as the Village of Falher. | <u>Effective Date</u> : <u>Authority Date</u> : | March 13, 1929 March 13, 1929 |
| <u>Status</u> : <u>Authority</u> : <u>Gazette</u> : <u>Comments</u> : | Dissolved Ministerial Order Aug 16, 1926 Dissolved the Village of Falher. This area | <u>Effective Date</u> : <u>Authority Date</u> : was added to Improvement Distr | August 09, 1926 August 09, 1926 rict No. 796. |
| <u>Status</u> : <u>Authority</u> : <u>Gazette</u> : <u>Comments</u> : | Village Ministerial Order Sep 15, 1923 Erected as the Village of Falher. | <u>Effective Date</u> : <u>Authority Date</u> : | September 05, 1923 September 05, 1923 |

The Municipal Profiles are a compilation of statistical, financial, and other information about municipalities in the Province of Alberta. The information is based on reports submitted and data made available to Alberta Municipal Affairs as of today. The Ministry is not responsible for the accuracy of the information. Users are encouraged to verify the accuracy of the information contained in the Municipal Profiles before relving on it



Contacts Profile

Created on 6/27/2025 12:49:15PM

Town of Falher

Web Site: www.falher.ca

Email: admin@falher.ca

Hours of Operation: 8:30am-4:30pm Mon-Fri

Mayor

Donna Buchinski Email: admin@falher.ca

Councillors

Lindsay Brown Vacant Robert Lauze

Gaetane Pizycki

Chief Administrative Officer

James Bell Email: cao@falher.ca

MLA & Constituency

Honourable Todd Loewen, Central Peace-Notley

The Municipal Profiles are a compilation of statistical, financial, and other information about municipalities in the Province of Alberta. The information is based on reports submitted and data made available to Alberta Municipal Affairs as of today. The Ministry is not responsible for the accuracy of the information. Users are encouraged to verify the accuracy of the information contained in the Municipal Profiles before relying on it

Municipal Code: 0108

PO Box 155 Falher, AB T0H 1M0 Phone: 780-837-2247 Fax: 780-837-2647



Statistics Profile Created on 6/27/2025 12:50:54PM

Town of Falher

Municipal Code:0108

Membership in regional services commissions

Smoky River Regional Waste Management Commission Smoky River Regional Water Management Commission

| | <u>2021</u> | <u>2020</u> | <u>2019</u> | <u>2018</u> | <u>2017</u> |
|--|-------------|-------------|-------------|-------------|-------------|
| Population | | | 1,047 | 1,047 | 1,047 |
| Total Full-Time Municipal Positions | 8 | 8 | 8 | 9 | 9 |
| Total Area of Municipality (Hectares) | 279.0 | 279.0 | 279.0 | 266.0 | 266.0 |
| Number of Hamlets (Specialized Municipalities & Municipal Districts Only) | | | | | |
| Length of all Open Roads Maintained (Kilometers) | 22.30 | 22.30 | 22.30 | 22.30 | 22.30 |
| Water Mains Length (Kilometers) | 15.40 | 15.40 | 15.40 | 15.00 | 15.40 |
| Wastewater Mains Length (Kilometers) | 12.60 | 12.60 | 12.60 | 12.60 | 12.00 |
| Storm Drainage Mains Length (Kilometers) | 4.10 | 4.10 | 4.10 | 4.10 | 4.00 |
| Number of Residences (Summer Villages Only) | | | | | |
| Number of Dwelling Units | 471 | 471 | 471 | 471 | 471 |

berta Government

Municipal Code: 0108

Created on 6/27/2025 12:52:46PM

Town of Falher

| Accesto | <u>2021</u> | <u>2020</u> | <u>2019</u> |
|---|--------------|--------------|--------------|
| Assets | \$2,446,746 | \$2,587,368 | \$2,334,970 |
| Cash and Temporary Investments Taxes & Grants in Place of Taxes Receivable | φ2,440,740 | φ2,307,300 | φ2,554,970 |
| Current | 33,786 | 30,016 | 37,032 |
| Arrears | 264,949 | 237,279 | 221,745 |
| Allowance | (50,000) | (50,000) | (50,000) |
| Receivable From Other Governments | 466,038 | 21,934 | 21,904 |
| Loans Receivable | 14,000 | 0 | 0 |
| Trade and Other Receivables | 228,965 | 206,228 | 216,199 |
| Debt Charges Recoverable | 0 | 0 | 0 |
| Inventories Held for Resale | · · | · · | · |
| Land | 252,646 | 252,646 | 252,646 |
| Other | 0 | 0 | 0 |
| Long Term Investments | 828,806 | 819,783 | 795,354 |
| Other Current Assets | 0 | 0 | 0 |
| Other Long Term Assets | 0 | 0 | 0 |
| Total Financial Assets | \$4,485,936 | \$4,105,254 | \$3,829,850 |
| Liabilities — | * 2 | | * 0 |
| Temporary Loans Payable | \$0 | \$0 | \$0 |
| Payable to Other Governments | 0 | 0 | 0 |
| Accounts Payable & Accrued Liabilities | 201,654 | 278,064 | 228,873 |
| Deposit Liabilities | 74,175 | 70,005 | 70,406 |
| Deferred Revenue | 775,639 | 194,230 | 70,003 |
| Long Term Debt | 138,956 | 190,451 | 240,322 |
| Other Current Liabilities | 0 | 0 | 0 |
| Other Long Term Liabilities | 0 | 0 | 0 |
| Total Liabilities | \$1,190,424 | \$732,750 | \$609,604 |
| Net Financial Assets (Net Debt) | \$3,295,512 | \$3,372,504 | \$3,220,246 |
| Non-Financial Assets | | | |
| Tangible Capital Assets | \$11,507,842 | \$11,775,592 | \$11,586,194 |
| Inventory for Consumption | 2,588 | 3,775 | 4,006 |
| Prepaid Expenses | 3,700 | 0 | 87 |
| Total Non-Financial Assets | \$11,514,130 | \$11,779,367 | \$11,590,287 |
| Accumulated Surplus | \$14,809,642 | \$15,151,871 | \$14,810,533 |



Created on 6/27/2025 12:52:46PM

| Town of Falher | | | inicipal Code: 0108 |
|-----------------------------------|-------------|-------------|---------------------|
| Accumulated Surplus | <u>2021</u> | <u>2020</u> | <u>2019</u> |
| Unrestricted Surplus | 172,474 | 214,443 | 214,443 |
| Restricted Surplus | 3,268,282 | 3,352,287 | 3,250,218 |
| Equity in Tangible Capital Assets | 11,368,886 | 11,585,141 | 11,345,872 |

| | <u>2021</u> | <u>2020</u> | <u>2019</u> |
|------------------------|-------------|-------------|-------------|
| Debt Limit Information | | | |
| Debt limit | 4,193,024 | 4,676,732 | 4,749,351 |
| Actual debt | 138,956 | 190,451 | 240,322 |
| Debt servicing limit | 698,837 | 779,455 | 791,559 |
| Actual servicing | 38,404 | 59,105 | 59,105 |
| | | | |
| Education Taxes | 261,023 | 265,313 | 259,441 |

lberta Government

Property Tax Rates Profile

Created on 6/27/2025 12:53:41PM

Municipal Code:

Property Tax Rates (expressed in mills)

1berta Government

Assessment Profile

Created on 6/27/2025 12:54:50PM

| Town of Falher | | Ν | /unicipal Code: 0108 |
|---|-----------------------------|----------------------------|----------------------|
| | <u>2024</u> | <u>2023</u> | <u>2022</u> |
| Equalized Assessment | | | |
| Residential | \$56,646,860 | \$57,826,777 | \$57,603,009 |
| Farmland | 15,010 | 15,010 | 15,670 |
| Non-residential | 24,278,638 | 25,804,591 | 27,305,156 |
| Non-residential linear | 2,527,160 | 2,349,820 | 2,281,030 |
| Non-residential railway | 0 | 0 | 0 |
| Non-res. co-generating M&E | 0 | 0 | 0 |
| Machinery and equipment | 276,040 | 491,750 | 487,210 |
| Total | \$83,743,708 | \$86,487,948 | \$87,692,075 |
| Equalized municipal tax rates* | 0 | 0 | 0.0145 |
| * The formula is to divide prior year's Municipal F | Property Taxes by current y | ear's Total Equalized Asse | essment |
| Assessment Statistics | | | |
| Total assessment services cost | \$0 | \$0 | \$0 |
| Number of Asst. Complaints Heard by Assessment Review Board | 0 | 0 | 0 |

| Governm | Created on 6/27/2025 12:4 | 7:22PM | |
|--|--|--|---|
| Town of | Fort Macleod | | Municipal Code: 0 |
| Location De | scription View Location Map (url to the | pdf location map) | |
| Twp I 9 | Rge Mer 26 W4 | Longitude 113°25' | Latitude 49°43' |
| Rural neighl | oour: Municipal District of Willow Creek No. 26 | | |
| Incorporatio | n History | | |
| Municipal Bo | undary Document Search (url to search results | s page of Annexation PDF's) | |
| <u>Status</u> : <u>Authority</u> : <u>Gazette</u> : Comments: | Town Ministerial Order Mar 15, 1952, p. 401 Name changed to the Town of Fort Macleor | Effective Date: <u>Authority Date</u> : d. | April 01, 1952 February 29, 1952 |
| <u>Status</u> : <u>Authority</u> : <u>Gazette</u> : Comments: | Town Town Act, Section 07, Chaper 02 Apr 15, 1912, p. 216 Erected as the Town of Macleod. | <u>Effective Date</u> : <u>Authority Date</u> : | March 29, 1912 March 29, 1912 |
| <u>Status</u> : <u>Authority</u> : <u>Gazette</u> : Comments: | Town Statutes of Alberta, Chapter No. 56, p. 461 No Gazette Amended Ordinance #29 of the North-Wes Macleod, and to Amend Chapter 56 of the A | • | February 16, 1912 February 16, 1912 e the Town of |
| <u>Status</u> : <u>Authority</u> : <u>Gazette</u> : Comments: | Town North-West Territories Ordinance #29, 1892 No Gazette Erected as a Town Municipality under the n Macleod." | | December 31, 1892 December 31, 1892 own of |

The Municipal Profiles are a compilation of statistical, financial, and other information about municipalities in the Province of Alberta. The information is based on reports submitted and data made available to Alberta Municipal Affairs as of today. The Ministry is not responsible for the accuracy of the information. Users are encouraged to verify the accuracy of the information contained in the Municipal Profiles before relving on it



Contacts Profile

Created on 6/27/2025 12:49:15PM

Town of Fort Macleod

Web Site: www.fortmacleod.com

Email: admin@fortmacleod.com

Hours of Operation:

8:30am-4:30pm Mon-Fri (Close at 1:30pm Fridays from Jun-Aug)

Mayor

Brent Feyter Email: brent.feyter@fortmacleod.com

Councillors

Christina Fox Jeemeet Patel Mackenzie Hengerer Aaron Poytress Jim Monteith Gordon Wolstenholme

Chief Administrative Officer

Anthony Burdett Email: cao@fortmacleod.com

MLA & Constituency

Chelsae Petrovic, Livingstone-Macleod

The Municipal Profiles are a compilation of statistical, financial, and other information about municipalities in the Province of Alberta. The information is based on reports submitted and data made available to Alberta Municipal Affairs as of today. The Ministry is not responsible for the accuracy of the information. Users are encouraged to verify the accuracy of the information contained in the Municipal Profiles before relying on it

Municipal Code: 0115

PO Box 1420 Fort Macleod, AB T0L 0Z0 Phone: 403-553-4425 Fax: 403-553-2426



Statistics Profile Created on 6/27/2025 12:50:54PM

Town of Fort Macleod

Municipal Code:0115

Membership in regional services commissions

Oldman River Regional Services Commission

Willow Creek Regional Waste Management Services Commission

| | <u>2021</u> | <u>2020</u> | <u>2019</u> | <u>2018</u> | <u>2017</u> |
|--|-------------|-------------|-------------|-------------|-------------|
| Population | | | 2,967 | 2,967 | 2,967 |
| Total Full-Time Municipal Positions | 30 | 30 | 30 | 30 | 30 |
| Total Area of Municipality (Hectares) | 2,377.0 | 2,377.0 | 2,377.0 | 2,331.0 | 2,331.0 |
| Number of Hamlets (Specialized Municipalities & Municipal Districts Only) | | | | | |
| Length of all Open Roads Maintained (Kilometers) | 48.56 | 47.51 | 47.51 | 47.51 | 47.51 |
| Water Mains Length (Kilometers) | 52.01 | 51.57 | 51.57 | 51.57 | 51.57 |
| Wastewater Mains Length (Kilometers) | 41.56 | 41.36 | 41.36 | 41.36 | 41.36 |
| Storm Drainage Mains Length (Kilometers) | 11.98 | 11.98 | 11.98 | 11.98 | 11.98 |
| Number of Residences (Summer Villages Only) | | | | | |
| Number of Dwelling Units | 1,411 | 1,411 | 1,414 | 1,411 | 1,406 |



Created on 6/27/2025 12:52:46PM

Town of Fort Macleod

Municipal Code: 0115

| Assets | <u>2021</u> | <u>2020</u> | <u>2019</u> |
|---|--------------------|--------------|--------------|
| Cash and Temporary Investments | \$545,871 | \$7,426,293 | \$1,795,591 |
| Taxes & Grants in Place of Taxes Receivable | φ 3- 5,07 1 | φ7,420,230 | ψ1,790,091 |
| Current | 233,631 | 297,619 | 215,106 |
| Arrears | 100,490 | 63,508 | 69,491 |
| Allowance | 00,400 | 00,000 | 00,401 |
| Receivable From Other Governments | 556,903 | 237,421 | 828,322 |
| Loans Receivable | 0 | 0 | 125,000 |
| Trade and Other Receivables | 85,411 | 210,605 | 561,966 |
| Debt Charges Recoverable | 0 | 0 | 0 |
| Inventories Held for Resale | | - | - |
| Land | 747,852 | 655,110 | 653,919 |
| Other | 0 | 0 | 0 |
| Long Term Investments | 11,212,096 | 7,906,057 | 13,800,158 |
| Other Current Assets | 0 | 0 | 0 |
| Other Long Term Assets | 0 | 0 | 0 |
| Total Financial Assets | \$13,482,254 | \$16,796,613 | \$18,049,553 |
| Liabilities | | | |
| Temporary Loans Payable | \$0 | \$0 | \$0 |
| Payable to Other Governments | 45,448 | 23,310 | 198,615 |
| Accounts Payable & Accrued Liabilities | 749,760 | 1,097,731 | 755,563 |
| Deposit Liabilities | 309,896 | 312,160 | 256,068 |
| Deferred Revenue | 724,803 | 589,868 | 1,362,034 |
| Long Term Debt | 6,795,124 | 4,317,740 | 4,687,892 |
| Other Current Liabilities | 0 | 0 | 0 |
| Other Long Term Liabilities | 0 | 0 | 0 |
| Total Liabilities | \$8,625,031 | \$6,340,809 | \$7,260,172 |
| Net Financial Assets (Net Debt) | \$4,857,223 | \$10,455,804 | \$10,789,381 |
| Non-Financial Assets | | | |
| Tangible Capital Assets | \$53,521,310 | \$47,473,086 | \$44,957,551 |
| Inventory for Consumption | 298,728 | 292,585 | 288,931 |
| Prepaid Expenses | 0 | 0 | 10,816 |
| Total Non-Financial Assets | \$53,820,038 | \$47,765,671 | \$45,257,298 |
| Accumulated Surplus | \$58,677,261 | \$58,221,475 | \$56,046,679 |



Created on 6/27/2025 12:52:46PM

| Town of Fort Macleod | | Μ | unicipal Code: 0115 |
|-----------------------------------|-------------|-------------|---------------------|
| Accumulated Surplus | <u>2021</u> | <u>2020</u> | <u>2019</u> |
| Unrestricted Surplus | 1,936,509 | 1,935,334 | 1,920,032 |
| Restricted Surplus | 8,974,101 | 11,979,197 | 12,597,804 |
| Equity in Tangible Capital Assets | 47,766,651 | 44,306,944 | 41,528,843 |

| | <u>2021</u> | <u>2020</u> | <u>2019</u> |
|------------------------|-------------|-------------|-------------|
| Debt Limit Information | | | |
| Debt limit | 11,502,821 | 11,529,941 | 16,744,451 |
| Actual debt | 6,795,124 | 4,317,740 | 4,687,892 |
| Debt servicing limit | 1,917,137 | 1,921,657 | 2,790,742 |
| Actual servicing | 763,641 | 511,191 | 511,191 |
| | | | |
| Education Taxes | 1,076,090 | 1,023,458 | 1,005,654 |

lberta Government

Property Tax Rates Profile

Created on 6/27/2025 12:53:41PM

Municipal Code:

Property Tax Rates (expressed in mills)



1berta

Government

Created on 6/27/2025 12:54:50PM

| Town of Fort Macleod | | | Municipal Code: 0115 |
|---|---------------------------|----------------------------|----------------------|
| | <u>2024</u> | <u>2023</u> | <u>2022</u> |
| Equalized Assessment | | | |
| Residential | \$339,266,531 | \$295,275,224 | \$270,399,151 |
| Farmland | 274,010 | 274,140 | 180,190 |
| Non-residential | 124,566,433 | 99,371,698 | 94,026,298 |
| Non-residential linear | 15,450,540 | 14,599,920 | 13,476,040 |
| Non-residential railway | 0 | 0 | 0 |
| Non-res. co-generating M&E | 0 | 0 | 0 |
| Machinery and equipment | 1,955,020 | 1,911,520 | 1,890,510 |
| Total = | \$481,512,534 | \$411,432,502 | \$379,972,189 |
| Equalized municipal tax rates* | 0 | 0 | 0.0079 |
| * The formula is to divide prior year's Municipal | Property Taxes by current | year's Total Equalized Ass | essment |
| Assessment Statistics | | | |
| Total assessment services cost | \$0 | \$0 | \$0 |
| Number of Asst. Complaints Heard by Assessment Review Board | 0 | 0 | 0 |

| Govern | nment | | Location and History Profile Created on 6/27/2025 12:47:22PM | | |
|---|---|--|--|---|-------|
| Town o | f Fox C | reek | | Municipal Code | e: 01 |
| _ocation D | escriptio | l | View Location Map (url to the pdf location map) | | |
| Twp | Rge | Mer | Longitud | le Latitude | |
| 62 | 19 | W5 | 116°4 | 8' 54°24' | |
| ncorporati | on Histor | y | District of Greenview No. 16 | | |
| ncorporati | on Histor | y | District of Greenview No. 16 <u>nt Search</u> (url to search results page of Annexation PDF's) |) | |
| Incorporati Municipal E | on Histor | y Docume | | | 983 |
| Incorporati Municipal E <u>Status</u> : | on Histor Boundary Tow | y Docume | nt Search (url to search results page of Annexation PDF's) | <u>e</u> : September 01, 19 | |
| Incorporati <u>Municipal E</u> <u>Status</u> : <u>Authority</u> : | on Histor Boundary Tow Orde Mar | y Docume n er in Cou 15, 198 | nt Search (url to search results page of Annexation PDF's) Effective Date uncil 40/83 3, p. 640 | <u>e</u> : September 01, 19 | |
| Incorporati <u>Municipal E</u> <u>Status</u> : <u>Authority</u> : <u>Gazette</u> : | on Histor Boundary Tow Orde Mar | y Docume n er in Cou 15, 198 | nt Search (url to search results page of Annexation PDF's) <u>Effective Date</u> uncil 40/83 <u>Authority Dat</u> | <u>e</u> : September 01, 19 | |
| Incorporati | on Histor Boundary Tow Orde Mar | y Docume n er in Cou 15, 198 ned as ti | nt Search (url to search results page of Annexation PDF's) Effective Date uncil 40/83 3, p. 640 | <u>e</u> : September 01, 19 <u>te</u> : January 12, 19 | 983 |
| Incorporati <u>Municipal E</u> <u>Status</u> : <u>Authority</u> : <u>Gazette</u> : <u>Comments</u> | on Histor Boundary Tow Orde Mar E: Forr Tow | y Docume n er in Cou 15, 198 ned as ti | nt Search (url to search results page of Annexation PDF's) Effective Date uncil 40/83 3, p. 640 he Town of Fox Creek. | <u>e</u> : September 01, 19 <u>te</u> : January 12, 19 <u>e</u> : July 19, 19 | 983 |
| Incorporati Municipal E Status: Authority: Gazette: Comments Status: | on Histor Boundary Tow Orde Mar <u>s</u> : Forr Tow Orde | y Docume n er in Cou 15, 198 ned as ti | nt Search (url to search results page of Annexation PDF's) Effective Date Authority Dat 3, p. 640 he Town of Fox Creek. Uncil 1405/67 | <u>e</u> : September 01, 19 <u>te</u> : January 12, 19 <u>e</u> : July 19, 19 | 983 |

The Municipal Profiles are a compilation of statistical, financial, and other information about municipalities in the Province of Alberta. The information is based on reports submitted and data made available to Alberta Municipal Affairs as of today. The Ministry is not responsible for the accuracy of the information. Users are encouraged to verify the accuracy of the information contained in the Municipal Profiles before relving on it



Contacts Profile

Created on 6/27/2025 12:49:15PM

Town of Fox Creek

Web Site: www.foxcreek.ca

Email: communications@foxcreek.ca

Hours of Operation:

8:00am-4:30pm Mon-Fri; 8:00am-1:00pm Fri

Mayor

Sheila Gilmour Email: sheila@foxcreek.ca

Councillors

Meesha Bainton Jim Hailes Brenda Burridge Kerri Hudson Eric Scott Doran Kimberly Ann Norman

Chief Administrative Officer

Kristen Milne Email: kristen@foxcreek.ca

MLA & Constituency

Honourable Todd Loewen, Central Peace-Notley

The Municipal Profiles are a compilation of statistical, financial, and other information about municipalities in the Province of Alberta. The information is based on reports submitted and data made available to Alberta Municipal Affairs as of today. The Ministry is not responsible for the accuracy of the information. Users are encouraged to verify the accuracy of the information contained in the Municipal Profiles before relying on it

Municipal Code: 0119

PO Box 149 Fox Creek, AB T0H 1P0 **Phone:** 780-622-3896 **Fax:** 780-622-4247



Statistics Profile Created on 6/27/2025 12:50:54PM

Town of Fox Creek

Municipal Code:0119

Membership in regional services commissions

Greenview Regional Waste Management Commission

| | <u>2020</u> | <u>2019</u> | <u>2018</u> | <u>2017</u> | <u>2016</u> |
|--|-------------|-------------|-------------|-------------|-------------|
| Population | | 2,589 | 1,971 | 1,971 | 2,112 |
| Total Full-Time Municipal Positions | 47 | 51 | 44 | 30 | 30 |
| Total Area of Municipality (Hectares) | 1,288.0 | 1,288.0 | 856.0 | 856.0 | 856.0 |
| Number of Hamlets (Specialized Municipalities & Municipal Districts Only) | | | | | |
| Length of all Open Roads Maintained (Kilometers) | 37.00 | 37.00 | 37.00 | 37.00 | 37.00 |
| Water Mains Length (Kilometers) | 40.00 | 40.00 | 40.00 | 40.00 | 42.00 |
| Wastewater Mains Length (Kilometers) | 33.00 | 33.00 | 33.00 | 33.00 | 18.00 |
| Storm Drainage Mains Length (Kilometers) | 9.90 | 9.90 | 9.90 | 9.90 | 15.00 |
| Number of Residences (Summer Villages Only) | | | | | |
| Number of Dwelling Units | 868 | 871 | 871 | 872 | 870 |



Created on 6/27/2025 12:52:46PM

Town of Fox Creek

2020 <u>2019</u> <u>2018</u> Assets \$14,314,049 \$21,260,493 \$19,732,224 Cash and Temporary Investments Taxes & Grants in Place of Taxes Receivable Current 615,392 490.335 359,631 Arrears 795,343 565,048 432,799 (395.051)(288, 473)(120,000)Allowance **Receivable From Other Governments** 5,785,702 6,278,185 8,292,258 Loans Receivable 0 0 0 Trade and Other Receivables 713,642 598,496 1,243,440 **Debt Charges Recoverable** 0 0 0 Inventories Held for Resale Land 2,927,043 2,549,121 1,095,833 Other 91,332 0 0 0 0 0 Long Term Investments 0 0 0 Other Current Assets 0 0 0 Other Long Term Assets **Total Financial Assets** \$31,702,564 \$29,924,936 \$25,709,342 Liabilities \$0 \$0 \$0 **Temporary Loans Payable** Payable to Other Governments 0 0 0 1,829,744 2,260,107 5,074,035 Accounts Payable & Accrued Liabilities **Deposit Liabilities** 533,906 543,718 514,730 **Deferred Revenue** 7,145,021 5,763,968 2,105,109 Long Term Debt 14,512,917 15,177,548 10,958,325 Other Current Liabilities 0 0 0 0 Other Long Term Liabilities 0 0 **Total Liabilities** \$24,021,588 \$23,745,341 \$18,652,199 \$7,680,976 \$6,179,595 \$7,057,143 Net Financial Assets (Net Debt) **Non-Financial Assets** \$86,211,884 \$86,176,663 \$83,623,474 **Tangible Capital Assets** Inventory for Consumption 0 0 0 19,796 3.098 Prepaid Expenses 69,376 **Total Non-Financial Assets** \$86,231,680 \$86,246,039 \$83,626,572 **Accumulated Surplus** \$93,912,656 \$92,425,634 \$90,683,715

The Municipal Profiles are a compilation of statistical, financial, and other information about municipalities in the Province of Alberta. The information is based on reports submitted and data made available to Alberta Municipal Affairs as of today. The Ministry is not responsible for the accuracy of the information. Users are encouraged to verify the accuracy of the information contained in the Municipal Profiles before relving on it

Municipal Code: 0119



Created on 6/27/2025 12:52:46PM

| Town of Fox Creek | | Μι | unicipal Code: 0119 |
|-----------------------------------|-------------|-------------|---------------------|
| | <u>2020</u> | <u>2019</u> | <u>2018</u> |
| Accumulated Surplus | | | |
| Unrestricted Surplus | 10,826,170 | 10,590,510 | 8,965,948 |
| Restricted Surplus | 11,387,519 | 10,836,009 | 9,052,618 |
| Equity in Tangible Capital Assets | 71,698,967 | 70,999,115 | 72,665,149 |

| | <u>2020</u> | <u>2019</u> | <u>2018</u> |
|------------------------|-------------|-------------|-------------|
| Debt Limit Information | | | |
| Debt limit | 15,570,113 | 17,495,811 | 17,615,666 |
| Actual debt | 14,512,917 | 15,177,548 | 10,958,325 |
| Debt servicing limit | 2,595,019 | 2,915,969 | 2,935,944 |
| Actual servicing | 1,123,686 | 1,123,686 | 149,024 |
| | | | |
| Education Taxes | 1,114,645 | 1,131,627 | 1,150,633 |

lberta Government

Property Tax Rates Profile

Created on 6/27/2025 12:53:41PM

Municipal Code:

Property Tax Rates (expressed in mills)

Assessment Profile

1berta

Government

Created on 6/27/2025 12:54:51PM

| Town of Fox Creek | | | Municipal Code: 0119 |
|---|---------------------------|----------------------------|----------------------|
| | <u>2024</u> | <u>2023</u> | <u>2022</u> |
| Equalized Assessment | | | |
| Residential | \$197,161,512 | \$191,497,508 | \$201,133,950 |
| Farmland | 0 | 0 | 0 |
| Non-residential | 145,226,152 | 131,081,232 | 142,646,631 |
| Non-residential linear | 8,083,310 | 6,989,300 | 7,106,710 |
| Non-residential railway | 0 | 0 | 0 |
| Non-res. co-generating M&E | 0 | 0 | 0 |
| Machinery and equipment | 118,970 | 62,650 | 64,200 |
| Total = | \$350,589,944 | \$329,630,690 | \$350,951,491 |
| Equalized municipal tax rates* | 0 | 0 | 0 |
| • * The formula is to divide prior year's Municipal | Property Taxes by current | year's Total Equalized Ass | sessment |
| Assessment Statistics | | | |
| Total assessment services cost | \$0 | \$0 | \$0 |
| Number of Asst. Complaints Heard by Assessment Review Board | 0 | 0 | 0 |

| Gove | rnment | | Location and History Profile Created on 6/27/2025 12:47:23PM | |
|--|---|--|---|--------------------|
| Town o | of Gibbo | ons | | Municipal Code: 01 |
| Location | Descriptio | n | View Location Map (url to the pdf location map) | |
| Twp | Rge | Mer | Longitude | e Latitude |
| 56 | 23 | W4 | 113°20 |)' 53°50' |
| Incorpora | ghbour: St | ry | | |
| Incorpora | tion Histo | ry | County ont Search (url to search results page of Annexation PDF's) | |
| Incorpora Municipal | tion Histo | r y Docume | nt <u>Search</u> (url to search results page of Annexation PDF's) | • |
| Incorpora <u>Municipal</u> <u>Status</u> : Authority | tion Histo Boundary Tow <u>r</u> : Ord | r y Docume n er in Cou | ant Search (url to search results page of Annexation PDF's) Effective Date uncil 333/77 Authority Date | • |
| Incorpora <u>Municipal</u> <u>Status</u> : <u>Authority</u> <u>Gazette</u> : | tion Histo Boundary Tow <u>r</u> : Ord Apr | r y Docume n er in Cou 30, 1977 | ant Search (url to search results page of Annexation PDF's) Uncil 333/77 7, p. 1071 | • |
| Incorpora <u>Municipal</u> <u>Status</u> : <u>Authority</u> <u>Gazette</u> : | tion Histo Boundary Tow <u>r</u> : Ord Apr | r y Docume n er in Cou 30, 1977 | ant Search (url to search results page of Annexation PDF's) Effective Date uncil 333/77 Authority Date | • |
| Incorpora | tion Histo Boundary Tow <u>r</u> : Ord Apr | r y Docume n er in Cou 30, 1977 med as t | ant Search (url to search results page of Annexation PDF's) Uncil 333/77 7, p. 1071 | e: March 29, 1977 |
| Incorpora <u>Municipal</u> <u>Status</u> : <u>Authority</u> <u>Gazette</u> : <u>Commen</u> | tion Histo Boundary Tow <u>r</u> : Ord Apr <u>ts</u> : Forn Villa | r y Docume n er in Cou 30, 1977 med as t | ent Search (url to search results page of Annexation PDF's) Effective Date Juncil 333/77 7, p. 1071 he Town of Gibbons. Effective Date | e: March 29, 1977 |
| Incorpora <u>Municipal</u> <u>Status</u> : <u>Authority</u> <u>Gazette</u> : <u>Commen</u> <u>Status</u> : | tion Histo Boundary Tow <u>r</u> : Ord Apr <u>ts</u> : Forn Villa <u>r</u> : Min | ry Docume n er in Cou 30, 1977 med as t nge | ent Search (url to search results page of Annexation PDF's) Effective Date Authority Date 7, p. 1071 he Town of Gibbons. Effective Date | e: March 29, 1977 |

The Municipal Profiles are a compilation of statistical, financial, and other information about municipalities in the Province of Alberta. The information is based on reports submitted and data made available to Alberta Municipal Affairs as of today. The Ministry is not responsible for the accuracy of the information. Users are encouraged to verify the accuracy of the information contained in the Municipal Profiles before relving on it



Contacts Profile

Created on 6/27/2025 12:49:16PM

Town of Gibbons

Web Site: www.gibbons.ca

Email: gov@gibbons.ca

Hours of Operation: 8:30am-4:30pm Mon-Fri

Interim Mayor Dale Yushchyshyn Email: dyushchyshyn@gibbons.ca

Councillors

Loraine Berry Jaycinth Julian Millante Amber Harris Norman Sandahl Willis Kozak Vacant

Interim Chief Administrative Officer

Eric Lowe Email: elowe@gibbons.ca

MLA & Constituency

Honourable Dale Nally, Morinville-St. Albert

The Municipal Profiles are a compilation of statistical, financial, and other information about municipalities in the Province of Alberta. The information is based on reports submitted and data made available to Alberta Municipal Affairs as of today. The Ministry is not responsible for the accuracy of the information. Users are encouraged to verify the accuracy of the information contained in the Municipal Profiles before relying on it

Municipal Code: 0124

PO Box 68 Gibbons, AB T0A 1N0 Phone: 780-923-3331 Fax: 780-923-3691



Statistics Profile Created on 6/27/2025 12:50:55PM

Town of Gibbons

Municipal Code:0124

Membership in regional services commissions

ARROW Utilities operating as ARROW Utilities

Capital Region Northeast Water Services Commission

Roseridge Waste Management Services Commission

| | <u>2021</u> | <u>2020</u> | <u>2019</u> | <u>2018</u> | <u>2017</u> |
|--|-------------|-------------|-------------|-------------|-------------|
| Population | | | 3,159 | 3,159 | 3,159 |
| Total Full-Time Municipal Positions | 25 | 25 | 20 | 20 | 20 |
| Total Area of Municipality (Hectares) | 959.0 | 959.0 | 959.0 | 939.7 | 750.7 |
| Number of Hamlets (Specialized Municipalities & Municipal Districts Only) | | | | | |
| Length of all Open Roads Maintained (Kilometers) | 28.29 | 28.29 | 28.29 | 28.29 | 27.31 |
| Water Mains Length (Kilometers) | 28.23 | 28.23 | 28.23 | 28.23 | 27.53 |
| Wastewater Mains Length (Kilometers) | 23.27 | 23.27 | 23.27 | 23.27 | 22.72 |
| Storm Drainage Mains Length (Kilometers) | 7.08 | 7.08 | 7.08 | 7.08 | 7.08 |
| Number of Residences (Summer Villages Only) | | | | | |
| Number of Dwelling Units | 1,247 | 1,244 | 1,244 | 1,238 | 1,238 |

berta Government

Created on 6/27/2025 12:52:47PM

Town of Gibbons

| Accesto | <u>2021</u> | <u>2020</u> | <u>2019</u> |
|---|---------------|---------------|---------------|
| Assets | ¢000.055 | ¢004.050 | ¢4 000 050 |
| Cash and Temporary Investments Taxes & Grants in Place of Taxes Receivable | \$269,355 | \$884,053 | \$1,286,658 |
| | 400 507 | 007 700 | 000 740 |
| Current | 166,587 | 227,708 | 230,748 |
| Arrears | 86,406 | 93,067 | 119,813 |
| Allowance | (5,000) | (5,000) | (5,000) |
| Receivable From Other Governments | 676,074 | 177,524 | 1,035,099 |
| Loans Receivable | 33,505 | 46,480 | 54,390 |
| Trade and Other Receivables | 385,729 | 303,832 | 327,921 |
| Debt Charges Recoverable | 0 | 0 | 0 |
| Inventories Held for Resale | 005 000 | 000 701 | 000 000 |
| Land | 925,980 | 923,761 | 908,968 |
| Other | 0 | 0 | 0 |
| Long Term Investments | 0 | 0 | 0 |
| Other Current Assets | 0 | 0 | 0 |
| Other Long Term Assets | 0 | 0 | 0 |
| Total Financial Assets — | \$2,538,636 | \$2,651,425 | \$3,958,597 |
| Temporary Loans Payable | \$975,828 | \$585,091 | \$0 |
| Payable to Other Governments | 0 | 0 | 0 |
| Accounts Payable & Accrued Liabilities | 853,468 | 311,499 | 425,645 |
| Deposit Liabilities | 44,167 | 35,697 | 46,818 |
| Deferred Revenue | 903,170 | 865,128 | 1,308,284 |
| Long Term Debt | 5,485,840 | 5,468,969 | 6,028,974 |
| Other Current Liabilities | 0 | 0 | 0 |
| Other Long Term Liabilities | 0 | 0 | 0 |
| Total Liabilities | \$8,262,473 | \$7,266,384 | \$7,809,721 |
| Net Financial Assets (Net Debt) | \$(5,723,837) | \$(4,614,959) | \$(3,851,124) |
| Non-Financial Assets | | | |
| Tangible Capital Assets | \$38,008,149 | \$36,676,870 | \$35,707,922 |
| Inventory for Consumption | 489,843 | 0 | 23,178 |
| Prepaid Expenses | 19,948 | 21,802 | 21,831 |
| Total Non-Financial Assets | \$38,517,940 | \$36,698,672 | \$35,752,931 |
| Accumulated Surplus | \$32,794,103 | \$32,083,713 | \$31,901,807 |

The Municipal Profiles are a compilation of statistical, financial, and other information about municipalities in the Province of Alberta. The information is based on reports submitted and data made available to Alberta Municipal Affairs as of today. The Ministry is not responsible for the accuracy of the information. Users are encouraged to verify the accuracy of the information contained in the Municipal Profiles before reliving on it

Municipal Code: 0124



Created on 6/27/2025 12:52:47PM

| Town of Gibbons | | Μι | unicipal Code: 0124 |
|-----------------------------------|-------------|-------------|---------------------|
| Accumulated Surplus | <u>2021</u> | <u>2020</u> | <u>2019</u> |
| Unrestricted Surplus | (325,621) | 156,178 | 0 |
| Restricted Surplus | 0 | 0 | 1,195,145 |
| Equity in Tangible Capital Assets | 33,119,724 | 31,927,535 | 30,706,662 |

| | <u>2021</u> | <u>2020</u> | <u>2019</u> |
|------------------------|-------------|-------------|-------------|
| Debt Limit Information | | | |
| Debt limit | 9,792,539 | 9,655,796 | 10,460,162 |
| Actual debt | 5,485,840 | 5,468,969 | 6,028,974 |
| Debt servicing limit | 1,632,090 | 1,609,299 | 1,743,360 |
| Actual servicing | 757,345 | 644,883 | 745,490 |
| | | | |
| Education Taxes | 1,014,379 | 989,267 | 1,012,199 |

lberta Government

Property Tax Rates Profile

Created on 6/27/2025 12:53:41PM

Municipal Code:

Property Tax Rates (expressed in mills)

1berta Government

Assessment Profile

Created on 6/27/2025 12:54:51PM

| Town of Gibbons | | | Municipal Code: 0124 |
|---|-----------------------------|----------------------------|----------------------|
| | <u>2024</u> | <u>2023</u> | <u>2022</u> |
| Equalized Assessment | | | |
| Residential | \$351,705,951 | \$342,586,445 | \$341,321,920 |
| Farmland | 297,250 | 297,250 | 297,250 |
| Non-residential | 27,285,170 | 26,570,516 | 26,268,042 |
| Non-residential linear | 4,286,990 | 4,116,980 | 4,030,200 |
| Non-residential railway | 0 | 0 | 0 |
| Non-res. co-generating M&E | 0 | 0 | 0 |
| Machinery and equipment | 668,240 | 661,390 | 653,880 |
| Total = | \$384,243,601 | \$374,232,581 | \$372,571,292 |
| Equalized municipal tax rates* | 0 | 0 | 0.0076 |
| * The formula is to divide prior year's Municipal | Property Taxes by current y | /ear's Total Equalized Ass | essment |
| Assessment Statistics | | | |
| Total assessment services cost | \$0 | \$0 | \$0 |
| Number of Asst. Complaints Heard by Assessment Review Board | 0 | 0 | 0 |

| Gover | nment | Created | on 6/27/2025 12:47:23PM | |
|---|--|--|---|--|
| Town o | of Grime | shaw | | Municipal Code: 01 |
| Location D |)escriptio | n <u>View Loo</u> | cation Map (url to the pdf location map) | |
| Twp | Rge | Mer | Longitude | Latitude |
| 83 | 23 | W5 | 117°36' | 56°11' |
| ncorporat | ion Histo | - | | |
| Incorporat | tion Histo Boundary | r y Document Search | (url to search results page of Annexation PDF's) | |
| Incorporat Municipal <u>Status</u> : | tion Histor Boundary Tow | r y Document Search n | (url to search results page of Annexation PDF's) <u>Effective Date</u> : | February 02, 1953 |
| Incorporat <u>Municipal</u> <u>Status</u> : <u>Authority</u> : | tion Histor Boundary Tow Ord | r y Document Search n er in Council 169/5 | (url to search results page of Annexation PDF's) <u>Effective Date</u> : | February 02, 1953 February 09, 1953 |
| Incorporat <u>Municipal</u> <u>Status</u> : <u>Authority</u> : <u>Gazette</u> : | tion Histor Boundary Tow Ord Feb | r y Document Search n er in Council 169/5 . 14, 1953, p. 203 | (url to search results page of Annexation PDF's) <u>Effective Date</u> : 53 <u>Authority Date</u> : | • |
| Incorporat <u>Municipal</u> <u>Status</u> : <u>Authority</u> : <u>Gazette</u> : | tion Histor Boundary Tow Ord Feb | r y Document Search n er in Council 169/5 | (url to search results page of Annexation PDF's) <u>Effective Date</u> : 53 <u>Authority Date</u> : | • |
| Incorporat | tion Histor Boundary Tow Ord Feb | r y Document Search n er in Council 169/5 . 14, 1953, p. 203 ned as the Town c | (url to search results page of Annexation PDF's) <u>Effective Date</u> : 53 <u>Authority Date</u> : | • |
| Incorporat <u>Municipal</u> <u>Status</u> : <u>Authority</u> : <u>Gazette</u> : <u>Comment</u> | tion Histor Boundary Tow Ord Feb <u>s</u> : Forn Villa | r y Document Search n er in Council 169/5 . 14, 1953, p. 203 ned as the Town c | <i>(url to search results page of Annexation PDF's)</i> <u>Effective Date</u> : 53 <u>Authority Date</u> : of Grimshaw. | February 09, 1953 |
| Incorporat Municipal Status: Authority: Gazette: Comment Status: | tion Histor Boundary Tow Ord Feb s: Forn Villa Min | r y Document Search n er in Council 169/5 . 14, 1953, p. 203 ned as the Town c | (<i>url to search results page of Annexation PDF's</i>) <u>Effective Date</u> : 53 <u>Authority Date</u> : of Grimshaw. <u>Effective Date</u> : | February 09, 1953 February 18, 1930 |



Contacts Profile

Created on 6/27/2025 12:49:16PM

Town of Grimshaw

Web Site: www.grimshaw.ca

Email: cao@grimshaw.ca

Hours of Operation: 8:30am-4:30pm Mon-Fri

Mayor

Wendy Wald Email: mayor@grimshaw.ca

Councillors

Lynn Florence Stacey Messner Steve Hennings Bob Regal Carmen Johnson Colleen Sklapsky

Chief Administrative Officer

Brian Allen Email: cao@grimshaw.ca

MLA & Constituency

Honourable Dan Williams, Peace River

The Municipal Profiles are a compilation of statistical, financial, and other information about municipalities in the Province of Alberta. The information is based on reports submitted and data made available to Alberta Municipal Affairs as of today. The Ministry is not responsible for the accuracy of the information. Users are encouraged to verify the accuracy of the information contained in the Municipal Profiles before relying on it

Municipal Code: 0137

PO Box 377 Grimshaw, AB T0H 1W0 **Phone:** 780-332-4626 **Fax:** 780-332-1250



Statistics Profile Created on 6/27/2025 12:50:55PM

Town of Grimshaw

Municipal Code:0137

Membership in regional services commissions

Long Lake Regional Waste Management Services Commission

| | <u>2021</u> | <u>2020</u> | <u>2019</u> | <u>2018</u> | <u>2017</u> |
|--|-------------|-------------|-------------|-------------|-------------|
| Population | | | 2,718 | 2,718 | 2,718 |
| Total Full-Time Municipal Positions | 19 | 19 | 19 | 19 | 18 |
| Total Area of Municipality (Hectares) | 637.0 | 637.0 | 637.0 | 636.6 | 636.6 |
| Number of Hamlets (Specialized Municipalities & Municipal Districts Only) | | | | | |
| Length of all Open Roads Maintained (Kilometers) | 44.63 | 44.63 | 44.63 | 44.63 | 44.63 |
| Water Mains Length (Kilometers) | 37.78 | 37.78 | 37.78 | 37.78 | 37.78 |
| Wastewater Mains Length (Kilometers) | 30.38 | 30.38 | 30.38 | 30.38 | 30.38 |
| Storm Drainage Mains Length (Kilometers) | | | | | |
| Number of Residences (Summer Villages Only) | | | | | |
| Number of Dwelling Units | 1,211 | 1,210 | 1,210 | 1,210 | 1,213 |



Municipal Code: 0137

Created on 6/27/2025 12:52:47PM

Town of Grimshaw

| • | <u>2021</u> | <u>2020</u> | <u>2019</u> |
|---|-------------------|--------------|--------------|
| Assets | AO 171 007 | | |
| Cash and Temporary Investments | \$6,471,667 | \$5,351,109 | \$5,484,881 |
| Taxes & Grants in Place of Taxes Receivable | | 450 500 | 105 707 |
| Current | 152,541 | 158,563 | 125,737 |
| Arrears | 74,358 | 103,581 | 118,281 |
| Allowance | 0 | 0 | 0 |
| Receivable From Other Governments | 1,403,209 | 951,936 | 235,265 |
| Loans Receivable | 0 | 0 | 0 |
| Trade and Other Receivables | 0 | 0 | 0 |
| Debt Charges Recoverable | 0 | 0 | 0 |
| Inventories Held for Resale | | | |
| Land | 97,464 | 98,096 | 66,223 |
| Other | 0 | 0 | 0 |
| Long Term Investments | 0 | 0 | 0 |
| Other Current Assets | 4,232 | 4,232 | 4,232 |
| Other Long Term Assets | 0 | 0 | 0 |
| Total Financial Assets — | \$8,203,471 | \$6,667,517 | \$6,034,619 |
| Temporary Loans Payable | \$0 | \$0 | \$0 |
| Payable to Other Governments | 0 | 0 | 0 |
| Accounts Payable & Accrued Liabilities | 520,511 | 348,391 | 575,712 |
| Deposit Liabilities | 3,803 | 3,803 | 3,803 |
| Deferred Revenue | 742,132 | 222,971 | 92,053 |
| Long Term Debt | 442,810 | 471,732 | 500,000 |
| Other Current Liabilities | 0 | 0 | 0 |
| Other Long Term Liabilities | 0 | 0 | 0 |
| Total Liabilities | \$1,709,256 | \$1,046,897 | \$1,171,568 |
| Net Financial Assets (Net Debt) | \$6,494,215 | \$5,620,620 | \$4,863,051 |
| Non-Financial Assets | | | |
| Tangible Capital Assets | \$24,961,103 | \$25,065,644 | \$25,148,113 |
| Inventory for Consumption | 0 | 0 | 0 |
| Prepaid Expenses | 150,808 | 119,817 | 112,521 |
| Total Non-Financial Assets | \$25,111,911 | \$25,185,461 | \$25,260,634 |
| Accumulated Surplus | \$31,606,126 | \$30,806,081 | \$30,123,685 |



Created on 6/27/2025 12:52:47PM

| Town of Grimshaw | | Μι | unicipal Code: 0137 |
|-----------------------------------|-------------|-------------|---------------------|
| | <u>2021</u> | <u>2020</u> | <u>2019</u> |
| Accumulated Surplus | | | |
| Unrestricted Surplus | 2,979,033 | 2,761,431 | 2,526,279 |
| Restricted Surplus | 4,108,800 | 3,450,738 | 2,949,293 |
| Equity in Tangible Capital Assets | 24,518,293 | 24,593,912 | 24,648,113 |

| | <u>2021</u> | <u>2020</u> | <u>2019</u> |
|------------------------|-------------|-------------|-------------|
| Debt Limit Information | | | |
| Debt limit | 9,079,022 | 8,125,950 | 8,429,472 |
| Actual debt | 442,810 | 471,732 | 500,000 |
| Debt servicing limit | 1,513,170 | 1,354,325 | 1,404,912 |
| Actual servicing | 39,597 | 39,597 | 0 |
| | | | |
| Education Taxes | 682,796 | 705,826 | 766,343 |

lberta Government

Property Tax Rates Profile

Created on 6/27/2025 12:53:42PM

Municipal Code:

Property Tax Rates (expressed in mills)



Assessment Profile

Created on 6/27/2025 12:54:51PM

| Town of Grimshaw | | | Municipal Code: 0137 |
|---|---------------|---------------|----------------------|
| | <u>2024</u> | <u>2023</u> | <u>2022</u> |
| Equalized Assessment | | | |
| Residential | \$210,196,578 | \$196,783,375 | \$198,538,878 |
| Farmland | 97,880 | 97,880 | 97,880 |
| Non-residential | 44,481,405 | 47,124,215 | 40,953,659 |
| Non-residential linear | 5,677,400 | 5,293,300 | 5,085,770 |
| Non-residential railway | 0 | 0 | 0 |
| Non-res. co-generating M&E | 0 | 0 | 0 |
| Machinery and equipment | 180,570 | 170,320 | 186,180 |
| Total = | \$260,633,833 | \$249,469,090 | \$244,862,367 |
| Equalized municipal tax rates* | 0 | 0 | 0.0096 |
| * The formula is to divide prior year's Municipal | | | |
| Assessment Statistics | | | |
| Total assessment services cost | \$0 | \$0 | \$0 |
| Number of Asst. Complaints Heard by Assessment Review Board | 0 | 0 | 0 |

| Gover | erta rnment | | Location and History Pro Created on 6/27/2025 12:47:23 | | |
|---|---|---|---|---|-------------------------------------|
| Town o | of Hann | а | | | Municipal Code: 01 |
| Location I | Descriptio | n | View Location Map (url to the pdf | ocation map) | |
| Twp 31 | Rge 14 | Mer W4 | | Longitude 111°54' | Latitude 51°38' |
| | ghbour: Sp | | eas Board | | |
| Incorpora | tion Histor | у | eas Board Int Search (url to search results pag | e of Annexation PDF's) | |
| Incorpora | tion Histor | 'y Docume | | e of Annexation PDF's) <u>Effective Date</u> : | April 14, 1914 |
| Incorpora <u>Municipal</u> <u>Status</u> : <u>Authority</u> | tion Histor Boundary Tow Prod | 'y Docume n clamation | n <u>t Search</u> (<i>url to search results pag</i> n Order in Council 400/14 | | April 14, 1914 April 16, 1914 |
| Incorpora <u>Municipal</u> <u>Status</u> : <u>Authority</u> <u>Gazette</u> : | tion Histor Boundary Tow : Proc | 'y Docume n clamation 30, 1914 | n <u>t Search</u> (<i>url to search results pag</i> n Order in Council 400/14 4, p. 311 | Effective Date: | • |
| Incorpora <u>Municipal</u> <u>Status</u> : <u>Authority</u> <u>Gazette</u> : | tion Histor Boundary Tow : Proc | 'y Docume n clamation 30, 1914 | n <u>t Search</u> (<i>url to search results pag</i> n Order in Council 400/14 | Effective Date: | • |
| Incorpora <u>Municipal</u> <u>Status</u> : <u>Authority</u> | tion Histor Boundary Tow : Proc | 'y Docume n clamation 30, 1914 cted as t | n <u>t Search</u> (<i>url to search results pag</i> n Order in Council 400/14 4, p. 311 | Effective Date: | • |
| Incorpora <u>Municipal</u> <u>Status</u> : <u>Authority</u> <u>Gazette</u> : <u>Comment</u> | tion Histor Boundary Tow : Proc Apr ts: Erec Villa | 'y Docume n clamation 30, 1914 cted as t | n <u>t Search</u> (<i>url to search results pag</i> n Order in Council 400/14 4, p. 311 | Effective Date: Authority Date: | April 16, 1914 |
| Incorpora <u>Municipal</u> <u>Status</u> : <u>Authority</u> <u>Gazette</u> : <u>Comment</u> <u>Status</u> : | tion Histor Boundary Tow : Proo Apr ts: Erec ts: Erec Villa : Ord | Docume n clamation 30, 1914 cted as t ge er in Cou 15, 1913 | n <u>t Search</u> <i>(url to search results pag</i> n Order in Council 400/14 4, p. 311 he Town of Hanna. uncil 1173/12 | Effective Date: Authority Date: Effective Date: | April 16, 1914 December 31, 1912 |

The Municipal Profiles are a compilation of statistical, financial, and other information about municipalities in the Province of Alberta. The information is based on reports submitted and data made available to Alberta Municipal Affairs as of today. The Ministry is not responsible for the accuracy of the information. Users are encouraged to verify the accuracy of the information contained in the Municipal Profiles before relving on it



Contacts Profile

Created on 6/27/2025 12:49:16PM

Town of Hanna

Web Site: www.hanna.ca

Email: admin@hanna.ca

Hours of Operation: 8:30am-4:30pm Mon-Fri

Mayor

Danny Povaschuk Email: dpovaschuk@hanna.ca

Councillors

Sandra Beaudoin Kyle Olsen Fred Crowle Vernon Thuroo Sandra C. Murphy Angie Warwick

Chief Administrative Officer

Matthew Norburn Email: mnorburn@hanna.ca

MLA & Constituency

Honourable Nate Horner, Drumheller-Stettler

The Municipal Profiles are a compilation of statistical, financial, and other information about municipalities in the Province of Alberta. The information is based on reports submitted and data made available to Alberta Municipal Affairs as of today. The Ministry is not responsible for the accuracy of the information. Users are encouraged to verify the accuracy of the information contained in the Municipal Profiles before relying on it

Municipal Code: 0141

PO Box 430 Hanna, AB TOJ 1P0 Phone: 403-854-4433 Fax: 403-854-2772



Statistics Profile Created on 6/27/2025 12:50:55PM

Town of Hanna

Municipal Code:0141

Membership in regional services commissions

Big Country Waste Management Services Commission Henry Kroeger Regional Water Services Commission

| | <u>2021</u> | <u>2020</u> | <u>2019</u> | <u>2018</u> | <u>2017</u> |
|--|-------------|-------------|-------------|-------------|-------------|
| Population | | | 2,559 | 2,559 | 2,559 |
| Total Full-Time Municipal Positions | 23 | 24 | 24 | 24 | 24 |
| Total Area of Municipality (Hectares) | 908.0 | 908.0 | 908.0 | 876.2 | 876.2 |
| Number of Hamlets (Specialized Municipalities & Municipal Districts Only) | | | | | |
| Length of all Open Roads Maintained (Kilometers) | 34.73 | 34.73 | 34.64 | 34.64 | 34.64 |
| Water Mains Length (Kilometers) | 38.09 | 40.01 | 40.01 | 40.01 | 40.01 |
| Wastewater Mains Length (Kilometers) | 29.28 | 29.28 | 29.28 | 29.28 | 29.28 |
| Storm Drainage Mains Length (Kilometers) | 13.88 | 13.88 | 13.88 | 13.88 | 13.88 |
| Number of Residences (Summer Villages Only) | | | | | |
| Number of Dwelling Units | 1,383 | 1,384 | 1,380 | 1,382 | 1,382 |

nonta 1

Created on 6/27/2025 12:52:47PM

Town of Hanna

2021 2020 <u>2019</u> Assets \$3,451,631 \$4,895,188 \$4,568,578 Cash and Temporary Investments Taxes & Grants in Place of Taxes Receivable Current 48,960 132,487 196,386 Arrears 45,208 163,502 175,490 0 0 0 Allowance 1,341,707 1,042,141 277,892 **Receivable From Other Governments** 68,000 88,000 Loans Receivable 0 Trade and Other Receivables 810,433 453,815 537,998 **Debt Charges Recoverable** 0 0 0 Inventories Held for Resale Land 1,245,862 1,406,264 1,979,000 Other 0 0 0 1,794,437 1,995,984 1,826,983 Long Term Investments 0 0 0 Other Current Assets 0 0 0 Other Long Term Assets **Total Financial Assets** \$10,181,795 \$8,713,824 \$9,650,327 Liabilities \$0 \$0 \$0 **Temporary Loans Payable** Payable to Other Governments 0 0 0 189,195 280,743 300,822 Accounts Payable & Accrued Liabilities **Deposit Liabilities** 12,383 9,258 6,981 **Deferred Revenue** 1,964,314 679,108 1,945,929 Long Term Debt 308,870 257,633 283,954 Other Current Liabilities 324,851 324,732 343,036 Other Long Term Liabilities 0 0 0 **Total Liabilities** \$2,748,376 \$1,596,099 \$2,887,334 \$7,433,419 \$7,117,725 \$6,762,993 Net Financial Assets (Net Debt) **Non-Financial Assets Tangible Capital Assets** \$30,318,036 \$30,890,624 \$29,496,186 Inventory for Consumption 0 0 0 279 Prepaid Expenses 247 807 **Total Non-Financial Assets** \$30,377,991 \$30,890,903 \$29,496,993 Accumulated Surplus \$37,811,410 \$38,008,628 \$36,259,986

The Municipal Profiles are a compilation of statistical, financial, and other information about municipalities in the Province of Alberta. The information is based on reports submitted and data made available to Alberta Municipal Affairs as of today. The Ministry is not responsible for the accuracy of the information. Users are encouraged to verify the accuracy of the information contained in the Municipal Profiles before relving on it

Municipal Code: 0141



Created on 6/27/2025 12:52:47PM

| Town of Hanna | | Μι | inicipal Code: 0141 |
|-----------------------------------|-------------|-------------|---------------------|
| | <u>2021</u> | <u>2020</u> | <u>2019</u> |
| Accumulated Surplus | | | |
| Unrestricted Surplus | 5,290,232 | 5,255,458 | 5,079,670 |
| Restricted Surplus | 2,460,775 | 2,146,500 | 1,993,000 |
| Equity in Tangible Capital Assets | 30,060,403 | 30,606,670 | 29,187,316 |

| | <u>2021</u> | <u>2020</u> | <u>2019</u> |
|------------------------|-------------|-------------|-------------|
| Debt Limit Information | | | |
| Debt limit | 10,606,455 | 10,430,907 | 10,196,081 |
| Actual debt | 257,633 | 283,954 | 308,870 |
| Debt servicing limit | 1,767,743 | 1,738,485 | 1,699,347 |
| Actual servicing | 41,282 | 41,282 | 41,282 |
| | | | |
| Education Taxes | 668,717 | 665,935 | 674,452 |

lberta Government

Property Tax Rates Profile

Created on 6/27/2025 12:53:42PM

Municipal Code:

Property Tax Rates (expressed in mills)

1berta Government

Assessment Profile

Created on 6/27/2025 12:54:52PM

| Town of Hanna | | | Municipal Code: 0141 |
|---|---------------|----------------------------|----------------------|
| | <u>2024</u> | <u>2023</u> | <u>2022</u> |
| Equalized Assessment | | | |
| Residential | \$167,855,231 | \$168,066,785 | \$166,543,227 |
| Farmland | 94,630 | 94,630 | 94,630 |
| Non-residential | 54,224,114 | 53,710,908 | 51,205,931 |
| Non-residential linear | 8,293,290 | 7,805,490 | 7,790,690 |
| Non-residential railway | 0 | 0 | 0 |
| Non-res. co-generating M&E | 0 | 0 | 0 |
| Machinery and equipment | 1,348,660 | 1,393,760 | 1,505,650 |
| Total = | \$231,815,925 | \$231,071,573 | \$227,140,128 |
| Equalized municipal tax rates* | 0 | 0 | 0.0122 |
| * The formula is to divide prior year's Municipal | | year's Total Equalized Ass | essment |
| Assessment Statistics | | | |
| Total assessment services cost | \$0 | \$0 | \$0 |
| Number of Asst. Complaints Heard by Assessment Review Board | 0 | 0 | 0 |

| Gover | nment | | Location and History Profile Created on 6/27/2025 12:47:24PM | |
|---|--|--|--|--|
| Town c | of Hardi | sty | | Municipal Code: 01 |
| Location D | Descriptio | n <u>\</u> | View Location Map (url to the pdf location map) | |
| Twp | Rge | Mer | Longitude | Latitude |
| 43 | 9 | W4 | 111°18' | 52°40' |
| Incorporat | tion Histor | ry | | |
| Incorporat Municipal | tion Histor Boundary | r y Document | t <u>Search</u> (url to search results page of Annexation PDF's) | |
| <u>Status</u> : | tion Histor Boundary Tow | r y Document n | t <u>Search</u> (url to search results page of Annexation PDF's) <u>Effective Date</u> : | November 09, 1910 |
| Incorporat <u>Municipal</u> <u>Status</u> : <u>Authority</u> : | tion Histor Boundary Tow : Mini | r y Document n sterial Orc | t <u>Search</u> (url to search results page of Annexation PDF's) <u>Effective Date</u> : der <u>Authority Date</u> : | November 09, 1910 November 09, 1910 |
| Incorporat Municipal Status: Authority: Gazette: | tion Histor Boundary Tow : Mini Dec | r y Document n sterial Orc 15, 1910, | t <u>Search</u> (url to search results page of Annexation PDF's) <u>Effective Date</u> : der <u>Authority Date</u> : , p. 657 | |
| Incorporat <u>Municipal</u> <u>Status</u> : <u>Authority</u> : | tion Histor Boundary Tow : Mini Dec | r y Document n sterial Orc 15, 1910, | t <u>Search</u> (url to search results page of Annexation PDF's) <u>Effective Date</u> : der <u>Authority Date</u> : | |
| Incorporat Municipal Status: Authority: Gazette: | tion Histor Boundary Tow : Mini Dec | r y Document n sterial Orc 15, 1910, prporated a | t <u>Search</u> (url to search results page of Annexation PDF's) <u>Effective Date</u> : der <u>Authority Date</u> : , p. 657 | November 09, 1910 |
| Incorporat <u>Municipal</u> <u>Status</u> : <u>Authority</u> : <u>Gazette</u> : <u>Comment</u> | tion Histor Boundary Tow : Mini Dec <u>s</u> : Inco Villa | ry Document n sterial Orc 15, 1910, prporated a | t <u>Search</u> (url to search results page of Annexation PDF's) <u>Effective Date</u> : der <u>Authority Date</u> : , p. 657 as the Town of Hardisty | |
| Incorporat Municipal Status: Authority: Gazette: Comment Status: | tion Histor Boundary Tow : Mini Dec <u>s</u> : Inco Villa : Ord | n sterial Orc 15, 1910, prporated a ge er in Coun 31, 1906 | t Search (url to search results page of Annexation PDF's) der , p. 657 as the Town of Hardisty hcil 673/06 <u>Effective Date</u> : <u>Authority Date</u> : <u>Authority Date</u> : <u>Authority Date</u> : | November 09, 1910 December 11, 1906 |



Contacts Profile

Created on 6/27/2025 12:49:17PM

Town of Hardisty

Web Site: <u>www.hardisty.ca</u> Email: payments@hardisty.ca

Hours of Operation:

9:00am-4:30pm Mon-Fri

Mayor

Wayne Jackson Email: w.jackson@hardisty.ca

Councillors

Brett William Baumgartner Christine Ruzicka Wade Kroening

Julianne Dawn Pasztor

Chief Administrative Officer

Bobbi Usselman Email: bobbi@hardisty.ca

MLA & Constituency

Jackie Lovely, Camrose

The Municipal Profiles are a compilation of statistical, financial, and other information about municipalities in the Province of Alberta. The information is based on reports submitted and data made available to Alberta Municipal Affairs as of today. The Ministry is not responsible for the accuracy of the information. Users are encouraged to verify the accuracy of the information contained in the Municipal Profiles before relying on it

Municipal Code: 0143

PO Box 10 Hardisty, AB T0B 1V0 Phone: 780-888-3623 Fax: 780-888-2200



Statistics Profile Created on 6/27/2025 12:50:55PM

Town of Hardisty

Municipal Code:0143

Membership in regional services commissions

(None)

| | <u>2021</u> | <u>2020</u> | <u>2019</u> | <u>2018</u> | <u>2017</u> |
|--|-------------|-------------|-------------|-------------|-------------|
| Population | | | 554 | 554 | 554 |
| Total Full-Time Municipal Positions | 5 | 4 | 4 | 4 | 3 |
| Total Area of Municipality (Hectares) | 510.0 | 510.0 | 510.0 | 416.0 | 416.0 |
| Number of Hamlets (Specialized Municipalities & Municipal Districts Only) | | | | | |
| Length of all Open Roads Maintained (Kilometers) | 21.00 | 21.00 | 21.00 | 21.00 | 21.00 |
| Water Mains Length (Kilometers) | 10.00 | 10.00 | 10.00 | 10.00 | 10.00 |
| Wastewater Mains Length (Kilometers) | 12.00 | 12.00 | 12.00 | 12.00 | 11.00 |
| Storm Drainage Mains Length (Kilometers) | 3.00 | 3.00 | 3.00 | 3.00 | 1.00 |
| Number of Residences (Summer Villages Only) | | | | | |
| Number of Dwelling Units | 393 | 393 | 393 | 393 | 393 |

lberta Government

Municipal Code: 0143

Created on 6/27/2025 12:52:47PM

Town of Hardisty

| Acceto | <u>2021</u> | <u>2020</u> | <u>2019</u> |
|---|-------------------------|--------------------------|---|
| Assets | \$4,051,710 | \$3,142,855 | \$1,779,662 |
| Cash and Temporary Investments Taxes & Grants in Place of Taxes Receivable | φ 4 ,051,710 | φ3, 1 4 2,000 | \$1, <i>11</i> 9,002 |
| | 96,679 | 61,685 | 52,050 |
| Current Arrears | 109,377 | 97,216 | 115,963 |
| Allowance | (24,596) | (24,596) | (24,596) |
| Receivable From Other Governments | 440,514 | 495,812 | 920,946 |
| Loans Receivable | 0 | 80,109 | 78,569 |
| Trade and Other Receivables | 82,103 | 141,206 | 70,000 |
| Debt Charges Recoverable | 0 | 0 | 0 |
| Inventories Held for Resale | Ŭ | 0 | 0 |
| Land | 106,658 | 106,413 | 106,168 |
| Other | 65,920 | 67,172 | 68,277 |
| Long Term Investments | 0 | 0 | 0 |
| Other Current Assets | 63,898 | 0 | 0 |
| Other Long Term Assets | 0 | 0 | 0 |
| Total Financial Assets | \$4,992,263 | \$4,167,872 | \$3,168,953 |
| Liabilities — | | · · · · · | ,,,,,,,,,,,,,,,,,,,,,,,,,,,,,,,,,,,,,,, |
| Temporary Loans Payable | \$0 | \$0 | \$0 |
| Payable to Other Governments | 0 | 0 | 0 |
| Accounts Payable & Accrued Liabilities | 119,067 | 163,879 | 198,254 |
| Deposit Liabilities | 24,141 | 47,397 | 125,129 |
| Deferred Revenue | 784,464 | 430,672 | 103,410 |
| Long Term Debt | 39,914 | 54,602 | 68,610 |
| Other Current Liabilities | 0 | 0 | 0 |
| Other Long Term Liabilities | 0 | 0 | 0 |
| Total Liabilities | \$967,586 | \$696,550 | \$495,403 |
| Net Financial Assets (Net Debt) | \$4,024,677 | \$3,471,322 | \$2,673,550 |
| Non-Financial Assets | | | |
| Tangible Capital Assets | \$8,186,670 | \$8,400,406 | \$8,512,164 |
| Inventory for Consumption | 0 | 0 | 0 |
| Prepaid Expenses | 0 | 0 | 0 |
| Total Non-Financial Assets | \$8,186,670 | \$8,400,406 | \$8,512,164 |
| Accumulated Surplus | <u>\$12,211,347</u> | <u>\$11,871,728</u> | \$11,185,714 |



Created on 6/27/2025 12:52:47PM

| Town of Hardisty | | Mu | nicipal Code: 0143 |
|-----------------------------------|-------------|-------------|--------------------|
| | <u>2021</u> | <u>2020</u> | <u>2019</u> |
| Accumulated Surplus | | | |
| Unrestricted Surplus | 2,231,875 | 1,981,829 | 1,491,887 |
| Restricted Surplus | 1,832,716 | 1,544,095 | 1,250,273 |
| Equity in Tangible Capital Assets | 8,146,756 | 8,345,804 | 8,443,554 |

| | <u>2021</u> | <u>2020</u> | <u>2019</u> |
|------------------------|-------------|-------------|-------------|
| Debt Limit Information | | | |
| Debt limit | 3,248,085 | 3,368,102 | 3,203,343 |
| Actual debt | 39,914 | 54,602 | 68,610 |
| Debt servicing limit | 541,348 | 561,350 | 533,891 |
| Actual servicing | 17,132 | 17,132 | 17,132 |
| | | | |
| Education Taxes | 289,597 | 299,782 | 297,621 |

lberta Government

Property Tax Rates Profile

Created on 6/27/2025 12:53:42PM

Municipal Code:

Property Tax Rates (expressed in mills)

1berta Government

Assessment Profile

Created on 6/27/2025 12:54:52PM

| Town of Hardisty | | Ν | Iunicipal Code: 0143 |
|---|-----------------------------|----------------------------|----------------------|
| | <u>2024</u> | <u>2023</u> | <u>2022</u> |
| Equalized Assessment | | | |
| Residential | \$68,324,590 | \$70,659,306 | \$69,314,640 |
| Farmland | 22,480 | 22,480 | 22,480 |
| Non-residential | 28,163,361 | 27,550,784 | 27,460,354 |
| Non-residential linear | 1,724,770 | 1,616,140 | 1,675,690 |
| Non-residential railway | 0 | 0 | 0 |
| Non-res. co-generating M&E | 0 | 0 | 0 |
| Machinery and equipment | 12,790 | 12,010 | 12,090 |
| Total = | \$98,247,991 | \$99,860,720 | \$98,485,254 |
| Equalized municipal tax rates* | 0 | 0 | 0.0107 |
| * The formula is to divide prior year's Municipal | Property Taxes by current y | ear's Total Equalized Asse | essment |
| Assessment Statistics | | | |
| Total assessment services cost | \$0 | \$0 | \$0 |
| Number of Asst. Complaints Heard by Assessment Review Board | 0 | 0 | 0 |

| Abe Govern | ment | | Location and History Profile Created on 6/27/2025 12:47:24PM | | |
|---|---|--|---|---|---------------------------------------|
| Town of | ⁻ High I | Level | | | Municipal Code: 01 |
| Location De | escriptior | า | View Location Map (url to the pdf location r | map) | |
| Twp 110 | Rge 19 | Mer W5 | | Longitude 117°8' | Latitude 58°31' |
| | | | County | | |
| Incorporati Municipal E | on Histor | 'y Documer | County nt Search (url to search results page of Anne | | August 24, 4000 |
| Incorporati Municipal E <u>Status</u> : | on Histor Soundary | 'y Documer n | nt <u>Search</u> (url to search results page of Anne | Effective Date: | August 31, 1983 |
| <u>Status</u> : <u>Authority</u> : | on Histor Coundary Tow Orde | 'y Documer n er in Cou | | | August 31, 1983 September 01, 1983 |
| Incorporati <u>Municipal E</u> <u>Status</u> : <u>Authority</u> : <u>Gazette</u> : | on Histor oundary I Town Orde No (| y Documer n er in Cou Gazette. | nt <u>Search</u> (url to search results page of Anne | Effective Date: | • |
| Incorporati Municipal E <u>Status</u> : | on Histor oundary I Town Orde No (| y Documer n er in Cou Gazette. ned as th | nt <u>Search</u> (url to search results page of Anne Incil 750/83 | Effective Date: | • |
| Incorporati <u>Municipal E</u> <u>Status</u> : <u>Authority</u> : <u>Gazette</u> : <u>Comments</u> | on Histor Town Orde No C : Forr | y Documer n er in Cou Gazette. ned as th n | nt <u>Search</u> (url to search results page of Anne Incil 750/83 | Effective Date: Authority Date: | September 01, 1983 |
| Incorporati Municipal E Status: Authority: Gazette: Comments Status: | on Histor Town Orde No C : Forr Town Orde | y Documer n er in Cou Gazette. ned as th n er in Cou | n <u>t Search</u> (<i>url to search results page of Anne</i> Incil 750/83 ne Town of High Level. | Effective Date: Authority Date: Effective Date: | September 01, 1983 June 01, 1965 |

The Municipal Profiles are a compilation of statistical, financial, and other information about municipalities in the Province of Alberta. The information is based on reports submitted and data made available to Alberta Municipal Affairs as of today. The Ministry is not responsible for the accuracy of the information. Users are encouraged to verify the accuracy of the information contained in the Municipal Profiles before relving on it



Contacts Profile

Created on 6/27/2025 12:49:17PM

Town of High Level

Municipal Code: 0146

10511 - 103 Street

Fax: 780-926-2899

High Level, AB T0H 1Z0 Phone: 780-926-2201

Web Site: <u>www.highlevel.ca</u> Email: town@highlevel.ca

Hours of Operation:

8:30am-4:30pm Mon-Fri

Mayor

Crystal McAteer Email: Mayor@highlevel.ca

Councillors

Brent Allan Anderson Boyd Ernest Langford Terrance Jessiman Mark Liboiron Joshua (Josh) Lambert Jan Welke

Chief Administrative Officer

Viviane Thoss Email: cao@highlevel.ca

MLA & Constituency

Honourable Dan Williams, Peace River



Statistics Profile Created on 6/27/2025 12:50:56PM

Town of High Level

Municipal Code:0146

Membership in regional services commissions

Mackenzie Regional Waste Management Commission

| | <u>2021</u> | <u>2020</u> | <u>2019</u> | <u>2018</u> | <u>2017</u> |
|--|-------------|-------------|-------------|-------------|-------------|
| Population | | | 3,992 | 3,992 | 3,992 |
| Total Full-Time Municipal Positions | 49 | 44 | 42 | 49 | 47 |
| Total Area of Municipality (Hectares) | 2,106.0 | 2,106.0 | 2,106.0 | 2,085.6 | 2,085.6 |
| Number of Hamlets (Specialized Municipalities & Municipal Districts Only) | | | | | |
| Length of all Open Roads Maintained (Kilometers) | 69.41 | 69.41 | 69.41 | 69.41 | 69.41 |
| Water Mains Length (Kilometers) | 60.25 | 60.25 | 58.85 | 58.85 | 58.85 |
| Wastewater Mains Length (Kilometers) | 45.04 | 45.04 | 44.69 | 44.69 | 44.69 |
| Storm Drainage Mains Length (Kilometers) | 2.10 | 2.10 | 2.10 | 2.10 | 2.10 |
| Number of Residences (Summer Villages Only) | | | | | |
| Number of Dwelling Units | 1,467 | 1,324 | 1,324 | 1,324 | 1,322 |

1berta Government

Finance and Debt Limit Profile

Created on 6/27/2025 12:52:47PM

Town of High Level

| Assets | <u>2021</u> | <u>2020</u> | <u>2019</u> |
|---|--------------------------------------|---------------|---------------|
| Cash and Temporary Investments | \$347,720 | \$2,633,694 | \$324,929 |
| Taxes & Grants in Place of Taxes Receivable | <i>v</i> · · · <i>,</i> · <i>_</i> · | <i> </i> | <i> </i> |
| Current | 243,505 | 156,186 | 199,609 |
| Arrears | 0 | 131,762 | 160,813 |
| Allowance | 0 | 0 | 0 |
| Receivable From Other Governments | 4,316,191 | 3,463,397 | 5,561,512 |
| Loans Receivable | 0 | 0 | 0 |
| Trade and Other Receivables | 1,139,285 | 728,173 | 843,095 |
| Debt Charges Recoverable | 0 | 0 | 6,934 |
| Inventories Held for Resale | | | |
| Land | 0 | 0 | 0 |
| Other | 30,181 | 35,498 | 18,871 |
| Long Term Investments | 2,221,300 | 2,118,300 | 4,649,098 |
| Other Current Assets | 2,273,153 | 2,633,884 | 246,944 |
| Other Long Term Assets | 0 | 320,981 | 0 |
| Total Financial Assets | \$10,571,335 | \$12,221,875 | \$12,011,805 |
| Liabilities | | | |
| Temporary Loans Payable | \$0 | \$0 | \$0 |
| Payable to Other Governments | 0 | 0 | 274,462 |
| Accounts Payable & Accrued Liabilities | 1,693,324 | 2,301,342 | 1,126,382 |
| Deposit Liabilities | 29,945 | 30,313 | 30,463 |
| Deferred Revenue | 1,714,582 | 3,223,219 | 2,488,116 |
| Long Term Debt | 2,686,830 | 2,479,646 | 2,963,758 |
| Other Current Liabilities | 664,238 | 320,981 | 246,944 |
| Other Long Term Liabilities | 4,215,959 | 4,110,081 | 4,168,422 |
| Total Liabilities | \$11,004,878 | \$12,465,582 | \$11,298,547 |
| Net Financial Assets (Net Debt) | \$(433,543) | \$(243,707) | \$713,258 |
| Non-Financial Assets | | | |
| Tangible Capital Assets | \$106,855,387 | \$108,173,933 | \$109,745,064 |
| Inventory for Consumption | 137,525 | 157,301 | 163,355 |
| Prepaid Expenses | 190,726 | 236,272 | 249,586 |
| Total Non-Financial Assets | \$107,183,638 | \$108,567,506 | \$110,158,005 |
| Accumulated Surplus | \$106,750,095 | \$108,323,799 | \$110,871,263 |

The Municipal Profiles are a compilation of statistical, financial, and other information about municipalities in the Province of Alberta . The information is based on reports submitted and data made available to Alberta Municipal Affairs as of today. The Ministry is not responsible for the accuracy of the information. Users are encouraged to verify the accuracy of the information contained in the Municipal Profiles before relvina on it

Municipal Code: 0146



Created on 6/27/2025 12:52:47PM

| Town of High Level | | Μ | unicipal Code: 0146 |
|-----------------------------------|-------------|-------------|---------------------|
| | <u>2021</u> | <u>2020</u> | <u>2019</u> |
| Accumulated Surplus | | | |
| Unrestricted Surplus | (348,731) | (2,158,950) | (2,370,942) |
| Restricted Surplus | 2,930,269 | 4,788,462 | 6,460,899 |
| Equity in Tangible Capital Assets | 104,168,557 | 105,694,287 | 106,781,306 |

| | <u>2021</u> | <u>2020</u> | <u>2019</u> |
|------------------------|-------------|-------------|-------------|
| Debt Limit Information | | | |
| Debt limit | 19,116,272 | 17,647,179 | 18,730,955 |
| Actual debt | 2,686,830 | 2,479,646 | 2,963,758 |
| Debt servicing limit | 3,186,045 | 2,941,197 | 3,121,826 |
| Actual servicing | 606,336 | 599,870 | 605,474 |
| | | | |
| Education Taxes | 1,174,854 | 1,187,097 | 1,185,539 |

lberta Government

Property Tax Rates Profile

Created on 6/27/2025 12:53:42PM

Municipal Code:

Property Tax Rates (expressed in mills)

Assessment Profile

1berta

Government

Created on 6/27/2025 12:54:52PM

| Town of High Level | | | Municipal Code: 0146 |
|---|---------------|----------------------------|----------------------|
| | <u>2024</u> | <u>2023</u> | <u>2022</u> |
| Equalized Assessment | | | |
| Residential | \$252,944,866 | \$247,780,397 | \$243,031,367 |
| Farmland | 8,620 | 8,620 | 8,620 |
| Non-residential | 183,623,289 | 173,154,487 | 141,570,986 |
| Non-residential linear | 22,708,180 | 21,771,000 | 20,374,720 |
| Non-residential railway | 0 | 0 | 0 |
| Non-res. co-generating M&E | 0 | 0 | 0 |
| Machinery and equipment | 98,825,500 | 90,848,780 | 57,555,550 |
| Total = | \$558,110,455 | \$533,563,284 | \$462,541,243 |
| Equalized municipal tax rates* | 0 | 0 | 0.0108 |
| * The formula is to divide prior year's Municipal | | year's Total Equalized Ass | sessment |
| Assessment Statistics | | | |
| Total assessment services cost | \$0 | \$0 | \$0 |
| Number of Asst. Complaints Heard by Assessment Review Board | 0 | 0 | 0 |

| Albe | nta | | Location and History Pr Created on 6/27/2025 12:47:24 | | |
|---|--|---|---|---|--------------------------------------|
| Govern | | Prairie | | | Municipal Code: 04 |
| Location D | • | | View Location Map (url to the pda | location map) | Municipal Code: 01 |
| Twp 74 | Rge 17 | Mer W5 | | Longitude 116°29' | Latitude 55°26' |
| | | | County | | |
| ncorporat | ion Histor | у У | County <u>nt Search</u> (url to search results pa | ge of Annexation PDF's) | |
| Incorporati Municipal E | ion Histor | 'y Documer | | ge of Annexation PDF's) <u>Effective Date</u> : | January 10, 1950 |
| Rural neig Incorporati <u>Municipal E</u> <u>Status</u> : <u>Authority</u> : | ion Histor Boundary Tow | 'y Documer n | | - | January 10, 1950 January 10, 1950 |
| Incorporati Municipal E <u>Status</u> : | ion Histor Boundary Tow Proc Jan | y Documer n clamation 31, 1950 | n <u>t Search</u> (<i>url t</i> o search results pa Order in Council 19/50 p. 121 | Effective Date: | • |
| Incorporati Municipal E <u>Status</u> : <u>Authority</u> : <u>Gazette</u> : | ion Histor Boundary Tow Proo Jan | y Documer n clamation 31, 1950 | n <u>t Search</u> (<i>url t</i> o search results pa Order in Council 19/50 | Effective Date: | • |
| Incorporati <u>Municipal E</u> <u>Status</u> : <u>Authority</u> : | ion Histor Boundary Tow Proo Jan | y Documer n clamation 31, 1950 ned as th | n <u>t Search</u> (<i>url t</i> o search results pa Order in Council 19/50 p. 121 | Effective Date: | January 10, 1950 |
| Incorporati <u>Municipal E</u> <u>Status</u> : <u>Authority</u> : <u>Gazette</u> : <u>Comments</u> | ion Histor Boundary Tow Proc Jan <u>5</u> : Forr Villa | y Documer n clamation 31, 1950 ned as th | n <u>t Search</u> (url to search results pa Order in Council 19/50 p. 121 e Town of High Prairie. | Effective Date: Authority Date: | • |
| Incorporati Municipal E Status: Authority: Gazette: Comments Status: | ion Histor Boundary Tow Proo Jan Jan s: Forr Villa Mini Apr | y Documer n clamation 31, 1950 ned as th ge sterial Or 14, 1945 | n <u>t Search</u> <i>(url to search results pa</i> Order in Council 19/50 p. 121 e Town of High Prairie. | Effective Date: Authority Date: Effective Date: | January 10, 1950 April 06, 1945 |

The Municipal Profiles are a compilation of statistical, financial, and other information about municipalities in the Province of Alberta. The information is based on reports submitted and data made available to Alberta Municipal Affairs as of today. The Ministry is not responsible for the accuracy of the information. Users are encouraged to verify the accuracy of the information contained in the Municipal Profiles before relving on it



Contacts Profile

Created on 6/27/2025 12:49:18PM

Town of High Prairie

Web Site: <u>www.highprairie.ca</u> Email: cao@highprairie.ca

Hours of Operation: 8:30am-4:30pm Mon-Fri

Mayor Brian Panasiuk Email: mayor@highprairie.ca

Councillors

Donna Deynaka Judy Stenhouse John Samuel Dunn Robert James Waikle Sacha Fernandes Martens Therese N. Yacyshyn

Chief Administrative Officer

David Joy Email: cao@highprairie.ca

MLA & Constituency

Scott Sinclair, Lesser Slave Lake

The Municipal Profiles are a compilation of statistical, financial, and other information about municipalities in the Province of Alberta. The information is based on reports submitted and data made available to Alberta Municipal Affairs as of today. The Ministry is not responsible for the accuracy of the information. Users are encouraged to verify the accuracy of the information contained in the Municipal Profiles before relying on it

Municipal Code: 0147

PO Box 179 High Prairie, AB T0G 1E0 Phone: 780-523-3388 Fax: 780-523-5930



Statistics Profile Created on 6/27/2025 12:50:56PM

Town of High Prairie

Municipal Code:0147

Membership in regional services commissions

(None)

| | <u>2021</u> | <u>2020</u> | <u>2019</u> | <u>2018</u> | <u>2017</u> |
|--|-------------|-------------|-------------|-------------|-------------|
| Population | | | 2,564 | 2,564 | 2,564 |
| Total Full-Time Municipal Positions | 37 | 37 | 37 | 45 | 27 |
| Total Area of Municipality (Hectares) | 671.0 | 671.0 | 671.0 | 668.0 | 668.0 |
| Number of Hamlets (Specialized Municipalities & Municipal Districts Only) | | | | | |
| Length of all Open Roads Maintained (Kilometers) | 38.00 | 38.00 | 36.00 | 38.00 | 38.00 |
| Water Mains Length (Kilometers) | 27.50 | 27.50 | 27.50 | 27.50 | 27.50 |
| Wastewater Mains Length (Kilometers) | 24.50 | 24.50 | 24.50 | 24.50 | 24.50 |
| Storm Drainage Mains Length (Kilometers) | 9.00 | 9.00 | 9.00 | 9.00 | 9.00 |
| Number of Residences (Summer Villages Only) | | | | | |
| Number of Dwelling Units | 1,045 | 1,040 | 1,040 | 1,038 | 1,036 |

lberta Government

Created on 6/27/2025 12:52:48PM

Town of High Prairie

Municipal Code: 0147

| Accesta | <u>2021</u> | <u>2020</u> | <u>2019</u> |
|---|----------------|----------------|--------------|
| Assets | ¢0,000,000 | ¢7 602 742 | ¢6 600 100 |
| Cash and Temporary Investments | \$8,829,333 | \$7,693,743 | \$6,623,198 |
| Taxes & Grants in Place of Taxes Receivable | 160.075 | 262.962 | 100 000 |
| Current | 160,275 | 262,863 | 133,222 |
| Arrears | 141,205 | 141,205 | 29,539 |
| Allowance Receivable From Other Governments | 0 | (75,177) | 0 |
| | 376,186 0 | 773,621 0 | 2,133,373 |
| Loans Receivable | - | - | 0 |
| Trade and Other Receivables | 1,659,140 | 1,121,528 | 0 |
| Debt Charges Recoverable Inventories Held for Resale | 0 | 0 | 0 |
| | 0 | 0 | 54 029 |
| Land | - | - | 54,928 |
| Other | 0 | 0 | 0 |
| Long Term Investments | 1,080,444 0 | 1,062,022 0 | 869,571 |
| Other Current Assets | - | - | 0 |
| Other Long Term Assets | 0 | 0 | 0 |
| Total Financial Assets | \$12,246,583 | \$10,979,805 | \$9,843,831 |
| Temporary Loans Payable | \$0 | \$0 | \$0 |
| Payable to Other Governments | 146,255 | 0 | 0 |
| Accounts Payable & Accrued Liabilities | 1,190,762 | 1,746,537 | 1,529,673 |
| Deposit Liabilities | 185,039 | 128,389 | 128,499 |
| Deferred Revenue | 857,982 | 1,379,174 | 1,016,476 |
| Long Term Debt | 1,937,026 | 2,399,143 | 2,481,042 |
| Other Current Liabilities | 0 | 0 | 0 |
| Other Long Term Liabilities | 369,041 | 340,769 | 306,229 |
| Total Liabilities | \$4,686,105 | \$5,994,012 | \$5,461,919 |
| Net Financial Assets (Net Debt) | \$7,560,478 | \$4,985,793 | \$4,381,912 |
| Non-Financial Assets | | | |
| Tangible Capital Assets | \$45,440,963 | \$46,479,076 | \$46,742,422 |
| Inventory for Consumption | 211,570 | 203,114 | 177,162 |
| Prepaid Expenses | 16,623 | 28,928 | 5,752 |
| Total Non-Financial Assets | \$45,669,156 | \$46,711,118 | \$46,925,336 |
| Accumulated Surplus | \$53,229,634 | \$51,696,911 | \$51,307,248 |



Created on 6/27/2025 12:52:48PM

| Town of High Prairie | | Μι | unicipal Code: 0147 |
|-----------------------------------|-------------|-------------|---------------------|
| | <u>2021</u> | <u>2020</u> | <u>2019</u> |
| Accumulated Surplus | | | |
| Unrestricted Surplus | 5,869,807 | 4,698,410 | 6,406,751 |
| Restricted Surplus | 3,855,890 | 2,918,568 | 639,117 |
| Equity in Tangible Capital Assets | 43,503,937 | 44,079,933 | 44,261,380 |

| | <u>2021</u> | <u>2020</u> | <u>2019</u> |
|------------------------|-------------|-------------|-------------|
| Debt Limit Information | | | |
| Debt limit | 16,134,126 | 15,478,286 | 15,379,766 |
| Actual debt | 1,937,026 | 2,399,143 | 2,481,042 |
| Debt servicing limit | 2,689,021 | 2,579,714 | 2,563,294 |
| Actual servicing | 437,932 | 529,302 | 529,303 |
| | | | |
| Education Taxes | 863,926 | 833,485 | 801,608 |

lberta Government

Property Tax Rates Profile

Created on 6/27/2025 12:53:42PM

Municipal Code:

Property Tax Rates (expressed in mills)

Assessment Profile

1berta

Government

Created on 6/27/2025 12:54:53PM

| Town of High Prairie | | | Municipal Code: 0147 |
|---|-----------------------------|----------------------------|----------------------|
| | <u>2024</u> | <u>2023</u> | <u>2022</u> |
| Equalized Assessment | | | |
| Residential | \$180,766,626 | \$175,216,917 | \$175,233,938 |
| Farmland | 95,940 | 95,940 | 95,940 |
| Non-residential | 105,265,976 | 100,718,994 | 101,882,802 |
| Non-residential linear | 5,523,700 | 5,155,050 | 5,043,680 |
| Non-residential railway | 0 | 0 | 0 |
| Non-res. co-generating M&E | 0 | 0 | 0 |
| Machinery and equipment | 25,734,670 | 24,194,490 | 23,727,160 |
| Total = | \$317,386,912 | \$305,381,391 | \$305,983,520 |
| Equalized municipal tax rates* | 0 | 0 | 0.0124 |
| * The formula is to divide prior year's Municipal | Property Taxes by current y | year's Total Equalized Ass | sessment |
| Assessment Statistics | | | |
| Total assessment services cost | \$0 | \$0 | \$0 |
| Number of Asst. Complaints Heard by Assessment Review Board | 0 | 0 | 0 |

| Gover | nment | | tion and History Profile d on 6/27/2025 12:47:25PM | |
|---|--|---|--|--|
| Town o | f High | River | | Municipal Code: 01 |
| Location D |)escriptio | n <u>View L</u> | ocation Map (url to the pdf location map) | |
| Twp | Rge | Mer | Longitude | Latitude |
| 19 | 28 | W4 | 113°52' | 50°35' |
| Incorporat | ion Histo | - | ch (url to search results page of Appendion PDF's) | |
| Incorporat | ion Histo | 'y Document Sear | ch (url to search results page of Annexation PDF's) Effective Date: | February 12, 1906 |
| Incorporat | tion Histor Boundary Tow | 'y Document Sear | Effective Date: | February 12, 1906 February 15, 1906 |
| Incorporat Municipal | tion Histor Boundary Tow Ord | 'y Document Sear n | Effective Date: | • |
| Incorporat <u>Municipal</u> <u>Status</u> : <u>Authority</u> : <u>Gazette</u> : | tion Histor Boundary Tow Ord Feb | 'y Document Sear n er in Council 87/ | 06 <u>Effective Date</u> : <u>Authority Date</u> : | • |
| Incorporat <u>Municipal</u> <u>Status</u> : <u>Authority</u> : | tion Histor Boundary Tow Ord Feb | Y Document Sear n er in Council 87/ 28, 1906, p. 3 cted as the Towr | 06 <u>Effective Date</u> : <u>Authority Date</u> : | • |
| Incorporat <u>Municipal</u> <u>Status</u> : <u>Authority</u> : <u>Gazette</u> : <u>Comment</u> | tion Histor Boundary Tow Ord Feb s: Erec Villa Ord | Ty Document Sear n er in Council 87/ 28, 1906, p. 3 cted as the Towr ge er in Council 455 | 06 <u>Effective Date</u> : Authority Date: n of High River. <u>Effective Date</u> : | February 15, 1906 |
| Incorporat Municipal I Status: Authority: Gazette: Comment: Status: | tion Histor Boundary Tow Ord Feb s: Erec Villa Ord Dec | Ty Document Sear n er in Council 87/ 28, 1906, p. 3 cted as the Towr ge er in Council 45! 31, 1901, p. 3 | 06 Effective Date: Authority Date: n of High River. Effective Date: | February 15, 1906 December 05, 1901 |

The Municipal Profiles are a compilation of statistical, financial, and other information about municipalities in the Province of Alberta. The information is based on reports submitted and data made available to Alberta Municipal Affairs as of today. The Ministry is not responsible for the accuracy of the information. Users are encouraged to verify the accuracy of the information contained in the Municipal Profiles before relving on it



Contacts Profile

Created on 6/27/2025 12:49:18PM

Town of High River

Municipal Code: 0148

Fax: 403-652-2396

309B Macleod Trail SW

High River, AB T1V 1Z5 Phone: 403-652-2110

Web Site: <u>www.highriver.ca</u> Email: legislativeservices@highriver.ca

Hours of Operation:

8:30am-4:30pm Mon-Fri

Mayor

Craig L. Snodgrass Email: csnodgrass@highriver.ca

Councillors

Jamie (James) Barton Michael Nychyk

Jenny Jones Vacant Jamie Kinghorn Brenda Walsh

Chief Administrative Officer

Christopher Prosser Email: cprosser@highriver.ca

MLA & Constituency

Chelsae Petrovic, Livingstone-Macleod



Statistics Profile Created on 6/27/2025 12:50:56PM

Town of High River

Municipal Code:0148

Membership in regional services commissions

Foothills Regional Emergency Services Commission Foothills Regional Services Commission

| | <u>2021</u> | <u>2020</u> | <u>2019</u> | <u>2018</u> | <u>2017</u> |
|--|-------------|-------------|-------------|-------------|-------------|
| Population | | | 14,052 | 13,584 | 13,584 |
| Total Full-Time Municipal Positions | 154 | 125 | 125 | 142 | 138 |
| Total Area of Municipality (Hectares) | 2,302.0 | 2,200.0 | 2,200.0 | 2,202.3 | 2,202.3 |
| Number of Hamlets (Specialized Municipalities & Municipal Districts Only) | | | | | |
| Length of all Open Roads Maintained (Kilometers) | 98.45 | 96.36 | 96.36 | 95.45 | 94.44 |
| Water Mains Length (Kilometers) | 109.68 | 109.84 | 109.84 | 111.75 | 101.43 |
| Wastewater Mains Length (Kilometers) | 90.34 | 90.34 | 90.34 | 92.66 | 83.72 |
| Storm Drainage Mains Length (Kilometers) | 57.83 | 55.35 | 55.35 | 55.35 | 83.72 |
| Number of Residences (Summer Villages Only) | | | | | |
| Number of Dwelling Units | 6,267 | 6,059 | 6,059 | 6,011 | 5,393 |

lberta Government

Created on 6/27/2025 12:52:48PM

Town of High River

| | <u>2021</u> | <u>2020</u> | <u>2019</u> |
|---|---------------|---------------|---------------|
| Assets | | | |
| Cash and Temporary Investments | \$13,167,314 | \$17,939,498 | \$34,059,895 |
| Taxes & Grants in Place of Taxes Receivable | | | |
| Current | 700,700 | 767,764 | 676,090 |
| Arrears | 179,662 | 286,846 | 191,359 |
| Allowance | (56,956) | (58,312) | (32,934) |
| Receivable From Other Governments | 406,737 | 3,601,715 | 1,736,188 |
| Loans Receivable | 0 | 0 | 0 |
| Trade and Other Receivables | 3,488,363 | 2,863,507 | 3,269,426 |
| Debt Charges Recoverable | 0 | 0 | 0 |
| Inventories Held for Resale | | | |
| Land | 0 | 0 | 0 |
| Other | 0 | 0 | 0 |
| Long Term Investments | 56,525,161 | 55,626,586 | 0 |
| Other Current Assets | 0 | 0 | 52,025,961 |
| Other Long Term Assets | 0 | 0 | 0 |
| Total Financial Assets – | \$74,410,981 | \$81,027,604 | \$91,925,985 |
| Temporary Loans Payable | \$0 | \$0 | \$0 |
| Payable to Other Governments | ¢3 0 | ¢3 0 | ¢0 0 |
| Accounts Payable & Accrued Liabilities | 2,350,370 | 4,845,092 | 3,091,720 |
| Deposit Liabilities | 755,158 | 691,641 | 706,406 |
| Deferred Revenue | 30,004,477 | 39,800,593 | 60,387,059 |
| Long Term Debt | 6,593,490 | 7,565,265 | 8,509,001 |
| Other Current Liabilities | 773,225 | 7,505,205 | 8,509,001 |
| | 0 | 0 | 0 |
| Other Long Term Liabilities | | | <u> </u> |
| Total Liabilities | \$40,476,720 | \$52,902,591 | \$72,694,186 |
| Net Financial Assets (Net Debt) | \$33,934,261 | \$28,125,013 | \$19,231,799 |
| Non-Financial Assets | | | |
| Tangible Capital Assets | \$262,142,033 | \$259,384,480 | \$243,211,869 |
| Inventory for Consumption | 398,921 | 448,613 | 461,415 |
| Prepaid Expenses _ | 132,682 | 174,464 | 81,123 |
| Total Non-Financial Assets | \$262,673,636 | \$260,007,557 | \$243,754,407 |
| Accumulated Surplus | \$296,607,897 | \$288,132,570 | \$262,986,206 |

The Municipal Profiles are a compilation of statistical, financial, and other information about municipalities in the Province of Alberta. The information is based on reports submitted and data made available to Alberta Municipal Affairs as of today. The Ministry is not responsible for the accuracy of the information. Users are encouraged to verify the accuracy of the information contained in the Municipal Profiles before reliving on it

Municipal Code: 0148



Created on 6/27/2025 12:52:48PM

| Town of High River | | Μ | lunicipal Code: 0148 |
|-----------------------------------|-------------|-------------|----------------------|
| | <u>2021</u> | <u>2020</u> | <u>2019</u> |
| Accumulated Surplus | | | |
| Unrestricted Surplus | 6,677,802 | 5,658,008 | 5,020,453 |
| Restricted Surplus | 34,381,552 | 30,655,347 | 23,262,885 |
| Equity in Tangible Capital Assets | 255,548,543 | 251,819,215 | 234,702,868 |

| | <u>2021</u> | <u>2020</u> | <u>2019</u> |
|------------------------|-------------|-------------|-------------|
| Debt Limit Information | | | |
| Debt limit | 51,867,470 | 52,755,381 | 51,309,633 |
| Actual debt | 6,593,490 | 7,565,265 | 8,509,001 |
| Debt servicing limit | 8,644,578 | 8,792,564 | 8,551,606 |
| Actual servicing | 1,199,667 | 1,199,667 | 1,199,668 |
| | | | |
| Education Taxes | 5,561,349 | 5,717,090 | 5,704,459 |

lberta Government

Property Tax Rates Profile

Created on 6/27/2025 12:53:42PM

Municipal Code:

Property Tax Rates (expressed in mills)

Assessment Profile

1berta

Government

Created on 6/27/2025 12:54:53PM

| Town of High River | | | Municipal Code: 0148 |
|---|-----------------------------|---------------------------|----------------------|
| | <u>2024</u> | <u>2023</u> | <u>2022</u> |
| Equalized Assessment | | | |
| Residential | \$2,025,169,164 | \$1,854,935,143 | \$1,705,373,774 |
| Farmland | 486,600 | 487,100 | 487,600 |
| Non-residential | 316,443,881 | 312,106,536 | 311,746,501 |
| Non-residential linear | 18,296,900 | 17,442,820 | 16,678,150 |
| Non-residential railway | 0 | 0 | 0 |
| Non-res. co-generating M&E | 0 | 0 | 0 |
| Machinery and equipment | 121,710 | 114,830 | 114,480 |
| Total = | \$2,360,518,255 | \$2,185,086,429 | \$2,034,400,505 |
| Equalized municipal tax rates* | 0 | 0 | 0.0071 |
| * The formula is to divide prior year's Municipa | I Property Taxes by current | year's Total Equalized As | sessment |
| Assessment Statistics | | | |
| Total assessment services cost | \$0 | \$0 | \$0 |
| Number of Asst. Complaints Heard by Assessment Review Board | 0 | 0 | 0 |

| Gover | rnment | | Location and History Profile Created on 6/27/2025 12:47:25PM | |
|---|--|---|---|--|
| Town c | of Hinto | n | | Municipal Code: 0 ⁷ |
| Location [| Descriptio | n | View Location Map (url to the pdf location map) | |
| Twp | Rge | Mer | Longitude | Latitude |
| 51 | 25 | W5 | 117°35' | 53°24' |
| Incorpora | tion Histor | ry | | |
| Incorpora | tion Histor | ry | d County ent Search (url to search results page of Annexation PDF's) | |
| Incorpora | tion Histor | r y Docume | | December 29, 1958 |
| Incorpora <u>Municipal</u> <u>Status</u> : | tion Histor Boundary Tow | r y Docume n | ent <u>Search</u> (url to search results page of Annexation PDF's) | |
| Incorpora <u>Municipal</u> <u>Status</u> : <u>Authority</u> | tion Histor Boundary Tow : Ord Nov | r y Docume n er in Cou 29, 195 | ent Search (url to search results page of Annexation PDF's) uncil 1661/58 8, p. 1890 | |
| Incorpora <u>Municipal</u> <u>Status</u> : <u>Authority</u> <u>Gazette</u> : | tion Histor Boundary Tow : Ord Nov | r y Docume n er in Cou 29, 195 | ent Search (url to search results page of Annexation PDF's) <u>Effective Date</u> : uncil 1661/58 <u>Authority Date</u> : | |
| Incorpora Municipal | tion Histor Boundary Tow : Ord Nov | r y Docume n er in Cou 29, 195 ablished | ent Search (url to search results page of Annexation PDF's) uncil 1661/58 8, p. 1890 | |
| Incorpora <u>Municipal</u> <u>Status</u> : <u>Authority</u> <u>Gazette</u> : <u>Comment</u> | tion Histor Boundary Tow : Ord Nov ts: Esta | r y Docume n er in Cou 29, 195 ablished n | ent Search (url to search results page of Annexation PDF's) Luncil 1661/58 8, p. 1890 as the Town of Hinton. | November 14, 1958 November 01, 1956 |
| Incorpora <u>Municipal</u> <u>Status</u> : <u>Authority</u> <u>Gazette</u> : <u>Comment</u> <u>Status</u> : | tion Histor Boundary Tow : Ord Nov ts: Esta Tow : Ord | ry Docume n er in Cou 29, 195 ablished n er in Cou | ent Search (url to search results page of Annexation PDF's) uncil 1661/58 8, p. 1890 as the Town of Hinton. <u>Effective Date</u> : <u>Effective Date</u> : <u>Effective Date</u> : | November 14, 1958 November 01, 1956 |

The Municipal Profiles are a compilation of statistical, financial, and other information about municipalities in the Province of Alberta. The information is based on reports submitted and data made available to Alberta Municipal Affairs as of today. The Ministry is not responsible for the accuracy of the information. Users are encouraged to verify the accuracy of the information contained in the Municipal Profiles before relving on it



Contacts Profile

Created on 6/27/2025 12:49:18PM

Town of Hinton

Web Site: <u>www.hinton.ca</u>

Email: jpanasiuk@hinton.ca

Hours of Operation: 8:00am-4:00pm Mon-Fri

Mayor

Nicholas Nissen Email: mayornicholasnissen@hinton.ca

Councillors

Kristen Lee Chambers Albert Ostashek

Trevor Lawrence Haas JoAnn (Jo) Race Ryan Maguhn Stuart Taylor

Chief Administrative Officer

Jordan Panasiuk Email: jpanasiuk@hinton.ca

MLA & Constituency

Honourable Martin Long, West Yellowhead

The Municipal Profiles are a compilation of statistical, financial, and other information about municipalities in the Province of Alberta. The information is based on reports submitted and data made available to Alberta Municipal Affairs as of today. The Ministry is not responsible for the accuracy of the information. Users are encouraged to verify the accuracy of the information contained in the Municipal Profiles before relying on it

Municipal Code: 0151

2nd Floor, 131 Civic Centre Road Hinton, AB T7V 2E5 **Phone:** 780-865-6016 **Fax:** 780-865-5706



Statistics Profile Created on 6/27/2025 12:50:56PM

Town of Hinton

Municipal Code:0151

Membership in regional services commissions

(None)

| | <u>2021</u> | <u>2020</u> | <u>2019</u> | <u>2018</u> | <u>2017</u> |
|--|-------------|-------------|-------------|-------------|-------------|
| Population | | | 9,882 | 9,882 | 9,882 |
| Total Full-Time Municipal Positions | 96 | 103 | 104 | 104 | 103 |
| Total Area of Municipality (Hectares) | 3,312.0 | 3,312.0 | 3,312.0 | 3,314.4 | 3,314.4 |
| Number of Hamlets (Specialized Municipalities & Municipal Districts Only) | | | | | |
| Length of all Open Roads Maintained (Kilometers) | 98.94 | 105.00 | 105.00 | 105.00 | 105.00 |
| Water Mains Length (Kilometers) | 79.58 | 80.03 | 80.03 | 80.03 | 80.03 |
| Wastewater Mains Length (Kilometers) | 64.70 | 65.43 | 65.43 | 65.43 | 65.43 |
| Storm Drainage Mains Length (Kilometers) | 28.50 | 28.50 | 28.50 | 28.50 | 28.50 |
| Number of Residences (Summer Villages Only) | | | | | |
| Number of Dwelling Units | 3,937 | 3,937 | 3,936 | 4,344 | 4,344 |

berta Government

Municipal Code: 0151

Created on 6/27/2025 12:52:48PM

Town of Hinton

| | <u>2021</u> | <u>2020</u> | <u>2019</u> |
|---|----------------------|---------------|---------------|
| Assets | ¢0 000 007 | ¢2 226 016 | ¢0 040 027 |
| Cash and Temporary Investments Taxes & Grants in Place of Taxes Receivable | \$3,328,237 | \$2,226,016 | \$2,948,237 |
| | 372.346 | 578,560 | 506,038 |
| Current Arrears | 208,573 | 88,553 | 91,716 |
| Allowance | (33,306) | 00,000 | 0 |
| Receivable From Other Governments | 258,912 | 719,639 | 1,252,591 |
| Loans Receivable | 151,892 | 201,892 | 1,521,501 |
| Trade and Other Receivables | 1,632,129 | 1,568,038 | 2,124,860 |
| Debt Charges Recoverable | 1,002,120 | 1,000,000 | 2,124,000 |
| Inventories Held for Resale | Ŭ | Ŭ | Ŭ |
| Land | 2,960 | 2,960 | 2,960 |
| Other | 0 | 0 | 0 |
| Long Term Investments | 16,983,828 | 13,361,765 | 9,040,940 |
| Other Current Assets | 0 | 0 | 0 |
| Other Long Term Assets | 0 | 0 | 0 |
| Total Financial Assets | \$22,905,571 | \$18,747,423 | \$17,488,843 |
| Liabilities – | | | |
| Temporary Loans Payable | \$0 | \$0 | \$0 |
| Payable to Other Governments | 0 | 0 | 0 |
| Accounts Payable & Accrued Liabilities | 3,136,372 | 2,069,483 | 3,172,129 |
| Deposit Liabilities | 434,916 | 509,186 | 371,775 |
| Deferred Revenue | 3,058,843 | 2,410,713 | 885,256 |
| Long Term Debt | 4,716,771 | 4,494,227 | 5,611,100 |
| Other Current Liabilities | 0 | 0 | 0 |
| Other Long Term Liabilities | 146,095 | 138,240 | 88,543 |
| Total Liabilities | \$11,492,997 | \$9,621,849 | \$10,128,803 |
| Net Financial Assets (Net Debt) | \$11,412,574 | \$9,125,574 | \$7,360,040 |
| Non-Financial Assets | | | |
| Tangible Capital Assets | \$152,978,171 | \$152,711,862 | \$153,284,995 |
| Inventory for Consumption | 300,249 | 310,536 | 284,284 |
| Prepaid Expenses | 124,940 | 66,908 | 52,386 |
| Total Non-Financial Assets | \$153,403,360 | \$153,089,306 | \$153,621,665 |
| Accumulated Surplus | <u>\$164,815,934</u> | \$162,214,880 | \$160,981,705 |



Created on 6/27/2025 12:52:48PM

| Town of Hinton | | Ν | Iunicipal Code: 0151 |
|-----------------------------------|-------------|-------------|----------------------|
| Accumulated Surplus | <u>2021</u> | <u>2020</u> | <u>2019</u> |
| Unrestricted Surplus | (793,663) | (685,231) | (594,923) |
| Restricted Surplus | 16,188,552 | 13,413,861 | 12,552,536 |
| Equity in Tangible Capital Assets | 149,421,045 | 149,486,250 | 149,024,092 |

| | <u>2021</u> | <u>2020</u> | <u>2019</u> |
|------------------------|-------------|-------------|-------------|
| Debt Limit Information | | | |
| Debt limit | 40,584,213 | 41,615,642 | 45,265,170 |
| Actual debt | 4,716,771 | 4,494,227 | 5,611,100 |
| Debt servicing limit | 6,764,036 | 6,935,940 | 7,544,195 |
| Actual servicing | 813,122 | 1,317,188 | 1,584,458 |
| | | | |
| Education Taxes | 4,773,429 | 4,092,881 | 4,350,768 |

lberta Government

Property Tax Rates Profile

Created on 6/27/2025 12:53:42PM

Municipal Code:

Property Tax Rates (expressed in mills)

1berta Government

Assessment Profile

Created on 6/27/2025 12:54:53PM

| Town of Hinton | | | Municipal Code: 0151 |
|---|------------------------------|---------------------------|----------------------|
| | <u>2024</u> | <u>2023</u> | <u>2022</u> |
| Equalized Assessment | | | |
| Residential | \$1,134,259,595 | \$1,141,856,029 | \$1,130,077,980 |
| Farmland | 5,600 | 5,600 | 5,590 |
| Non-residential | 425,154,420 | 401,339,231 | 396,222,799 |
| Non-residential linear | 37,236,430 | 35,864,840 | 35,403,090 |
| Non-residential railway | 0 | 0 | 0 |
| Non-res. co-generating M&E | 0 | 0 | 0 |
| Machinery and equipment | 293,712,470 | 280,830,080 | 276,031,150 |
| Total | \$1,890,368,515 | \$1,859,895,780 | \$1,837,740,609 |
| Equalized municipal tax rates* | 0 | 0 | 0.0070 |
| * The formula is to divide prior year's Municipa | al Property Taxes by current | year's Total Equalized As | sessment |
| Assessment Statistics | | | |
| Total assessment services cost | \$0 | \$0 | \$0 |
| Number of Asst. Complaints Heard by Assessment Review Board | 0 | 0 | 0 |

| Gove | erroment | | Location and History Profile Created on 6/27/2025 12:47:25PM | | |
|---|---|---|--|---|--|
| Town | of Innisf | ail | | | Municipal Code: 0 |
| Location | Descriptio | n | View Location Map (url to the pdf location | on map) | |
| Twp | Rge | Mer | | Longitude | Latitude |
| 35 | 28 | W4 | | 113°57' | 52°2' |
| ncorpora | ghbour: Re | ſy | | | |
| Incorpora | ation Histor | ſy | County nt Search (url to search results page of A | Annexation PDF's) | |
| Incorpora Municipal <u>Status</u> : | ation Histor Boundary Tow | r y Docume n | nt Search (url to search results page of A | Effective Date: | November 20, 1903 |
| Incorpora Municipal <u>Status</u> : | ation Histor I Boundary Tow <u>(</u> : Prod | ry <u>Docume</u> n clamatior | nt Search (url to search results page of A | | November 20, 1903 November 20, 1903 |
| Incorpora <u>Municipal</u> <u>Status</u> : <u>Authority</u> <u>Gazette</u> : | ation Histor I Boundary Tow <u>/</u> : Prod | r y Docume n clamation 15, 190 | nt <u>Search</u> (url to search results page of A n Order in Council 415/03 3, p. 6 | Effective Date: | , |
| Incorpora <u>Municipal</u> <u>Status</u> : <u>Authority</u> <u>Gazette</u> : | ation Histor I Boundary Tow <u>/</u> : Prod | r y Docume n clamation 15, 190 | nt Search (url to search results page of A | Effective Date: | , |
| Incorpora | ation Histor I Boundary Tow <u>/</u> : Prod | r y Docume n clamation 15, 190 cted as ti | nt <u>Search</u> (url to search results page of A n Order in Council 415/03 3, p. 6 | Effective Date: | , |
| Incorpora <u>Municipal</u> <u>Status</u> : <u>Authority</u> <u>Gazette</u> : <u>Commen</u> | ation Histor I Boundary Tow <u>t</u> : Prod Dec <u>tts</u> : Ered Villa | r y Docume n clamation 15, 190 cted as th | nt <u>Search</u> (url to search results page of A n Order in Council 415/03 3, p. 6 | Effective Date: Authority Date: | November 20, 1903 |
| Incorpora Municipal Status: Authority Gazette: Commen Status: | ation Histor I Boundary Τοw <u>μ</u> : Ρroo Dec <u>tts</u> : Ereo Villa <u>μ</u> : Ord | r y Docume n clamation 15, 190 cted as th | nt <u>Search</u> (url to search results page of A n Order in Council 415/03 3, p. 6 he Town of Innisfail. | Effective Date: Authority Date: Effective Date: | November 20, 1903 December 15, 1899 |

The Municipal Profiles are a compilation of statistical, financial, and other information about municipalities in the Province of Alberta. The information is based on reports submitted and data made available to Alberta Municipal Affairs as of today. The Ministry is not responsible for the accuracy of the information. Users are encouraged to verify the accuracy of the information contained in the Municipal Profiles before relving on it



Contacts Profile

Created on 6/27/2025 12:49:19PM

Town of Innisfail

Municipal Code: 0180

Innisfail, AB T4G 1A1 **Phone:** 403-227-3376

Fax: 403-227-4045

4943 - 53 Street

Web Site: <u>www.innisfail.ca</u> Email: reception@innisfail.ca

Hours of Operation:

8:30am-4:30pm Mon-Fri

Mayor Jean Barclay Email: mayor@innisfail.ca

Councillors

Gavin Bates Cindy Messaros Dale Norman Dunham Vacant

Jason Damon Wayne Heista Janice Wing

Chief Administrative Officer

Todd Becker Email: todd.becker@innisfail.ca

MLA & Constituency

Honourable Devin Dreeshen, Innisfail-Sylvan Lake



Statistics Profile Created on 6/27/2025 12:50:56PM

Town of Innisfail

Municipal Code:0180

Membership in regional services commissions

Central Alberta Regional Waste Management Commission Mountain View Regional Water Services Commission

South Red Deer Regional Wastewater Commission

| | <u>2021</u> | <u>2020</u> | <u>2019</u> | <u>2018</u> | <u>2017</u> |
|--|-------------|-------------|-------------|-------------|-------------|
| Population | | | 7,847 | 7,847 | 7,847 |
| Total Full-Time Municipal Positions | 55 | 55 | 50 | 50 | 50 |
| Total Area of Municipality (Hectares) | 1,937.0 | 1,937.0 | 1,937.0 | 1,953.0 | 1,953.0 |
| Number of Hamlets (Specialized Municipalities & Municipal Districts Only) | | | | | |
| Length of all Open Roads Maintained (Kilometers) | 205.00 | 205.00 | 205.00 | 205.00 | 205.00 |
| Water Mains Length (Kilometers) | 62.68 | 62.68 | 62.64 | 62.51 | 62.51 |
| Wastewater Mains Length (Kilometers) | 59.66 | 59.66 | 59.66 | 59.54 | 59.54 |
| Storm Drainage Mains Length (Kilometers) | 36.39 | 36.39 | 35.77 | 35.19 | 35.19 |
| Number of Residences (Summer Villages Only) | | | | | |
| Number of Dwelling Units | 3,860 | 3,840 | 3,836 | 3,825 | 3,821 |

lberta Government

Created on 6/27/2025 12:52:48PM

Town of Innisfail

| | <u>2021</u> | <u>2020</u> | <u>2019</u> |
|---|---------------|---------------|---------------|
| Assets | | | |
| Cash and Temporary Investments | \$18,866,845 | \$17,314,689 | \$15,883,989 |
| Taxes & Grants in Place of Taxes Receivable | | | |
| Current | 159,735 | 223,707 | 192,242 |
| Arrears | 50,548 | 80,034 | 202,718 |
| Allowance | 0 | 0 | 0 |
| Receivable From Other Governments | 0 | 0 | 0 |
| Loans Receivable | 0 | 0 | 0 |
| Trade and Other Receivables | 3,677,847 | 3,621,873 | 2,209,675 |
| Debt Charges Recoverable | 0 | 0 | 0 |
| Inventories Held for Resale | | | |
| Land | 9,526,902 | 4,603,495 | 4,694,746 |
| Other | 0 | 0 | 0 |
| Long Term Investments | 0 | 0 | 0 |
| Other Current Assets | 0 | 0 | 0 |
| Other Long Term Assets | 0 | 0 | 0 |
| Total Financial Assets | \$32,281,877 | \$25,843,798 | \$23,183,370 |
| Liabilities | | | |
| Temporary Loans Payable | \$0 | \$0 | \$0 |
| Payable to Other Governments | 0 | 0 | 0 |
| Accounts Payable & Accrued Liabilities | 1,829,199 | 2,086,179 | 1,418,536 |
| Deposit Liabilities | 162,646 | 127,700 | 187,805 |
| Deferred Revenue | 2,556,099 | 2,430,846 | 896,474 |
| Long Term Debt | 0 | 0 | 100,900 |
| Other Current Liabilities | 0 | 0 | 0 |
| Other Long Term Liabilities | 0 | 0 | 0 |
| Total Liabilities | \$4,547,944 | \$4,644,725 | \$2,603,715 |
| Net Financial Assets (Net Debt) | \$27,733,933 | \$21,199,073 | \$20,579,655 |
| Non-Financial Assets | | | |
| Tangible Capital Assets | \$85,567,990 | \$90,973,996 | \$89,656,145 |
| Inventory for Consumption | 0 | 0 | 0 |
| Prepaid Expenses | 36,546 | 18,827 | 218,617 |
| Total Non-Financial Assets | \$85,604,536 | \$90,992,823 | \$89,874,762 |
| Accumulated Surplus | \$113,338,469 | \$112,191,896 | \$110,454,417 |

The Municipal Profiles are a compilation of statistical, financial, and other information about municipalities in the Province of Alberta. The information is based on reports submitted and data made available to Alberta Municipal Affairs as of today. The Ministry is not responsible for the accuracy of the information. Users are encouraged to verify the accuracy of the information contained in the Municipal Profiles before relying on it

Municipal Code: 0180



Created on 6/27/2025 12:52:48PM

| Town of Innisfail | | | Municipal Code: 0180 |
|-----------------------------------|-------------|-------------|----------------------|
| | <u>2021</u> | <u>2020</u> | <u>2019</u> |
| Accumulated Surplus | | | |
| Unrestricted Surplus | 8,818,799 | 3,886,514 | 4,464,234 |
| Restricted Surplus | 18,951,680 | 17,331,386 | 16,334,038 |
| Equity in Tangible Capital Assets | 85,567,990 | 90,973,996 | 89,656,145 |

| | <u>2021</u> | <u>2020</u> | <u>2019</u> |
|------------------------|-------------|-------------|-------------|
| Debt Limit Information | | | |
| Debt limit | 28,277,939 | 27,334,644 | 36,944,275 |
| Actual debt | 0 | 0 | 100,900 |
| Debt servicing limit | 4,712,990 | 4,555,774 | 6,157,379 |
| Actual servicing | 0 | 0 | 110,990 |
| | | | |
| Education Taxes | 2,848,937 | 2,857,608 | 2,858,740 |

lberta Government

Property Tax Rates Profile

Created on 6/27/2025 12:53:42PM

Municipal Code:

Property Tax Rates (expressed in mills)

1berta Government

Assessment Profile

Created on 6/27/2025 12:54:53PM

| Town of Innisfail | | | Municipal Code: 0180 |
|---|---------------------------|---------------------------|----------------------|
| | <u>2024</u> | <u>2023</u> | <u>2022</u> |
| Equalized Assessment | | | |
| Residential | \$844,581,609 | \$816,954,240 | \$810,024,418 |
| Farmland | 422,920 | 422,920 | 428,670 |
| Non-residential | 244,303,955 | 225,633,660 | 219,868,335 |
| Non-residential linear | 37,681,130 | 35,084,860 | 34,842,540 |
| Non-residential railway | 0 | 0 | 0 |
| Non-res. co-generating M&E | 0 | 0 | 0 |
| Machinery and equipment | 63,115,550 | 57,196,340 | 57,551,640 |
| Total = | \$1,190,105,164 | \$1,135,292,020 | \$1,122,715,603 |
| Equalized municipal tax rates* | 0 | 0 | 0.0069 |
| * The formula is to divide prior year's Municipal | Property Taxes by current | year's Total Equalized As | sessment |
| Assessment Statistics | | | |
| Total assessment services cost | \$0 | \$0 | \$0 |
| Number of Asst. Complaints Heard by Assessment Review Board | 0 | 0 | 0 |

| Gove | ernment | | Location and History Pro Created on 6/27/2025 12:47:26 | | |
|--|---|--|--|---|--|
| Town | of Irricar | าล | | | Municipal Code: 07 |
| Location | Description | n | View Location Map (url to the pdf | ocation map) | |
| Twp | Rge | Mer | | Longitude | Latitude |
| 27 | 26 | W4 | | 113°37' | 51°19' |
| ncorpor | ighbour: Ro ation Histor | ry | | a of Approvation BDE/a) | |
| Incorpor Municipa | ation Histor | r y Docume | w County <u>nt Search</u> (url to search results pag | | |
| Incorpor <u>Municipa</u> <u>Status</u> : | ation Histor Boundary Tow | r y Docume n | nt Search (url to search results pag | Effective Date: | June 09, 2005 |
| Incorpor <u>Municipa</u> <u>Status</u> : Authorit | ation Histor al Boundary Tow y : Ord | r y Docume n | | | June 09, 2005 March 15, 2005 |
| Incorpor <u>Municipa</u> <u>Status</u> : <u>Authorit</u> <u>Gazette</u> : | ation Histor al Boundary Tow <u>y</u> : Ordon nts: Cha | r y Docume n er in Cou nges the | nt Search (url to search results pag | <u>Effective Date</u> : <u>Authority Date</u> : n a village to a town , and ch | March 15, 2005 |
| Incorpor <u>Municipa</u> <u>Status</u> : | ation Histor al Boundary Tow <u>y</u> : Ordon nts: Cha | ry Docume n er in Cou nges the ne of the | nt <u>Search</u> (<i>url to search results pag</i> uncil 142/2005 e status of the Village of Irricana fror | <u>Effective Date</u> : <u>Authority Date</u> : n a village to a town , and ch | March 15, 2005 |
| Incorpor <u>Municipa</u> <u>Status</u> : <u>Authorit</u> <u>Gazette</u> : <u>Commer</u> | ation Histor al Boundary Tow <u>y</u> : Orden nts: Cha nam Villa | ry Docume n er in Cou nges the ne of the | nt <u>Search</u> (<i>url to search results pag</i> uncil 142/2005 e status of the Village of Irricana fror | Effective Date: Authority Date: n a village to a town, and ch ricana". | March 15, 2005 anges the |
| Incorpor Municipa Status: Authorit Gazette: Commer Status: | ration Histor al Boundary Tow <u>y</u> : Ord n <u>ts</u> : Cha nam Villa <u>y</u> : Ord Jun | ry Docume n er in Cou nges the ne of the ge er in Cou 30, 1911 | nt Search (url to search results pag uncil 142/2005 e status of the Village of Irricana fror Village of Irricana to the "Town of Ir | Effective Date: <u>Authority Date</u> : n a village to a town , and ch ricana". <u>Effective Date</u> : | March 15, 2005 anges the June 09, 1911 |



Contacts Profile

Created on 6/27/2025 12:49:19PM

Town of Irricana

Web Site: <u>www.townofirricana.ca</u> Email: irricana@irricana.com

Hours of Operation:

8:30am-4:30pm Mon-Fri

Mayor

Jim Bryson Email: jbryson@irricana.com

Councillors

Nathanial Fleming Julie Sim

Lisa McAree

Kim Schmaltz

Chief Administrative Officer

Doug Hafichuk Email: dhafichuk@irricana.com

MLA & Constituency

Honourable Nathan Cooper, Olds-Didsbury-Three Hills

The Municipal Profiles are a compilation of statistical, financial, and other information about municipalities in the Province of Alberta. The information is based on reports submitted and data made available to Alberta Municipal Affairs as of today. The Ministry is not responsible for the accuracy of the information. Users are encouraged to verify the accuracy of the information contained in the Municipal Profiles before relying on it

Municipal Code: 0183

PO Box 100 Irricana, AB TOM 1B0 Phone: 403-935-4672 Fax: 403-935-4670



Statistics Profile

Created on 6/27/2025 12:50:57PM

Town of Irricana

Municipal Code:0183

Membership in regional services commissions

Aqua 7 Regional Water Commission

| | <u>2021</u> | <u>2020</u> | <u>2019</u> | <u>2018</u> | <u>2017</u> |
|--|-------------|-------------|-------------|-------------|-------------|
| Population | | | 1,216 | 1,216 | 1,216 |
| Total Full-Time Municipal Positions | 7 | 7 | 6 | 8 | 8 |
| Total Area of Municipality (Hectares) | 322.0 | 322.0 | 322.0 | 273.0 | 273.0 |
| Number of Hamlets (Specialized Municipalities & Municipal Districts Only) | | | | | |
| Length of all Open Roads Maintained (Kilometers) | 21.00 | 21.00 | 21.00 | 21.00 | 21.00 |
| Water Mains Length (Kilometers) | 12.00 | 12.00 | 12.00 | 12.00 | 12.00 |
| Wastewater Mains Length (Kilometers) | 11.00 | 11.00 | 11.00 | 11.00 | 11.00 |
| Storm Drainage Mains Length (Kilometers) | 2.50 | 2.50 | 2.50 | 2.50 | 2.50 |
| Number of Residences (Summer Villages Only) | | | | | |
| Number of Dwelling Units | 505 | 505 | 505 | 505 | 492 |

honta

Created on 6/27/2025 12:52:49PM

Town of Irricana

<u>2021</u> 2020 <u>2019</u> Assets \$796,080 \$843,462 \$982,087 Cash and Temporary Investments Taxes & Grants in Place of Taxes Receivable 79,986 Current 111.634 120,853 Arrears 14,327 0 13,731 0 0 0 Allowance 1,036,916 37,406 **Receivable From Other Governments** 949,116 0 Loans Receivable 0 0 107,801 Trade and Other Receivables 115,455 711,403 **Debt Charges Recoverable** 0 0 0 Inventories Held for Resale Land 578,354 578,354 578,353 Other 0 0 0 0 0 0 Long Term Investments 0 0 0 Other Current Assets 0 0 0 Other Long Term Assets **Total Financial Assets** \$2,743,319 \$2,606,791 \$2,305,208 Liabilities \$0 \$0 \$0 **Temporary Loans Payable** Payable to Other Governments 0 0 0 183.235 355,906 132,924 Accounts Payable & Accrued Liabilities **Deposit Liabilities** 119,066 43,263 100,459 **Deferred Revenue** 1,621,797 1,525,729 988,757 Long Term Debt 545,340 613.782 679,327 Other Current Liabilities 0 0 0 0 0 0 Other Long Term Liabilities **Total Liabilities** \$2,538,680 \$1,901,467 \$2,469,438 \$273,881 \$68,111 \$403,741 Net Financial Assets (Net Debt) **Non-Financial Assets Tangible Capital Assets** \$9,926,880 \$10,171,478 \$10,458,600 Inventory for Consumption 0 0 0 13,819 Prepaid Expenses 35,156 13,819 **Total Non-Financial Assets** \$9,962,036 \$10,185,297 \$10,472,419 **Accumulated Surplus** \$10,235,917 \$10,253,408 \$10,876,160

The Municipal Profiles are a compilation of statistical, financial, and other information about municipalities in the Province of Alberta. The information is based on reports submitted and data made available to Alberta Municipal Affairs as of today. The Ministry is not responsible for the accuracy of the information. Users are encouraged to verify the accuracy of the information contained in the Municipal Profiles before relving on it

Municipal Code: 0183



Created on 6/27/2025 12:52:49PM

| Town of Irricana | | M | unicipal Code: 0183 |
|-----------------------------------|-------------|-------------|---------------------|
| Accumulated Surplus | <u>2021</u> | <u>2020</u> | <u>2019</u> |
| Unrestricted Surplus | 40,961 | (162,865) | 194,755 |
| Restricted Surplus | 474,192 | 474,192 | 474,192 |
| Equity in Tangible Capital Assets | 9,720,764 | 9,942,081 | 10,207,213 |

| | <u>2021</u> | <u>2020</u> | <u>2019</u> |
|------------------------|-------------|-------------|-------------|
| Debt Limit Information | | | |
| Debt limit | 2,908,047 | 2,799,848 | 3,190,833 |
| Actual debt | 545,340 | 613,782 | 679,327 |
| Debt servicing limit | 484,674 | 466,641 | 531,806 |
| Actual servicing | 94,760 | 94,760 | 94,760 |
| | | | |
| Education Taxes | 339,324 | 344,833 | 350,705 |

lberta Government

Property Tax Rates Profile

Created on 6/27/2025 12:53:42PM

Municipal Code:

Property Tax Rates (expressed in mills)

1berta Government

Assessment Profile

Created on 6/27/2025 12:54:54PM

| Town of Irricana | | | Municipal Code: 0183 |
|---|-----------------------------|----------------------------|----------------------|
| | <u>2024</u> | <u>2023</u> | <u>2022</u> |
| Equalized Assessment | | | |
| Residential | \$131,100,867 | \$125,073,462 | \$120,409,156 |
| Farmland | 64,000 | 64,110 | 64,380 |
| Non-residential | 6,472,880 | 6,116,248 | 5,810,493 |
| Non-residential linear | 1,896,840 | 1,754,970 | 1,706,050 |
| Non-residential railway | 0 | 0 | 0 |
| Non-res. co-generating M&E | 0 | 0 | 0 |
| Machinery and equipment | 0 | 0 | 0 |
| Total = | \$139,534,587 | \$133,008,790 | \$127,990,079 |
| Equalized municipal tax rates* | 0 | 0 | 0.0083 |
| * The formula is to divide prior year's Municipal | Property Taxes by current y | /ear's Total Equalized Ass | essment |
| Assessment Statistics | | | |
| Total assessment services cost | \$0 | \$0 | \$0 |
| Number of Asst. Complaints Heard by Assessment Review Board | 0 | 0 | 0 |

| Gove | erta rnment | | Location and History Pro Created on 6/27/2025 12:47:26F | | | |
|--|--|--|---|---|---------------------------|--------------|
| Town | of Killarr | 1 | | | Municipal Co | ode: 01 |
| Location | Descriptior | ו | View Location Map (url to the pdf lo | ocation map) | | |
| Twp | Rge | Mer | | Longitude | Latitude | |
| 44 | 13 | W4 | | 111°51' | 52°47' | |
| Incorpora | ghbour: Fla | у | - | | | |
| Incorpora | tion Histor | у | county <u>nt Search</u> (url to search results page | e of Annexation PDF's) | | |
| Incorpora | tion Histor | y Docume | - | e of Annexation PDF's) <u>Effective Date</u> : | May 01, | |
| Incorpora Municipal | ation Histor Boundary | y Docume | - | | May 01, April 05, | |
| Incorpora <u>Municipal</u> <u>Status</u> : <u>Authority</u> <u>Gazette</u> : | tion Histor Boundary I Town <u>r</u> : Orde Apr | y Docume n er in Cou 30, 1965 | nt <u>Search</u> (url to search results page uncil 603/65 5, p. 901 | Effective Date: | • | |
| Incorpora <u>Municipal</u> <u>Status</u> : Authority | tion Histor Boundary I Town <u>r</u> : Orde Apr | y Docume n er in Cou 30, 1965 | nt Search (url to search results page uncil 603/65 | Effective Date: | • | |
| Incorpora <u>Municipal</u> <u>Status</u> : <u>Authority</u> <u>Gazette</u> : | tion Histor Boundary I Town <u>r</u> : Orde Apr | y Docume n er in Cou 30, 1964 ned as t | nt <u>Search</u> (url to search results page uncil 603/65 5, p. 901 | Effective Date: | • | 1965 |
| Incorpora <u>Municipal</u> <u>Status</u> : <u>Authority</u> <u>Gazette</u> : <u>Commen</u> | tion Histor Boundary I Town <u>r</u> : Orde Apr <u>ts</u> : Forr Villa | y Docume n er in Cou 30, 1969 ned as t | nt <u>Search</u> (url to search results page uncil 603/65 5, p. 901 | <u>Effective Date</u> : <u>Authority Date</u> : | April 05, | 1965 1906 |
| Incorpora <u>Municipal</u> <u>Status</u> : <u>Authority</u> <u>Gazette</u> : <u>Commen</u> <u>Status</u> : | tion Histor Boundary Tow <u>r</u> : Orde Apr <u>ts</u> : Forr Villa <u>r</u> : Orde | y Docume n er in Cou 30, 1969 ned as t | nt <u>Search</u> (url to search results page uncil 603/65 5, p. 901 he Town of Killam. uncil 710/06 | Effective Date: Authority Date: Effective Date: | April 05, December 29, | 1965 |

The Municipal Profiles are a compilation of statistical, financial, and other information about municipalities in the Province of Alberta. The information is based on reports submitted and data made available to Alberta Municipal Affairs as of today. The Ministry is not responsible for the accuracy of the information. Users are encouraged to verify the accuracy of the information contained in the Municipal Profiles before relving on it



Contacts Profile

Created on 6/27/2025 12:49:19PM

Town of Killam

Web Site: <u>www.town.killam.ab.ca</u> Email: tkillam@telusplanet.net

Hours of Operation:

8:30am-4:00pm Mon-Fri

Mayor

Rick Krys Email: rkrys@town.killam.ab.ca

Councillors

James Clarke Brenda McDermott Leslie Fee

Kevin Kinzer

Chief Administrative Officer

Kimberly Borgel **Email:** cao@town.killam.ab.ca

MLA & Constituency

Jackie Lovely, Camrose

The Municipal Profiles are a compilation of statistical, financial, and other information about municipalities in the Province of Alberta. The information is based on reports submitted and data made available to Alberta Municipal Affairs as of today. The Ministry is not responsible for the accuracy of the information. Users are encouraged to verify the accuracy of the information contained in the Municipal Profiles before relying on it

Municipal Code: 0188

PO Box 189 Killam, AB T0B 2L0 Phone: 780-385-3977 Fax: 780-385-2120



Statistics Profile Created on 6/27/2025 12:50:57PM

Town of Killam

Municipal Code:0188

Membership in regional services commissions

(None)

| | <u>2021</u> | <u>2020</u> | <u>2019</u> | <u>2018</u> | <u>2017</u> |
|--|-------------|-------------|-------------|-------------|-------------|
| Population | | | 989 | 989 | 989 |
| Total Full-Time Municipal Positions | 7 | 8 | 8 | 8 | 8 |
| Total Area of Municipality (Hectares) | 601.0 | 601.0 | 601.0 | 594.0 | 594.0 |
| Number of Hamlets (Specialized Municipalities & Municipal Districts Only) | | | | | |
| Length of all Open Roads Maintained (Kilometers) | 25.60 | 25.60 | 25.60 | 25.60 | 25.60 |
| Water Mains Length (Kilometers) | 14.20 | 14.20 | 14.20 | 14.20 | 14.20 |
| Wastewater Mains Length (Kilometers) | 9.80 | 9.80 | 9.80 | 9.80 | 9.80 |
| Storm Drainage Mains Length (Kilometers) | 3.00 | 3.00 | 3.00 | 3.00 | 3.00 |
| Number of Residences (Summer Villages Only) | | | | | |
| Number of Dwelling Units | 430 | 430 | 430 | 430 | 430 |

lberta Government

Municipal Code: 0188

Created on 6/27/2025 12:52:49PM

Town of Killam

| • | <u>2021</u> | <u>2020</u> | <u>2019</u> |
|---|--------------|---------------|-------------|
| Assets | | * ~~~~ | |
| Cash and Temporary Investments | \$1,552,339 | \$928,985 | \$1,032,370 |
| Taxes & Grants in Place of Taxes Receivable | 05 750 | 40.407 | 17 004 |
| Current | 35,756 | 48,187 | 47,661 |
| Arrears | 15,501 | 27,387 | 21,517 |
| Allowance | 0 | 0 | 0 |
| Receivable From Other Governments | 353,585 | 467,778 | 355,783 |
| Loans Receivable | 57,403 | 0 | 0 |
| Trade and Other Receivables | 289,724 | 232,200 | 227,255 |
| Debt Charges Recoverable | 0 | 77,136 | 105,399 |
| Inventories Held for Resale | | | |
| Land | 682,384 | 749,918 | 765,647 |
| Other | 8,741 | 0 | 0 |
| Long Term Investments | 0 | 0 | 0 |
| Other Current Assets | 0 | 0 | 0 |
| Other Long Term Assets | 43,717 | 29,246 | 29,877 |
| Total Financial Assets — | \$3,039,150 | \$2,560,837 | \$2,585,509 |
| Temporary Loans Payable | \$0 | \$0 | \$0 |
| Payable to Other Governments | 0 | 0 | 0 |
| Accounts Payable & Accrued Liabilities | 237,035 | 179,445 | 187,188 |
| Deposit Liabilities | 3,612 | 2,722 | 74,704 |
| Deferred Revenue | 540,639 | 533,795 | 679,720 |
| Long Term Debt | 750,259 | 904,467 | 1,069,406 |
| Other Current Liabilities | 0 | 0 | 0 |
| Other Long Term Liabilities | 0 | 0 | 0 |
| Total Liabilities | \$1,531,545 | \$1,620,429 | \$2,011,018 |
| Net Financial Assets (Net Debt) | \$1,507,605 | \$940,408 | \$574,491 |
| Non-Financial Assets | | | |
| Tangible Capital Assets | \$8,544,771 | \$8,104,690 | \$7,917,610 |
| Inventory for Consumption | 0 | 0 | 0 |
| Prepaid Expenses | 6,807 | 0 | 0 |
| Total Non-Financial Assets | \$8,551,578 | \$8,104,690 | \$7,917,610 |
| Accumulated Surplus | \$10,059,183 | \$9,045,098 | \$8,492,101 |



Created on 6/27/2025 12:52:49PM

| Town of Killam | | Mu | nicipal Code: 0188 |
|-----------------------------------|-------------|-------------|--------------------|
| | <u>2021</u> | <u>2020</u> | <u>2019</u> |
| Accumulated Surplus | | | |
| Unrestricted Surplus | 663,508 | 434,779 | 351,099 |
| Restricted Surplus | 1,272,342 | 1,026,415 | 846,507 |
| Equity in Tangible Capital Assets | 8,123,333 | 7,583,904 | 7,294,495 |

| | <u>2021</u> | <u>2020</u> | <u>2019</u> |
|------------------------|-------------|-------------|-------------|
| Debt Limit Information | | | |
| Debt limit | 4,477,083 | 4,497,810 | 4,325,111 |
| Actual debt | 750,259 | 904,467 | 1,069,406 |
| Debt servicing limit | 746,181 | 749,635 | 720,852 |
| Actual servicing | 168,490 | 177,634 | 190,673 |
| | | | |
| Education Taxes | 277,527 | 278,131 | 278,550 |

lberta Government

Property Tax Rates Profile

Created on 6/27/2025 12:53:42PM

Municipal Code:

Property Tax Rates (expressed in mills)

1berta Government

Assessment Profile

Created on 6/27/2025 12:54:54PM

| Town of Killam | | Ν | /unicipal Code: 0188 |
|---|-----------------------------|----------------------------|----------------------|
| | <u>2024</u> | <u>2023</u> | <u>2022</u> |
| Equalized Assessment | | | |
| Residential | \$71,943,089 | \$71,177,205 | \$70,834,084 |
| Farmland | 134,690 | 134,690 | 134,690 |
| Non-residential | 21,220,740 | 21,014,581 | 20,242,965 |
| Non-residential linear | 2,122,200 | 1,976,850 | 1,916,300 |
| Non-residential railway | 0 | 0 | 0 |
| Non-res. co-generating M&E | 0 | 0 | 0 |
| Machinery and equipment | 0 | 0 | 0 |
| Total = | \$95,420,719 | \$94,303,326 | \$93,128,039 |
| Equalized municipal tax rates* | 0 | 0 | 0.0112 |
| * The formula is to divide prior year's Municipal | Property Taxes by current y | ear's Total Equalized Asse | essment |
| Assessment Statistics | | | |
| Total assessment services cost | \$0 | \$0 | \$0 |
| Number of Asst. Complaints Heard by Assessment Review Board | 0 | 0 | 0 |

| Gove | erta P | | ocation and History Profile reated on 6/27/2025 12:47:26PM | |
|---|---|--|---|---------------------------------|
| Town | of Lamo | ont | | Municipal Code: 0 |
| Location | Descriptio | n <u>v</u> | <u>/iew Location Map</u> (url to the pdf location map) | |
| Twp | Rge | Mer | Longitude | Latitude |
| 55 | 19 | W4 | 112°48' | 53°46' |
| ncorpora | ation Histor | ry | | |
| Incorpora Municipa | ation Histor | r y Document | Search (url to search results page of Annexation PDF's) | May 21, 1069 |
| Incorpora <u>Municipa</u> <u>Status</u> : | ation Histor I Boundary Tow | ry <u>Document</u> n | <u>Search</u> (url to search results page of Annexation PDF's) <u>Effective Date</u> : | • |
| Incorpora <u>Municipa</u> <u>Status</u> : <u>Authority</u> | ation Histor I Boundary Tow <u>/</u> : Ord | r y Document n er in Counc | <u>Search</u> (url to search results page of Annexation PDF's) <u>Effective Date</u> : cil 986/68 <u>Authority Date</u> : | • |
| Incorpora <u>Municipa</u> <u>Status</u> : <u>Authority</u> <u>Gazette</u> : | ation Histor I Boundary Tow <u>ư</u> : Ord Jun | ry <u>Document</u> n er in Counc 15, 1968, j | <u>Search</u> (url to search results page of Annexation PDF's) <u>Effective Date</u> : cil 986/68 <u>Authority Date</u> : | • |
| Incorpora <u>Municipa</u> <u>Status</u> : <u>Authority</u> <u>Gazette</u> : | ation Histor I Boundary Tow <u>ư</u> : Ord Jun | ry <u>Document</u> n er in Counc 15, 1968, j | <u>Search</u> (url to search results page of Annexation PDF's) <u>Effective Date</u> : cil 986/68 p. 1438 | • |
| Incorpora <u>Municipa</u> <u>Status</u> : <u>Authority</u> | ation Histor I Boundary Tow <u>ư</u> : Ord Jun | ry <u>Document</u> n er in Cound 15, 1968, j med as the | <u>Search</u> (url to search results page of Annexation PDF's) <u>Effective Date</u> : cil 986/68 p. 1438 | : May 28, 1968 |
| Incorpora <u>Municipa</u> <u>Status</u> : <u>Authority</u> <u>Gazette</u> : <u>Commen</u> | ation Histor I Boundary Tow χ: Ord Jun tts: Forr Villa | ry <u>Document</u> n er in Cound 15, 1968, j med as the | <u>Search</u> (url to search results page of Annexation PDF's) <u>Effective Date</u> : cil 986/68 p. 1438 Town of Lamont. <u>Effective Date</u> : <u>Effective Date</u> : | : May 28, 1968 June 14, 1910 |
| Incorpora <u>Municipa</u> <u>Status</u> : <u>Authority</u> <u>Gazette</u> : <u>Commen</u> <u>Status</u> : | ation Histor I Boundary Tow <u>2</u> : Ord Jun <u>ats</u> : Forr Villa <u>2</u> : Ord Jun | ry Document n er in Cound 15, 1968, med as the nge er in Cound 30, 1910, | <u>Search</u> (url to search results page of Annexation PDF's) Effective Date: cil 986/68 p. 1438 Town of Lamont. Effective Date: cil | : May 28, 1968 June 14, 1910 |

The Municipal Profiles are a compilation of statistical, financial, and other information about municipalities in the Province of Alberta. The information is based on reports submitted and data made available to Alberta Municipal Affairs as of today. The Ministry is not responsible for the accuracy of the information. Users are encouraged to verify the accuracy of the information contained in the Municipal Profiles before relving on it



Contacts Profile

Created on 6/27/2025 12:49:20PM

Town of Lamont

Web Site: www.lamont.ca

Email: general@lamont.ca

Hours of Operation:

Municipal Code: 0197

PO Bag 330 Lamont, AB T0B 2R0 Phone: 780-895-2010 Fax: 780-895-2595

Mayor Jody Foulds Email: jody.f@lamont.ca

8:30am-4:00pm Mon-Fri

Councillors

Al Harvey Linda Sieker Colleen Holowaychuk David Taylor Perry Koroluk Vacant

Chief Administrative Officer

Tyler Edworthy Email: tyler.e@lamont.ca

MLA & Constituency

Honourable Jackie Armstrong-Homeniuk, Fort Saskatchewan-Vegreville



Statistics Profile Created on 6/27/2025 12:50:57PM

Town of Lamont

Municipal Code:0197

Membership in regional services commissions

John S.Batiuk Regional Water Commission

St. Michael Regional Solid Waste Commission

| | <u>2021</u> | <u>2020</u> | <u>2019</u> | <u>2018</u> | <u>2017</u> |
|--|-------------|-------------|-------------|-------------|-------------|
| Population | | | 1,774 | 1,774 | 1,774 |
| Total Full-Time Municipal Positions | 14 | 14 | 13 | 13 | 13 |
| Total Area of Municipality (Hectares) | 921.0 | 921.0 | 921.0 | 910.0 | 910.0 |
| Number of Hamlets (Specialized Municipalities & Municipal Districts Only) | | | | | |
| Length of all Open Roads Maintained (Kilometers) | 20.00 | 20.00 | 20.00 | 20.00 | 20.00 |
| Water Mains Length (Kilometers) | 15.00 | 15.00 | 15.00 | 15.00 | 15.00 |
| Wastewater Mains Length (Kilometers) | 16.00 | 16.00 | 16.00 | 16.00 | 16.00 |
| Storm Drainage Mains Length (Kilometers) | 2.00 | 2.00 | 2.00 | 2.00 | 2.00 |
| Number of Residences (Summer Villages Only) | | | | | |
| Number of Dwelling Units | 718 | 718 | 718 | 718 | 715 |

lberta Government

Municipal Code: 0197

Created on 6/27/2025 12:52:49PM

Town of Lamont

| Assets | <u>2021</u> | <u>2020</u> | <u>2019</u> |
|---|---------------------|--------------|-------------------------|
| | \$5,867,161 | \$5,060,767 | \$4,961,890 |
| Cash and Temporary Investments Taxes & Grants in Place of Taxes Receivable | φ 5 ,007,101 | \$3,000,707 | φ 4 ,901,090 |
| Current | 92,834 | 72,068 | 142,276 |
| Arrears | 104,991 | 145,255 | 66,717 |
| Allowance | (46,172) | (137,264) | (131,130) |
| Receivable From Other Governments | 43,403 | 216,158 | 28,421 |
| Loans Receivable | 0 | 0 | 20,121 |
| Trade and Other Receivables | 231,209 | 373,775 | 414,117 |
| Debt Charges Recoverable | 0 | 0 | 0 |
| Inventories Held for Resale | | | · |
| Land | 0 | 0 | 118,000 |
| Other | 0 | 0 | 0 |
| Long Term Investments | 0 | 0 | 0 |
| Other Current Assets | 0 | 0 | 0 |
| Other Long Term Assets | 0 | 0 | 0 |
| Total Financial Assets | \$6,293,426 | \$5,730,759 | \$5,600,291 |
| Liabilities — | | | |
| Temporary Loans Payable | \$0 | \$0 | \$0 |
| Payable to Other Governments | 0 | 0 | 0 |
| Accounts Payable & Accrued Liabilities | 252,777 | 173,296 | 265,727 |
| Deposit Liabilities | 495,278 | 491,929 | 488,715 |
| Deferred Revenue | 64,784 | 325,591 | 51,273 |
| Long Term Debt | 1,042,881 | 1,143,022 | 1,239,530 |
| Other Current Liabilities | 0 | 0 | 0 |
| Other Long Term Liabilities | 0 | 0 | 0 |
| Total Liabilities | \$1,855,720 | \$2,133,838 | \$2,045,245 |
| Net Financial Assets (Net Debt) | \$4,437,706 | \$3,596,921 | \$3,555,046 |
| Non-Financial Assets | | | |
| Tangible Capital Assets | \$18,048,721 | \$18,391,599 | \$18,410,094 |
| Inventory for Consumption | 500 | 500 | 500 |
| Prepaid Expenses | 0 | 2,735 | 1,754 |
| Total Non-Financial Assets | \$18,049,221 | \$18,394,834 | \$18,412,348 |
| Accumulated Surplus | \$22,486,927 | \$21,991,755 | \$21,967,394 |



Created on 6/27/2025 12:52:49PM

| Town of Lamont | | Μι | unicipal Code: 0197 |
|-----------------------------------|-------------|-------------|---------------------|
| Accumulated Surplus | <u>2021</u> | <u>2020</u> | <u>2019</u> |
| Unrestricted Surplus | 2,924,191 | 2,248,237 | 2,162,743 |
| Restricted Surplus | 2,556,896 | 2,494,941 | 2,634,087 |
| Equity in Tangible Capital Assets | 17,005,840 | 17,248,577 | 17,170,564 |

| | <u>2021</u> | <u>2020</u> | <u>2019</u> |
|------------------------|-------------|-------------|-------------|
| Debt Limit Information | | | |
| Debt limit | 5,574,978 | 5,324,825 | 5,473,404 |
| Actual debt | 1,042,881 | 1,143,022 | 1,239,530 |
| Debt servicing limit | 929,163 | 887,471 | 912,234 |
| Actual servicing | 145,102 | 145,102 | 145,102 |
| | | | |
| Education Taxes | 465,492 | 481,526 | 492,563 |

lberta Government

Property Tax Rates Profile

Created on 6/27/2025 12:53:43PM

Municipal Code:

Property Tax Rates (expressed in mills)

1berta Government

Assessment Profile

Created on 6/27/2025 12:54:54PM

| Town of Lamont | | | Municipal Code: 0197 |
|---|-----------------------------|----------------------------|----------------------|
| | <u>2024</u> | <u>2023</u> | <u>2022</u> |
| Equalized Assessment | | | |
| Residential | \$136,015,666 | \$135,961,183 | \$133,364,277 |
| Farmland | 198,000 | 198,000 | 198,000 |
| Non-residential | 24,770,711 | 23,955,340 | 24,301,368 |
| Non-residential linear | 3,012,710 | 2,766,560 | 2,986,220 |
| Non-residential railway | 0 | 0 | 0 |
| Non-res. co-generating M&E | 0 | 0 | 0 |
| Machinery and equipment | 211,820 | 202,860 | 366,940 |
| Total = | \$164,208,907 | \$163,083,943 | \$161,216,805 |
| Equalized municipal tax rates* | 0 | 0 | 0.0112 |
| * The formula is to divide prior year's Municipal | Property Taxes by current y | year's Total Equalized Ass | essment |
| Assessment Statistics | | | |
| Total assessment services cost | \$0 | \$0 | \$0 |
| Number of Asst. Complaints Heard by Assessment Review Board | 0 | 0 | 0 |

| Gove | erta p | | Location and History Profile Created on 6/27/2025 12:47:26PM | |
|---|--|---|---|--|
| Town | of Legal | | | Municipal Code: 02 |
| Location | Descriptio | n | View Location Map (url to the pdf location map) | |
| Twp | Rge | Mer | Longitude | Latitude |
| 57 | 25 | W4 | 113°35' | 53°57' |
| Incorpora | ghbour: St | ry | | |
| Incorpora | ation Histor | ry | County <u>nt Search</u> (url to search results page of Annexation PDF's) | |
| Incorpora Municipa | ation Histor | r y Documer | | • |
| Incorpora Municipa <u>Status</u> : | ation Histor Boundary Tow | r y Documer n | nt Search (url to search results page of Annexation PDF's) | • |
| Incorpora <u>Municipa</u> <u>Status</u> : <u>Authority</u> <u>Gazette</u> : | ation Histor I Boundary Tow <u>/</u> : Ordo Nov | r y Documer n er in Cou . 29, 199 | nt Search (url to search results page of Annexation PDF's) Effective Date: ncil 480/97 Authority Date: 7, p. 2369 | - |
| Incorpora <u>Municipa</u> <u>Status</u> : <u>Authority</u> <u>Gazette</u> : | ation Histor I Boundary Tow <u>/</u> : Ordo Nov | r y Documer n er in Cou . 29, 199 | nt Search (url to search results page of Annexation PDF's) Effective Date: ncil 480/97 Authority Date: | - |
| Incorpora <u>Municipa</u> <u>Status</u> : <u>Authority</u> <u>Gazette</u> : <u>Commen</u> | ation Histor I Boundary Tow <u>/</u> : Ordo Nov | r y Documer n er in Cou . 29, 199 prporated | nt Search (url to search results page of Annexation PDF's) Effective Date: ncil 480/97 Authority Date: 7, p. 2369 | October 28, 1997 |
| Incorpora | ation Histor I Boundary Tow Tow <u>ts</u> : Orde Nov <u>ts</u> : Inco Villa | r y Documer n er in Cou . 29, 199 prporated | nt Search (url to search results page of Annexation PDF's) Effective Date: Authority Date: 7, p. 2369 as the Town of Legal. Effective Date: Effective Date: | January 01, 1998 October 28, 1997 February 20, 1914 February 20, 1914 |
| Incorpora <u>Municipa</u> <u>Status</u> : <u>Authority</u> <u>Gazette</u> : <u>Commen</u> <u>Status</u> : | ation Histor I Boundary Τοw (: Ord Nov (ts: Inco Villa (: Mini | ry Documer n er in Cou . 29, 199 rporated | nt Search (url to search results page of Annexation PDF's) Effective Date: Authority Date: 7, p. 2369 as the Town of Legal. Effective Date: Effective Date: | October 28, 1997 February 20, 1914 |



Contacts Profile

Created on 6/27/2025 12:49:20PM

Town of Legal

Web Site: www.legal.ca

Email: main@legal.ca

Hours of Operation:

8:30am-4:30pm Mon-Fri

Mayor

Carol Tremblay Email: ctremblay@legal.ca

Councillors

Andy Beaton Fred Malott Pat Hills

Trina Jones

Chief Administrative Officer

Robert Proulx Email: rproulx@legal.ca

MLA & Constituency

Honourable Dale Nally, Morinville-St. Albert

The Municipal Profiles are a compilation of statistical, financial, and other information about municipalities in the Province of Alberta. The information is based on reports submitted and data made available to Alberta Municipal Affairs as of today. The Ministry is not responsible for the accuracy of the information. Users are encouraged to verify the accuracy of the information contained in the Municipal Profiles before relying on it

Municipal Code: 0202

PO Box 390 Legal, AB T0G 1L0 Phone: 780-961-3773 Fax: 780-961-4133



Statistics Profile Created on 6/27/2025 12:50:57PM

Town of Legal

Municipal Code:0202

Membership in regional services commissions

Roseridge Waste Management Services Commission

| | <u>2021</u> | <u>2020</u> | <u>2019</u> | <u>2018</u> | <u>2017</u> |
|--|-------------|-------------|-------------|-------------|-------------|
| Population | | | 1,345 | 1,345 | 1,345 |
| Total Full-Time Municipal Positions | 9 | 9 | 8 | 8 | 8 |
| Total Area of Municipality (Hectares) | 327.0 | 327.0 | 327.0 | 322.0 | 322.0 |
| Number of Hamlets (Specialized Municipalities & Municipal Districts Only) | | | | | |
| Length of all Open Roads Maintained (Kilometers) | 19.17 | 19.17 | 19.17 | 17.75 | 17.75 |
| Water Mains Length (Kilometers) | 36.09 | 36.09 | 36.09 | 30.94 | 30.94 |
| Wastewater Mains Length (Kilometers) | 8.87 | 8.87 | 8.87 | 7.35 | 7.35 |
| Storm Drainage Mains Length (Kilometers) | 0.58 | 0.58 | 0.58 | 0.25 | 0.25 |
| Number of Residences (Summer Villages Only) | | | | | |
| Number of Dwelling Units | 491 | 491 | 487 | 490 | 487 |

lberta Government

Created on 6/27/2025 12:52:49PM

Town of Legal

| Assets | <u>2021</u> | <u>2020</u> | <u>2019</u> |
|---|--------------|-------------------------|--------------|
| Cash and Temporary Investments | \$3,918,567 | \$3,435,208 | \$3,344,879 |
| Taxes & Grants in Place of Taxes Receivable | φ0,010,007 | ψ0, 4 00,200 | ψ0,044,070 |
| Current | 34,055 | 31,795 | 25,860 |
| Arrears | 18,033 | 14,471 | 7,504 |
| Allowance | 0 | 0 | ,004 0 |
| Receivable From Other Governments | 135,060 | 620,822 | 523,954 |
| Loans Receivable | 0 | 0 | 0 |
| Trade and Other Receivables | 37,002 | 40,453 | 23,454 |
| Debt Charges Recoverable | 0 | 0 | 0 |
| Inventories Held for Resale | | | |
| Land | 1 | 1 | 1 |
| Other | 0 | 0 | 0 |
| Long Term Investments | 0 | 0 | 0 |
| Other Current Assets | 0 | 0 | 0 |
| Other Long Term Assets | 0 | 0 | 0 |
| Total Financial Assets | \$4,142,718 | \$4,142,750 | \$3,925,652 |
| Liabilities | | | |
| Temporary Loans Payable | \$0 | \$0 | \$0 |
| Payable to Other Governments | 0 | 0 | 0 |
| Accounts Payable & Accrued Liabilities | 363,393 | 186,999 | 305,834 |
| Deposit Liabilities | 1,550 | 2,400 | 2,350 |
| Deferred Revenue | 303,935 | 738,428 | 716,226 |
| Long Term Debt | 900,000 | 0 | 0 |
| Other Current Liabilities | 0 | 0 | 0 |
| Other Long Term Liabilities | 0 | 0 | 0 |
| Total Liabilities | \$1,568,878 | \$927,827 | \$1,024,410 |
| Net Financial Assets (Net Debt) | \$2,573,840 | \$3,214,923 | \$2,901,242 |
| Non-Financial Assets | | | |
| Tangible Capital Assets | \$11,173,747 | \$9,660,587 | \$9,520,350 |
| Inventory for Consumption | 0 | 0 | 0 |
| Prepaid Expenses | 1,118 | 833 | 3,923 |
| Total Non-Financial Assets | \$11,174,865 | \$9,661,420 | \$9,524,273 |
| Accumulated Surplus | \$13,748,705 | \$12,876,343 | \$12,425,515 |

The Municipal Profiles are a compilation of statistical, financial, and other information about municipalities in the Province of Alberta. The information is based on reports submitted and data made available to Alberta Municipal Affairs as of today. The Ministry is not responsible for the accuracy of the information. Users are encouraged to verify the accuracy of the information contained in the Municipal Profiles before reliving on it

Municipal Code: 0202



Created on 6/27/2025 12:52:49PM

Town of Legal Municipal Code: 0202 <u>2021</u> <u>2020</u> <u>2019</u> **Accumulated Surplus Unrestricted Surplus** 1,465,671 1,375,810 1,206,101 **Restricted Surplus** 2,009,287 1,839,946 1,699,064 Equity in Tangible Capital Assets 10,273,747 9,660,587 9,520,350

| | <u>2021</u> | <u>2020</u> | <u>2019</u> |
|------------------------|-------------|-------------|-------------|
| Debt Limit Information | | | |
| Debt limit | 3,967,079 | 4,046,676 | 3,873,943 |
| Actual debt | 900,000 | 0 | 0 |
| Debt servicing limit | 661,180 | 674,446 | 645,657 |
| Actual servicing | 304,426 | 0 | 0 |
| | | | |
| Education Taxes | 349,578 | 344,193 | 345,039 |

lberta Government

Property Tax Rates Profile

Created on 6/27/2025 12:53:43PM

Municipal Code:

Property Tax Rates (expressed in mills)

Aberta Government

Assessment Profile

Created on 6/27/2025 12:54:55PM

| Town of Legal | | | Municipal Code: 0202 |
|---|-----------------------------|----------------------------|----------------------|
| | <u>2024</u> | <u>2023</u> | <u>2022</u> |
| Equalized Assessment | | | |
| Residential | \$123,404,179 | \$121,800,440 | \$122,587,317 |
| Farmland | 139,170 | 139,170 | 139,170 |
| Non-residential | 7,206,415 | 7,303,805 | 7,193,970 |
| Non-residential linear | 1,569,040 | 1,506,810 | 1,477,260 |
| Non-residential railway | 0 | 0 | 0 |
| Non-res. co-generating M&E | 0 | 0 | 0 |
| Machinery and equipment | 145,930 | 139,560 | 138,660 |
| Total = | \$132,464,734 | \$130,889,785 | \$131,536,377 |
| Equalized municipal tax rates* | 0 | 0 | 0.0084 |
| * The formula is to divide prior year's Municipal | Property Taxes by current y | year's Total Equalized Ass | sessment |
| Assessment Statistics | | | |
| Total assessment services cost | \$0 | \$0 | \$0 |
| Number of Asst. Complaints Heard by Assessment Review Board | 0 | 0 | 0 |

| Albe Gover | nment | | Location and History Profile Created on 6/27/2025 12:47:27PM | |
|--|---|--|---|----------------------------------|
| Town c | of Magra | ath | | Municipal Code: 02 |
| Location E | Descriptio | n | View Location Map (url to the pdf location map) | |
| Twp | Rge | Mer | Longitude | Latitude |
| 5 | 22 | W4 | 112°52' | 49°25' |
| Incorporat | tion Histo | ry | - | |
| Incorporat | tion Histo | ry | County ont Search (url to search results page of Annexation PDF's) | |
| Rural neig Incorporat <u>Municipal</u> <u>Status</u> : | tion Histo | r y Docume | - | July 24, 1907 |
| Incorporat Municipal | tion Histo Boundary Tow | r y Docume n | nt <u>Search</u> (url to search results page of Annexation PDF's) | July 24, 1907 June 18, 1907 |
| Incorporat Municipal Status: Authority: Gazette: | tion Histor Boundary Tow : Ord Aug | r y Docume n er in Cou 15, 190 | ant Search (url to search results page of Annexation PDF's) Effective Date: uncil 419/07 7, p. 5 | • |
| Incorporat <u>Municipal</u> <u>Status</u> : <u>Authority</u> : | tion Histor Boundary Tow : Ord Aug | r y Docume n er in Cou 15, 190 | ant Search (url to search results page of Annexation PDF's) Effective Date: uncil 419/07 | • |
| Incorporat Municipal Status: Authority: Gazette: | tion Histor Boundary Tow : Ord Aug | r y Docume n er in Cou 15, 190 age of Ma | ant Search (url to search results page of Annexation PDF's) Effective Date: uncil 419/07 7, p. 5 | • |
| Incorporat Municipal Status: Authority: Gazette: Comment | tion Histor Boundary Tow : Ord Aug <u>s</u> : Villa | r y Docume n er in Cou 15, 190 ige of Ma | ant Search (url to search results page of Annexation PDF's) Effective Date: uncil 419/07 7, p. 5 agrath changes status to the Town of Magrath. | June 18, 1907 |
| Incorporat Municipal Status: Authority: Gazette: Comment Status: | tion Histor Boundary Tow : Ord Aug <u>s</u> : Villa : Villa | r y Docume n er in Cou 15, 190 ige of Ma | ant Search (url to search results page of Annexation PDF's) Effective Date: uncil 419/07 7, p. 5 agrath changes status to the Town of Magrath. uncil 377/01 | June 18, 1907 August 20, 1901 |

The Municipal Profiles are a compilation of statistical, financial, and other information about municipalities in the Province of Alberta. The information is based on reports submitted and data made available to Alberta Municipal Affairs as of today. The Ministry is not responsible for the accuracy of the information. Users are encouraged to verify the accuracy of the information contained in the Municipal Profiles before relving on it



Contacts Profile

Created on 6/27/2025 12:49:20PM

Town of Magrath

Web Site: <u>www.magrath.ca</u> Email: james@magrath.ca

Hours of Operation: 9:00am-5:00pm Mon-Fri

Mayor Byrne Cook Email: byrne@magrath.ca

Councillors

Ken Baker Darryl Christensen Gerard Baril Cynthia Ralph Joshua Bourelle Aaron Zaugg

Chief Administrative Officer

James Suffredine Email: james@magrath.ca

MLA & Constituency

Honourable Joseph Schow, Cardston-Siksika

The Municipal Profiles are a compilation of statistical, financial, and other information about municipalities in the Province of Alberta. The information is based on reports submitted and data made available to Alberta Municipal Affairs as of today. The Ministry is not responsible for the accuracy of the information. Users are encouraged to verify the accuracy of the information contained in the Municipal Profiles before relying on it

Municipal Code: 0211

PO Box 520 Magrath, AB T0K 1J0 Phone: 403-758-3212 Fax: 403-758-6333



Statistics Profile Created on 6/27/2025 12:50:58PM

Town of Magrath

Municipal Code:0211

Membership in regional services commissions

Chief Mountain Regional Solid Waste Services Commission Magrath and District Regional Water Services Commission Oldman River Regional Services Commission

| | <u>2021</u> | <u>2020</u> | <u>2019</u> | <u>2018</u> | <u>2017</u> |
|--|-------------|-------------|-------------|-------------|-------------|
| Population | | | 2,435 | 2,435 | 2,435 |
| Total Full-Time Municipal Positions | 14 | 14 | 14 | 14 | 14 |
| Total Area of Municipality (Hectares) | 582.0 | 582.0 | 582.0 | 626.4 | 626.4 |
| Number of Hamlets (Specialized Municipalities & Municipal Districts Only) | | | | | |
| Length of all Open Roads Maintained (Kilometers) | 26.00 | 22.00 | 22.00 | 22.00 | 22.00 |
| Water Mains Length (Kilometers) | 24.47 | 20.54 | 20.33 | 20.10 | 20.10 |
| Wastewater Mains Length (Kilometers) | 34.04 | 19.50 | 19.23 | 19.00 | 19.00 |
| Storm Drainage Mains Length (Kilometers) | 13.35 | 7.10 | 7.00 | 7.00 | 7.00 |
| Number of Residences (Summer Villages Only) | | | | | |
| Number of Dwelling Units | 830 | 819 | 819 | 819 | 819 |

lberta Government

Municipal Code: 0211

Created on 6/27/2025 12:52:50PM

Town of Magrath

| | <u>2021</u> | <u>2020</u> | <u>2019</u> |
|---|--------------|--------------|--------------|
| Assets | | | |
| Cash and Temporary Investments | \$924,098 | \$2,116,458 | \$1,318,248 |
| Taxes & Grants in Place of Taxes Receivable | | | |
| Current | 25,512 | 96,840 | 156,765 |
| Arrears | 133,828 | 76,720 | 91,744 |
| Allowance | 0 | 0 | 0 |
| Receivable From Other Governments | 401,868 | 193,873 | 519,809 |
| Loans Receivable | 0 | 0 | 0 |
| Trade and Other Receivables | 281,251 | 169,169 | 186,934 |
| Debt Charges Recoverable | 0 | 0 | 0 |
| Inventories Held for Resale | | | |
| Land | 587,576 | 587,576 | 318,935 |
| Other | 0 | 0 | 0 |
| Long Term Investments | 0 | 0 | 0 |
| Other Current Assets | 0 | 0 | 0 |
| Other Long Term Assets | 0 | 0 | 0 |
| Total Financial Assets | \$2,354,133 | \$3,240,636 | \$2,592,435 |
| Liabilities – | | | |
| Temporary Loans Payable | \$0 | \$0 | \$0 |
| Payable to Other Governments | 0 | 0 | 0 |
| Accounts Payable & Accrued Liabilities | 542,086 | 740,016 | 553,480 |
| Deposit Liabilities | 0 | 0 | 0 |
| Deferred Revenue | 28,859 | 545,834 | 405,000 |
| Long Term Debt | 1,342,385 | 1,523,570 | 1,715,396 |
| Other Current Liabilities | 0 | 0 | 0 |
| Other Long Term Liabilities | 0 | 0 | 0 |
| Total Liabilities | \$1,913,330 | \$2,809,420 | \$2,673,876 |
| Net Financial Assets (Net Debt) | \$440,803 | \$431,216 | \$(81,441) |
| Non-Financial Assets | | | |
| Tangible Capital Assets | \$28,599,204 | \$26,765,792 | \$25,743,941 |
| Inventory for Consumption | 108,974 | 85,894 | 76,113 |
| Prepaid Expenses | 106,351 | 102,174 | 92,585 |
| Total Non-Financial Assets | \$28,814,529 | \$26,953,860 | \$25,912,639 |
| Accumulated Surplus | \$29,255,332 | \$27,385,076 | \$25,831,198 |



Created on 6/27/2025 12:52:50PM

| Town of Magrath | | Μ | unicipal Code: 0211 |
|-----------------------------------|-------------|-------------|---------------------|
| | <u>2021</u> | <u>2020</u> | <u>2019</u> |
| Accumulated Surplus | | | |
| Unrestricted Surplus | 1,818,095 | 1,031,106 | 1,103,811 |
| Restricted Surplus | 180,418 | 1,111,748 | 698,842 |
| Equity in Tangible Capital Assets | 27,256,819 | 25,242,222 | 24,028,545 |

| | <u>2021</u> | <u>2020</u> | <u>2019</u> |
|------------------------|-------------|-------------|-------------|
| Debt Limit Information | | | |
| Debt limit | 6,537,378 | 5,793,495 | 6,043,074 |
| Actual debt | 1,342,385 | 1,523,570 | 1,715,396 |
| Debt servicing limit | 1,089,563 | 965,583 | 1,007,179 |
| Actual servicing | 213,245 | 213,245 | 252,701 |
| | | | |
| Education Taxes | 578,858 | 553,156 | 533,034 |

lberta Government

Property Tax Rates Profile

Created on 6/27/2025 12:53:43PM

Municipal Code:

Property Tax Rates (expressed in mills)

1berta Government

Assessment Profile

Created on 6/27/2025 12:54:55PM

| Town of Magrath | | | Municipal Code: 0211 |
|---|---------------------------|----------------------------|----------------------|
| | <u>2024</u> | <u>2023</u> | <u>2022</u> |
| Equalized Assessment | | | |
| Residential | \$249,499,256 | \$219,892,720 | \$208,343,783 |
| Farmland | 69,910 | 70,400 | 68,040 |
| Non-residential | 13,029,448 | 11,457,952 | 11,368,245 |
| Non-residential linear | 3,682,340 | 2,473,340 | 2,430,630 |
| Non-residential railway | 0 | 0 | 0 |
| Non-res. co-generating M&E | 0 | 0 | 0 |
| Machinery and equipment | 1,450,090 | 1,403,920 | 1,652,580 |
| Total = | \$267,731,044 | \$235,298,332 | \$223,863,278 |
| Equalized municipal tax rates* | 0 | 0 | 0.0083 |
| • * The formula is to divide prior year's Municipal | Property Taxes by current | year's Total Equalized Ass | essment |
| Assessment Statistics | | | |
| Total assessment services cost | \$0 | \$0 | \$0 |
| Number of Asst. Complaints Heard by Assessment Review Board | 0 | 0 | 0 |

| Gove | ernment | | Created on 6/27/2025 12:47:27PM | | |
|---|---|---|--|-----------------------------------|---------------------------------------|
| Town | of Mann | ing | | | Municipal Code: 0 |
| Location | Descriptio | n | View Location Map (url to the pdf location map) | | |
| Twp | Rge | Mer | Loi | ngitude | Latitude |
| 91 | 23 | W5 | | 117°37' | 56°55' |
| ncorpora | ation Histor | у У | Northern Lights | | |
| Incorpora | ation Histor | у У | Northern Lights nt Search (url to search results page of Annexation I | PDF's) | |
| Incorpora Municipa | ation Histor | 'y Docume | nt <u>Search</u> (url to search results page of Annexation I | <u>ve Date</u> : | January 01, 1957 |
| Incorpora <u>Municipa</u> <u>Status</u> : Authority | ation Histor I Boundary Tow <u>y</u> : Ord | y Docume n er in Cou | nt Search (url to search results page of Annexation I <u>Effectiv</u> Incil 81/57 <u>Authori</u> | | January 01, 1957 January 17, 1957 |
| Incorpora <u>Municipa</u> <u>Status</u> : <u>Authority</u> <u>Gazette</u> : | ation Histor I Boundary Tow Y: Ord Feb | y Docume n er in Cou 15, 195 | nt Search (url to search results page of Annexation I Effectiv Incil 81/57 <u>Authori</u> 7, p. 231 | <u>ve Date</u> : | • |
| Incorpora <u>Municipa</u> <u>Status</u> : <u>Authority</u> <u>Gazette</u> : | ation Histor I Boundary Tow Y: Ord Feb | y Docume n er in Cou 15, 195 | nt Search (url to search results page of Annexation I <u>Effectiv</u> Incil 81/57 <u>Authori</u> | <u>ve Date</u> : | • |
| Incorpora <u>Municipa</u> <u>Status</u> : <u>Authority</u> <u>Gazette</u> : <u>Commen</u> | ation Histor I Boundary Tow Y: Ord Feb | y Docume n er in Cou 15, 195 ned as th | nt Search (url to search results page of Annexation I Effectiv Incil 81/57 <u>Authori</u> 7, p. 231 ne Town of Manning. | <u>ve Date</u> : | • |
| Incorpora | ation Histor I Boundary Tow Y: Ord Feb nts: Forr Villa | y Docume n er in Cou 15, 195 ned as th | nt Search (url to search results page of Annexation I Effectiv Incil 81/57 <u>Authori</u> 7, p. 231 ne Town of Manning. <u>Effectiv</u> | <u>ve Date</u> : ity Date: | January 17, 1957 |
| Incorpora <u>Municipa</u> <u>Status</u> : <u>Authority</u> <u>Gazette</u> : <u>Commen</u> <u>Status</u> : | ation Histor I Boundary Tow Y: Ord Feb <u>hts</u> : Forr Villa Y: Mini | y Docume n er in Cou 15, 195 ned as th ge sterial O | nt Search (url to search results page of Annexation I Effectiv Incil 81/57 <u>Authori</u> 7, p. 231 ne Town of Manning. <u>Effectiv</u> | ve Date: ity Date: ve Date: | January 17, 1957 December 31, 1951 |



Contacts Profile

Created on 6/27/2025 12:49:21PM

Town of Manning

Web Site: www.manning.ca

Email: info@manning.ca

Hours of Operation:

8:00am-5:00pm Mon-Thur; 8:00am-3:00pm Fri

Mayor

Robert J. McLeod Email: mcleodrobj@gmail.com

Councillors

Trevor Fredrickson Morley Schamehorn Keith Hutchison

Gregory Pasichnuk

Chief Administrative Officer

April Doll Email: cao@manning.ca

MLA & Constituency

Honourable Dan Williams, Peace River

The Municipal Profiles are a compilation of statistical, financial, and other information about municipalities in the Province of Alberta . The information is based on reports submitted and data made available to Alberta Municipal Affairs as of today. The Ministry is not responsible for the accuracy of the information. Users are encouraged to verify the accuracy of the information contained in the Municipal Profiles before relvina on it 1

Municipal Code: 0212

PO Box 125 Manning, AB T0H 2M0 Phone: 780-836-3606 Fax: 780-836-3570



Statistics Profile Created on 6/27/2025 12:50:58PM

Town of Manning

Municipal Code:0212

Membership in regional services commissions

Long Lake Regional Waste Management Services Commission

| | <u>2021</u> | <u>2020</u> | <u>2019</u> | <u>2018</u> | <u>2017</u> |
|--|-------------|-------------|-------------|-------------|-------------|
| Population | | | 1,183 | 1,183 | 1,183 |
| Total Full-Time Municipal Positions | 10 | 9 | 8 | 8 | 8 |
| Total Area of Municipality (Hectares) | 418.0 | 418.0 | 418.0 | 258.0 | 258.0 |
| Number of Hamlets (Specialized Municipalities & Municipal Districts Only) | | | | | |
| Length of all Open Roads Maintained (Kilometers) | 14.00 | 14.00 | 14.00 | 14.00 | 14.00 |
| Water Mains Length (Kilometers) | 15.50 | 15.50 | 15.50 | 15.50 | 15.50 |
| Wastewater Mains Length (Kilometers) | 12.00 | 12.00 | 12.00 | 12.00 | 12.00 |
| Storm Drainage Mains Length (Kilometers) | 3.00 | 3.00 | 3.00 | 3.00 | 3.00 |
| Number of Residences (Summer Villages Only) | | | | | |
| Number of Dwelling Units | 655 | 654 | 654 | 654 | 654 |

herta

Created on 6/27/2025 12:52:50PM

Town of Manning

<u>2021</u> 2020 <u>2019</u> Assets \$1,025,960 \$148,802 \$941,223 Cash and Temporary Investments Taxes & Grants in Place of Taxes Receivable 94,457 Current 123,333 122,604 Arrears 19,018 126,036 34,227 0 0 0 Allowance 842,409 452,059 208,639 **Receivable From Other Governments** 0 Loans Receivable 0 0 Trade and Other Receivables 487,722 366,122 438,891 **Debt Charges Recoverable** 0 0 0 Inventories Held for Resale Land 0 0 0 Other 0 0 0 496.257 172,192 163.257 Long Term Investments 0 0 0 Other Current Assets 0 0 0 Other Long Term Assets **Total Financial Assets** \$2,180,965 \$2,965,823 \$1,116,420 Liabilities \$0 \$0 \$0 **Temporary Loans Payable** Payable to Other Governments 0 0 0 385,545 255,426 193,337 Accounts Payable & Accrued Liabilities **Deposit Liabilities** 3,405 3,855 5,105 **Deferred Revenue** 1,162,185 726,676 400,526 Long Term Debt 1,414,765 1,551,359 1,414,337 Other Current Liabilities 0 0 0 0 0 0 Other Long Term Liabilities **Total Liabilities** \$2,965,900 \$2,537,316 \$2,013,305 \$(77) \$(356,351) \$(896,885) Net Financial Assets (Net Debt) **Non-Financial Assets Tangible Capital Assets** \$23,583,820 \$24,415,892 \$25,227,076 Inventory for Consumption 228,185 199,593 171,860 Prepaid Expenses 93,357 96,241 94,203 **Total Non-Financial Assets** \$23,905,362 \$24,711,726 \$25,493,139 **Accumulated Surplus** \$23,905,285 \$24,355,375 \$24,596,254

The Municipal Profiles are a compilation of statistical, financial, and other information about municipalities in the Province of Alberta. The information is based on reports submitted and data made available to Alberta Municipal Affairs as of today. The Ministry is not responsible for the accuracy of the information. Users are encouraged to verify the accuracy of the information contained in the Municipal Profiles before relving on it

Municipal Code: 0212



Created on 6/27/2025 12:52:50PM

| Town of Manning | | M | unicipal Code: 0212 |
|-----------------------------------|-------------|-------------|---------------------|
| | <u>2021</u> | <u>2020</u> | <u>2019</u> |
| Accumulated Surplus | | | |
| Unrestricted Surplus | 1,638,500 | 1,392,893 | 685,569 |
| Restricted Surplus | 97,730 | 97,948 | 97,946 |
| Equity in Tangible Capital Assets | 22,169,055 | 22,864,534 | 23,812,739 |

| | <u>2021</u> | <u>2020</u> | <u>2019</u> |
|------------------------|-------------|-------------|-------------|
| Debt Limit Information | | | |
| Debt limit | 6,679,968 | 7,071,363 | 6,826,583 |
| Actual debt | 1,414,765 | 1,551,358 | 1,414,337 |
| Debt servicing limit | 1,113,328 | 1,178,561 | 1,137,764 |
| Actual servicing | 159,041 | 159,041 | 147,139 |
| | | | |
| Education Taxes | 328,780 | 340,610 | 338,450 |

lberta Government

Property Tax Rates Profile

Created on 6/27/2025 12:53:43PM

Municipal Code:

Property Tax Rates (expressed in mills)

1berta Government

Assessment Profile

Created on 6/27/2025 12:54:55PM

| Town of Manning | | | Municipal Code: 0212 |
|---|-----------------------------|----------------------------|----------------------|
| | <u>2024</u> | <u>2023</u> | <u>2022</u> |
| Equalized Assessment | | | |
| Residential | \$88,936,531 | \$83,901,366 | \$82,986,203 |
| Farmland | 13,770 | 13,770 | 13,770 |
| Non-residential | 25,698,632 | 26,743,730 | 25,673,697 |
| Non-residential linear | 2,168,930 | 2,081,580 | 2,076,430 |
| Non-residential railway | 0 | 0 | 0 |
| Non-res. co-generating M&E | 0 | 0 | 0 |
| Machinery and equipment | 0 | 0 | 0 |
| Total = | \$116,817,863 | \$112,740,446 | \$110,750,100 |
| Equalized municipal tax rates* | 0 | 0 | 0.0131 |
| * The formula is to divide prior year's Municipal | Property Taxes by current y | /ear's Total Equalized Ass | essment |
| Assessment Statistics | | | |
| Total assessment services cost | \$0 | \$0 | \$0 |
| Number of Asst. Complaints Heard by Assessment Review Board | 0 | 0 | 0 |

| Gover | nment | | Created on 6/27/2025 12:47:27 | PM | |
|--|--|---|--|---|----------------------------------|
| Town o | of Maye | rthorp | e | | Municipal Code: 02 |
| Location D | Descriptio | n | View Location Map (url to the pdf | location map) | |
| Twp 57 | Rge 8 | Mer W5 | | Longitude 115°8' | Latitude 53°57' |
| ncorporat | tion Histor | ſy | | e of Annexation PDF's) | |
| ncorporat Municipal | tion Histor Boundary | r y Docume | nne County <u>nt Search</u> (url to search results pag | | March 20, 1961 |
| Incorporat Municipal <u>Status</u> : | tion Histor Boundary Tow | r y Docume n | | Effective Date: | March 20, 1961 March 20, 1961 |
| Incorporat <u>Municipal</u> <u>Status</u> : <u>Authority</u> : | tion Histor Boundary Tow : Orde | r y Docume n er in Cou | nt Search (url to search results pag uncil 412/61 | | March 20, 1961 March 20, 1961 |
| Incorporat Municipal Status: Authority: Gazette: | tion Histor Boundary Tow : Orde Mar | r y Docume n er in Cou 30, 196 | nt Search (url to search results pag | Effective Date: | , |
| Rural neig Incorporat <u>Municipal</u> <u>Status</u> : <u>Authority</u> : <u>Gazette</u> : <u>Comment</u> <u>Status</u> : | tion Histor Boundary Tow : Orde Mar | r y Docume n er in Cou 30, 196 ned as ti | <u>nt Search</u> (url to search results pag uncil 412/61 1, p. 537 | Effective Date: | |
| Incorporat <u>Municipal</u> <u>Status</u> : <u>Authority</u> : <u>Gazette</u> : <u>Comment</u> | tion Histor Boundary Tow : Orde Mar <u>s</u> : Forr Villa | r y Docume n er in Cou 30, 196 ned as ti | nt Search (url to search results pag uncil 412/61 1, p. 537 he Town of Mayerthorpe. | Effective Date: Authority Date: | March 20, 1961 |
| Incorporat Municipal Status: Authority: Gazette: Comment Status: | tion Histor Boundary Tow : Orde Mar <u>s</u> : Forr Silla : Mini Mar | ry Docume n er in Cou 30, 196 ned as th nge sterial O 15, 192 | nt Search (url to search results pag uncil 412/61 1, p. 537 he Town of Mayerthorpe. | Effective Date: Authority Date: Effective Date: | March 20, 1961 March 05, 1927 |



Contacts Profile

Created on 6/27/2025 12:49:21PM

Town of Mayerthorpe

Web Site: <u>www.mayerthorpe.ca</u> Email: admin@mayerthorpe.ca

Hours of Operation:

8:30am-4:30pm Mon-Fri

Mayor

Janet Jabush Email: janet.jabush@mayerthorpe.ca

Councillors

Pat Burns Sandra Morton

Anna Greenwood Esther E Sonnenberg Kyler Mason Rebecca Wells

Chief Administrative Officer

Christopher Leggett Email: cao@mayerthorpe.ca

MLA & Constituency

Shane Getson, Lac Ste. Anne-Parkland

The Municipal Profiles are a compilation of statistical, financial, and other information about municipalities in the Province of Alberta. The information is based on reports submitted and data made available to Alberta Municipal Affairs as of today. The Ministry is not responsible for the accuracy of the information. Users are encouraged to verify the accuracy of the information contained in the Municipal Profiles before relying on it

Municipal Code: 0215

PO Box 420 Mayerthorpe, AB T0E 1N0 **Phone:** 780-786-2416 **Fax:** 780-786-4590



Statistics Profile Created on 6/27/2025 12:50:58PM

Town of Mayerthorpe

Municipal Code:0215

Membership in regional services commissions

Capital Region Assessment Services Commission Highway 43 East Waste Commission

| | <u>2021</u> | <u>2020</u> | <u>2019</u> | <u>2018</u> | <u>2017</u> |
|--|-------------|-------------|-------------|-------------|-------------|
| Population | | | 1,320 | 1,320 | 1,320 |
| Total Full-Time Municipal Positions | 8 | 10 | 10 | 10 | 10 |
| Total Area of Municipality (Hectares) | 350.0 | 350.0 | 350.0 | 350.4 | 380.0 |
| Number of Hamlets (Specialized Municipalities & Municipal Districts Only) | | | | | |
| Length of all Open Roads Maintained (Kilometers) | 19.12 | 19.12 | 19.12 | 18.29 | 16.00 |
| Water Mains Length (Kilometers) | 20.93 | 20.93 | 20.51 | 20.51 | 18.57 |
| Wastewater Mains Length (Kilometers) | 18.47 | 18.47 | 18.47 | 17.66 | 15.50 |
| Storm Drainage Mains Length (Kilometers) | 4.11 | 4.11 | 4.11 | 3.43 | 3.50 |
| Number of Residences (Summer Villages Only) | | | | | |
| Number of Dwelling Units | 612 | 607 | 609 | 608 | 609 |



Created on 6/27/2025 12:52:50PM

Town of Mayerthorpe

<u>2021</u> 2020 <u>2019</u> Assets \$461,200 \$5,916 \$397,219 Cash and Temporary Investments Taxes & Grants in Place of Taxes Receivable Current 215,660 222,599 114,147 Arrears 308,838 185,570 137,900 (190.643)(37, 697)(10, 426)Allowance **Receivable From Other Governments** 99,615 158,900 186,389 Loans Receivable 0 0 Trade and Other Receivables 163,656 166,218 234,826 **Debt Charges Recoverable** 0 0 Inventories Held for Resale Land 70,020 70,020 70,020 Other 0 0 8,814 9.029 7,279 Long Term Investments 0 0 Other Current Assets 977,197 Other Long Term Assets 836,326 889,487 **Total Financial Assets** \$1,518,202 \$2,061,345 \$2,178,532 Liabilities \$137,047 \$350,000 \$0 **Temporary Loans Payable** Payable to Other Governments 0 0 0 574,605 439,821 467,519 Accounts Payable & Accrued Liabilities **Deposit Liabilities** 2,575 2,375 2,375 **Deferred Revenue** 401,526 323,045 581,867 Long Term Debt 2,852,147 3,014,904 3,206,494 Other Current Liabilities 25,000 0 0 Other Long Term Liabilities 0 **Total Liabilities** \$3,992,900 \$4,130,145 \$4,258,255 \$(2,474,698) \$(2,068,800) \$(2,079,723) Net Financial Assets (Net Debt) **Non-Financial Assets Tangible Capital Assets** \$29,184,470 \$29,995,775 \$28,594,425 Inventory for Consumption 149,110 155,376 105,794 Prepaid Expenses 44,919 26,802 33,625 **Total Non-Financial Assets** \$29,378,499 \$30,177,953 \$28,733,844 **Accumulated Surplus** \$26,903,801 \$28,109,153 \$26,654,121

The Municipal Profiles are a compilation of statistical, financial, and other information about municipalities in the Province of Alberta . The information is based on reports submitted and data made available to Alberta Municipal Affairs as of today. The Ministry is not responsible for the accuracy of the information. Users are encouraged to verify the accuracy of the information contained in the Municipal Profiles before relvina on it

Municipal Code: 0215

0

0

0

0

0

0



Created on 6/27/2025 12:52:50PM

| Town of Mayerthorpe | | Μι | unicipal Code: 0215 |
|-----------------------------------|-------------|-------------|---------------------|
| Accumulated Surplus | <u>2021</u> | <u>2020</u> | <u>2019</u> |
| Unrestricted Surplus | (700,890) | (241,360) | (194,117) |
| Restricted Surplus | 436,042 | 480,155 | 483,108 |
| Equity in Tangible Capital Assets | 27,168,649 | 27,870,358 | 26,365,130 |

| | <u>2021</u> | <u>2020</u> | <u>2019</u> |
|------------------------|-------------|-------------|-------------|
| Debt Limit Information | | | |
| Debt limit | 5,228,454 | 5,767,367 | 5,760,069 |
| Actual debt | 2,877,147 | 3,364,904 | 3,206,494 |
| Debt servicing limit | 871,409 | 961,228 | 960,012 |
| Actual servicing | 323,446 | 646,584 | 297,158 |
| | | | |
| Education Taxes | 296,077 | 294,671 | 306,163 |

lberta Government

Property Tax Rates Profile

Created on 6/27/2025 12:53:43PM

Municipal Code:

Property Tax Rates (expressed in mills)

Assessment Profile

1berta

Government

Created on 6/27/2025 12:54:56PM

| Town of Mayerthorpe | | Ν | Municipal Code: 0215 |
|---|---------------------------|-----------------------------|----------------------|
| | <u>2024</u> | <u>2023</u> | <u>2022</u> |
| Equalized Assessment | | | |
| Residential | \$77,361,480 | \$75,333,243 | \$70,443,280 |
| Farmland | 0 | 0 | 0 |
| Non-residential | 24,755,303 | 22,535,014 | 21,687,148 |
| Non-residential linear | 2,477,230 | 2,378,410 | 2,323,270 |
| Non-residential railway | 0 | 0 | 0 |
| Non-res. co-generating M&E | 0 | 0 | 0 |
| Machinery and equipment | 115,840 | 110,050 | 151,480 |
| Total = | \$104,709,853 | \$100,356,717 | \$94,605,178 |
| Equalized municipal tax rates* | 0 | 0 | 0.0191 |
| * The formula is to divide prior year's Municipal | Property Taxes by current | year's Total Equalized Asso | essment |
| Assessment Statistics | | | |
| Total assessment services cost | \$0 | \$0 | \$0 |
| Number of Asst. Complaints Heard by Assessment Review Board | 0 | 0 | 0 |

| Gover | nment | | ation and History Pr ated on 6/27/2025 12:47:2 | | |
|---|---|--|--|---|--|
| Town o | f McLe | nnan | | | Municipal Code: 02 |
| Location D | escriptio | n <u>Viev</u> | v Location Map (url to the pd | f location map) | |
| Twp 77 | Rge 19 | Mer W5 | | Longitude 116°54' | Latitude 55°42' |
| ncorporat | ion Histo | ту Ту | ct of Smoky River No. 130 | | |
| Incorporat | ion Histo | y Document Se | et of Smoky River No. 130 arch (url to search results pa | | February 11, 1948 |
| Incorporat Municipal I <u>Status</u> : | ion Histo Boundary Tow | y Document Se | | ge of Annexation PDF's) <u>Effective Date</u> : <u>Authority Date</u> : | February 11, 1948 February 11, 1948 |
| Incorporat <u>Municipal</u> <u>Status</u> : <u>Authority</u> : | ion Histor Boundary Tow Prod | y Document Se | arch (url to search results pa er in Council 140/48 | Effective Date: | |
| Incorporat <u>Municipal</u> <u>Status</u> : <u>Authority</u> : <u>Gazette</u> : | ion Histor Boundary Tow Proc Feb | y Document Se n clamation Ord 28, 1948, p. 2 | arch (url to search results pa er in Council 140/48 | Effective Date: | |
| Incorporat | ion Histor Boundary Tow Proc Feb | y Document Se n clamation Ord 28, 1948, p. 2 ned as the To | arch (url to search results pa er in Council 140/48 229 | Effective Date: | February 11, 1948 February 01, 1944 |
| Incorporat Municipal Status: Authority: Gazette: Comment: Status: Authority: | ion Histor Boundary Tow Proo Feb <u>s</u> : Forr Villa Mini | y Document Se n clamation Ord 28, 1948, p. 2 ned as the Tor ge sterial Order | arch (url to search results pa er in Council 140/48 229 wn of McLennan. | <u>Effective Date</u> : <u>Authority Date</u> : | February 11, 1948 |
| Incorporat Municipal I Status: Authority: Gazette: Comment: Status: | ion Histor Boundary Tow Prod Feb <u>s</u> : Forr Villa Mini Jan | Ty Document Se n clamation Ord 28, 1948, p. 2 ned as the To ge sterial Order 31, 1944, p. 1 | arch (url to search results pa er in Council 140/48 229 wn of McLennan. | Effective Date: Authority Date: Effective Date: | February 11, 1948 February 01, 1944 |

The Municipal Profiles are a compilation of statistical, financial, and other information about municipalities in the Province of Alberta. The information is based on reports submitted and data made available to Alberta Municipal Affairs as of today. The Ministry is not responsible for the accuracy of the information. Users are encouraged to verify the accuracy of the information contained in the Municipal Profiles before relving on it



Contacts Profile

Created on 6/27/2025 12:49:22PM

Town of McLennan

Web Site: <u>www.mclennan.ca</u> Email: cao@mclennan.ca

Hours of Operation:

9:00am-4:30pm Mon-Fri

Mayor

Jason Doris Email: jdoris@mclennan.ca

Councillors

Maggie Gervais Sue L'abbe-Delaurier Margaret Jacob Darlene Payou Marie-Anne Jones Yvonne Sawchyn

Chief Administrative Officer

Lorraine Willier Email: cao@mclennan.ca

MLA & Constituency

Honourable Todd Loewen, Central Peace-Notley

The Municipal Profiles are a compilation of statistical, financial, and other information about municipalities in the Province of Alberta. The information is based on reports submitted and data made available to Alberta Municipal Affairs as of today. The Ministry is not responsible for the accuracy of the information. Users are encouraged to verify the accuracy of the information contained in the Municipal Profiles before relying on it

Municipal Code: 0216

PO Box 356 McLennan, AB T0H 2L0 Phone: 780-324-3065 Fax: 780-324-2288



Statistics Profile Created on 6/27/2025 12:50:58PM

Town of McLennan

Municipal Code:0216

Membership in regional services commissions

Smoky River Regional Waste Management Commission Smoky River Regional Water Management Commission

| | <u>2021</u> | <u>2020</u> | <u>2019</u> | <u>2018</u> | <u>2017</u> |
|--|-------------|-------------|-------------|-------------|-------------|
| Population | | | 791 | 791 | 791 |
| Total Full-Time Municipal Positions | 4 | 4 | 6 | 6 | 5 |
| Total Area of Municipality (Hectares) | 334.0 | 334.0 | 334.0 | 330.0 | 330.0 |
| Number of Hamlets (Specialized Municipalities & Municipal Districts Only) | | | | | |
| Length of all Open Roads Maintained (Kilometers) | 24.00 | 24.00 | 24.00 | 24.00 | 24.00 |
| Water Mains Length (Kilometers) | 9.00 | 9.00 | 9.00 | 9.00 | 9.00 |
| Wastewater Mains Length (Kilometers) | 11.00 | 11.00 | 11.00 | 11.00 | 11.00 |
| Storm Drainage Mains Length (Kilometers) | 1.00 | 1.00 | 1.00 | 1.00 | 1.00 |
| Number of Residences (Summer Villages Only) | | | | | |
| Number of Dwelling Units | 304 | 308 | 310 | 310 | 312 |



Created on 6/27/2025 12:52:50PM

Town of McLennan

| | <u>2021</u> | <u>2020</u> | <u>2019</u> |
|---|-------------|--------------|--------------|
| Assets | | | |
| Cash and Temporary Investments | \$1,850,573 | \$1,196,217 | \$954,836 |
| Taxes & Grants in Place of Taxes Receivable | | | |
| Current | 125,391 | 121,942 | 130,078 |
| Arrears | 695,763 | 692,171 | 761,131 |
| Allowance | (277,925) | (223,332) | (180,000) |
| Receivable From Other Governments | 0 | 0 | 73,833 |
| Loans Receivable | 0 | 0 | 0 |
| Trade and Other Receivables | 499,424 | 759,169 | 271,524 |
| Debt Charges Recoverable | 0 | 0 | 0 |
| Inventories Held for Resale | | | |
| Land | 44,694 | 44,694 | 44,694 |
| Other | 0 | 0 | 0 |
| Long Term Investments | 1,544 | 1,469 | 1,469 |
| Other Current Assets | 0 | 0 | 892 |
| Other Long Term Assets | 0 | 0 | 0 |
| Total Financial Assets — | \$2,939,464 | \$2,592,330 | \$2,058,457 |
| Temporary Loans Payable | \$0 | \$0 | \$0 |
| Payable to Other Governments | 8,573 | 13,731 | 32,416 |
| Accounts Payable & Accrued Liabilities | 64,123 | 76,816 | 65,966 |
| Deposit Liabilities | 25,234 | 25,834 | 24,749 |
| Deferred Revenue | 1,104,146 | 852,233 | 415,575 |
| Long Term Debt | 153,499 | | |
| Other Current Liabilities | 0 | 177,199 0 | 199,757 0 |
| | - | - | - |
| Other Long Term Liabilities | 0 | 0 | 0 |
| Total Liabilities | \$1,355,575 | \$1,145,813 | \$738,463 |
| Net Financial Assets (Net Debt) | \$1,583,889 | \$1,446,517 | \$1,319,994 |
| Non-Financial Assets | | | |
| Tangible Capital Assets | \$5,449,010 | \$5,677,858 | \$5,867,147 |
| Inventory for Consumption | 25,380 | 25,380 | 25,380 |
| Prepaid Expenses | 62,088 | 60,633 | 52,897 |
| Total Non-Financial Assets | \$5,536,478 | \$5,763,871 | \$5,945,424 |
| Accumulated Surplus | \$7,120,367 | \$7,210,388 | \$7,265,418 |

The Municipal Profiles are a compilation of statistical, financial, and other information about municipalities in the Province of Alberta. The information is based on reports submitted and data made available to Alberta Municipal Affairs as of today. The Ministry is not responsible for the accuracy of the information. Users are encouraged to verify the accuracy of the information contained in the Municipal Profiles before reliving on it

Municipal Code: 0216



Created on 6/27/2025 12:52:50PM

| Town of McLennan | | Mur | nicipal Code: 0216 |
|-----------------------------------|-------------|-------------|--------------------|
| | <u>2021</u> | <u>2020</u> | <u>2019</u> |
| Accumulated Surplus | | | |
| Unrestricted Surplus | 902,228 | 718,401 | 584,142 |
| Restricted Surplus | 769,129 | 814,129 | 814,129 |
| Equity in Tangible Capital Assets | 5,449,010 | 5,677,858 | 5,867,147 |

| | <u>2021</u> | <u>2020</u> | <u>2019</u> |
|------------------------|-------------|-------------|-------------|
| Debt Limit Information | | | |
| Debt limit | 2,789,760 | 2,977,154 | 2,907,885 |
| Actual debt | 153,499 | 177,199 | 199,757 |
| Debt servicing limit | 464,960 | 496,192 | 484,648 |
| Actual servicing | 32,268 | 32,267 | 32,267 |
| | | | |
| Education Taxes | 121,414 | 107,426 | 121,488 |

lberta Government

Property Tax Rates Profile

Created on 6/27/2025 12:53:43PM

Municipal Code:

Property Tax Rates (expressed in mills)

Assessment Profile

1berta

Government

Created on 6/27/2025 12:54:56PM

| Town of McLennan | | ٨ | Iunicipal Code: 0216 |
|--|-----------------------------|----------------------------|----------------------|
| | <u>2024</u> | <u>2023</u> | <u>2022</u> |
| Equalized Assessment | | | |
| Residential | \$31,007,396 | \$32,492,414 | \$33,314,275 |
| Farmland | 0 | 0 | 0 |
| Non-residential | 8,194,141 | 8,391,340 | 8,262,430 |
| Non-residential linear | 1,497,420 | 1,385,160 | 1,363,110 |
| Non-residential railway | 0 | 0 | 0 |
| Non-res. co-generating M&E | 0 | 0 | 0 |
| Machinery and equipment | 66,140 | 63,150 | 62,870 |
| Total | \$40,765,097 | \$42,332,064 | \$43,002,685 |
| Equalized municipal tax rates* | 0 | 0 | 0.0199 |
| * The formula is to divide prior year's Municipal I | Property Taxes by current y | ear's Total Equalized Asse | essment |
| Assessment Statistics | | | |
| Total assessment services cost | \$0 | \$0 | \$0 |
| Number of Asst. Complaints Heard by Assessment Review Board | 0 | 0 | 0 |

| Gover | rnment | | Created on 6/27/2025 12:47:2 | or IVI | |
|---|---|---|--|---|--|
| Town o | of Milk F | River | | | Municipal Code: 02 |
| Location I | Descriptio | n | View Location Map (url to the pd | f location map) | |
| Twp | Rge | Mer | | Longitude | Latitude |
| 2 | 16 | W4 | | 112°5' | 49°9' |
| Incorpora | tion Histor | ry | | ge of Appexation PDF's) | |
| Incorpora Municipal | tion Histor | r y Documer | nt Search (url to search results pa | - , | |
| Incorpora <u>Municipal</u> <u>Status</u> : | tion Histor Boundary Tow | r y Documer | nt <u>Search</u> (url to search results pa | Effective Date: | February 07, 1956 |
| Incorpora <u>Municipal</u> <u>Status</u> : <u>Authority</u> | tion Histor Boundary Tow : Orde | r y Documer n er in Cou | n <u>t Search</u> (url to search results pa ncil 139/56 | - , | February 07, 1956 February 07, 1956 |
| Incorpora <u>Municipal</u> <u>Status</u> : <u>Authority</u> <u>Gazette</u> : | tion Histor Boundary Tow : Ordo Mar | r y Documer n er in Cou 15, 1956 | n <u>t Search</u> (url to search results pa ncil 139/56 5, p. 405 | Effective Date: | • |
| Incorpora <u>Municipal</u> <u>Status</u> : <u>Authority</u> <u>Gazette</u> : | tion Histor Boundary Tow : Ordo Mar | r y Documer n er in Cou 15, 1956 | n <u>t Search</u> (url to search results pa ncil 139/56 | Effective Date: | • |
| Incorpora | tion Histor Boundary Tow : Ordo Mar | r y Documer n er in Cou 15, 1956 med as th | n <u>t Search</u> (url to search results pa ncil 139/56 5, p. 405 | Effective Date: | • |
| <u>Municipal</u> <u>Status</u> : <u>Authority</u> <u>Gazette</u> : <u>Comment</u> | tion Histor Boundary Tow : Ord Mar ts: Forr Villa | r y Documer n er in Cou 15, 1956 med as th | n <u>t Search</u> (url to search results pa ncil 139/56 6, p. 405 ne Town of Milk River. | <u>Effective Date</u> : <u>Authority Date</u> : | February 07, 1956 |
| Incorpora <u>Municipal</u> <u>Status</u> : <u>Authority</u> <u>Gazette</u> : <u>Comment</u> <u>Status</u> : | tion Histor Boundary Tow : Ord Mar <u>ts</u> : Forr t <u>s</u> : Forr Villa : Mini Jul 3 | ry Documer n er in Cou 15, 1956 med as th ge sterial Or 31, 1916, | n <u>t Search</u> <i>(url to search results pa</i> ncil 139/56 5, p. 405 ne Town of Milk River. | Effective Date: Authority Date: Effective Date: | February 07, 1956 July 11, 1916 |



Contacts Profile

Created on 6/27/2025 12:49:22PM

Town of Milk River

Web Site: www.milkriver.ca

Email: main@milkriver.ca

Hours of Operation:

8:30am-4:30pm Mon-Thurs, 8:30am-3:30pm Fri

Mayor

Larry Liebelt Email: liebelt@milkriver.ca

Councillors

David Degenstein Anne Michaelis Shayne S. Johnson

Peggy Losey

Chief Administrative Officer

Kelly Lloyd Email: cao@milkriver.ca

MLA & Constituency

Honourable Grant Hunter, Taber-Warner

The Municipal Profiles are a compilation of statistical, financial, and other information about municipalities in the Province of Alberta. The information is based on reports submitted and data made available to Alberta Municipal Affairs as of today. The Ministry is not responsible for the accuracy of the information. Users are encouraged to verify the accuracy of the information contained in the Municipal Profiles before relying on it

Municipal Code: 0218

PO Box 270 Milk River, AB T0K 1M0 **Phone:** 403-647-3773 **Fax:** 403-647-3772



Statistics Profile Created on 6/27/2025 12:50:59PM

Municipal Code:0218

Town of Milk River

Membership in regional services commissions

Chief Mountain Regional Solid Waste Services Commission

Oldman River Regional Services Commission

Ridge Regional Public Safety Services Commission

| | <u>2021</u> | <u>2020</u> | <u>2019</u> | <u>2018</u> | <u>2017</u> |
|--|-------------|-------------|-------------|-------------|-------------|
| Population | | | 827 | 827 | 827 |
| Total Full-Time Municipal Positions | 6 | 7 | 7 | 7 | 7 |
| Total Area of Municipality (Hectares) | 235.0 | 235.0 | 235.0 | 233.0 | 233.0 |
| Number of Hamlets (Specialized Municipalities & Municipal Districts Only) | | | | | |
| Length of all Open Roads Maintained (Kilometers) | 19.00 | 19.00 | 19.00 | 19.00 | 19.00 |
| Water Mains Length (Kilometers) | 14.00 | 14.00 | 14.00 | 14.00 | 14.00 |
| Wastewater Mains Length (Kilometers) | 15.00 | 15.00 | 15.00 | 15.00 | 15.00 |
| Storm Drainage Mains Length (Kilometers) | 1.00 | 1.00 | 1.00 | 1.00 | 1.00 |
| Number of Residences (Summer Villages Only) | | | | | |
| Number of Dwelling Units | 422 | 422 | 422 | 422 | 420 |

hosta

Created on 6/27/2025 12:52:51PM

Town of Milk River

2021 2020 <u>2019</u> Assets \$2,574,357 \$2,372,216 \$2,486,443 Cash and Temporary Investments Taxes & Grants in Place of Taxes Receivable Current 56.255 75,920 74,643 Arrears 29,061 32,957 12,263 (4, 296)0 0 Allowance 151,351 **Receivable From Other Governments** 0 247,112 0 0 Loans Receivable 0 Trade and Other Receivables 211,103 29,343 49,750 **Debt Charges Recoverable** 0 0 0 Inventories Held for Resale Land 287,538 137,968 77,422 Other 0 0 0 0 0 0 Long Term Investments 0 0 0 Other Current Assets 0 0 0 Other Long Term Assets **Total Financial Assets** \$3,035,547 \$2,951,877 \$2,913,982 Liabilities \$0 \$0 \$0 **Temporary Loans Payable** Payable to Other Governments 0 11.414 0 203,967 172,001 179,078 Accounts Payable & Accrued Liabilities **Deposit Liabilities** 0 0 0 **Deferred Revenue** 0 28,771 20,517 Long Term Debt 0 0 0 Other Current Liabilities 0 0 0 0 0 Other Long Term Liabilities 0 **Total Liabilities** \$203,967 \$199,595 \$212,186 \$2,747,910 \$2,701,796 \$2,835,952 Net Financial Assets (Net Debt) **Non-Financial Assets Tangible Capital Assets** \$11,897,759 \$11,971,262 \$11,499,712 Inventory for Consumption 40,268 40,268 55,325 Prepaid Expenses 1,192 0 4,485 **Total Non-Financial Assets** \$11,939,219 \$12,011,530 \$11,559,522 Accumulated Surplus \$14,687,129 \$14,713,326 \$14,395,474

The Municipal Profiles are a compilation of statistical, financial, and other information about municipalities in the Province of Alberta. The information is based on reports submitted and data made available to Alberta Municipal Affairs as of today. The Ministry is not responsible for the accuracy of the information. Users are encouraged to verify the accuracy of the information contained in the Municipal Profiles before relving on it

Municipal Code: 0218



Created on 6/27/2025 12:52:51PM

| Town of Milk River | | Μι | inicipal Code: 0218 |
|-----------------------------------|-------------|-------------|---------------------|
| Accumulated Surplus | <u>2021</u> | <u>2020</u> | <u>2019</u> |
| Unrestricted Surplus | 1,599,837 | 1,604,334 | 1,758,032 |
| Restricted Surplus | 1,189,533 | 1,137,730 | 1,137,730 |
| Equity in Tangible Capital Assets | 11,897,759 | 11,971,262 | 11,499,712 |

| | <u>2021</u> | <u>2020</u> | <u>2019</u> |
|------------------------|-------------|-------------|-------------|
| Debt Limit Information | | | |
| Debt limit | 2,800,857 | 2,751,354 | 2,823,683 |
| Actual debt | 0 | 0 | 0 |
| Debt servicing limit | 466,810 | 458,559 | 470,614 |
| Actual servicing | 0 | 0 | 0 |
| | | | |
| Education Taxes | 183,981 | 189,334 | 189,052 |

lberta Government

Property Tax Rates Profile

Created on 6/27/2025 12:53:43PM

Municipal Code:

Property Tax Rates (expressed in mills)

1berta Government

Assessment Profile

Created on 6/27/2025 12:54:56PM

| Town of Milk River | | Ν | Iunicipal Code: 0218 |
|---|-----------------------------|----------------------------|----------------------|
| | <u>2024</u> | <u>2023</u> | <u>2022</u> |
| Equalized Assessment | | | |
| Residential | \$63,884,480 | \$59,898,141 | \$56,337,785 |
| Farmland | 27,280 | 27,280 | 27,280 |
| Non-residential | 9,736,326 | 9,473,199 | 10,149,393 |
| Non-residential linear | 1,489,560 | 1,445,420 | 1,439,060 |
| Non-residential railway | 0 | 0 | 0 |
| Non-res. co-generating M&E | 0 | 0 | 0 |
| Machinery and equipment | 0 | 0 | 0 |
| Total = | \$75,137,646 | \$70,844,040 | \$67,953,518 |
| Equalized municipal tax rates* | 0 | 0 | 0.0117 |
| * The formula is to divide prior year's Municipal I | Property Taxes by current y | ear's Total Equalized Asse | essment |
| Assessment Statistics | | | |
| Total assessment services cost | \$0 | \$0 | \$0 |
| Number of Asst. Complaints Heard by Assessment Review Board | 0 | 0 | 0 |

| Gove | rnment | | Location and History Profile Created on 6/27/2025 12:47:28PM | |
|--|--|---|---|---|
| Town o | of Millet | | | Municipal Code: 02 |
| Location | Descriptio | n | View Location Map (url to the pdf location map) | |
| Twp | Rge | Mer | Longitude | Latitude |
| 47 | 24 | W4 | 113°28' | 53°6' |
| ncorpora | ation Histor | у У | Wetaskiwin No. 10 | |
| Incorpora | ation Histor | 'y Docume | nt <u>Search</u> (url to search results page of Annexation PDF's) | |
| Incorpora <u>Municipal</u> <u>Status</u> : | ation Histor Boundary Tow | y Docume | ent Search (url to search results page of Annexation PDF's) | |
| Incorpora <u>Municipal</u> <u>Status</u> : <u>Authority</u> | ation Histor Boundary Tow <u>r</u> : Ord | y Docume n er in Cou | ant Search (url to search results page of Annexation PDF's) Effective Date: uncil 748/83 <u>Authority Date</u> : | |
| Incorpora <u>Municipal</u> <u>Status</u> : <u>Authority</u> <u>Gazette</u> : | ation Histor Boundary Tow <u>(</u> : Ord Sep | y Docume n er in Cou 30, 198 | ant Search (url to search results page of Annexation PDF's) Effective Date: Authority Date: 3, p. 2777 | |
| Incorpora Municipal Status: Authority Gazette: | ation Histor Boundary Tow <u>(</u> : Ord Sep | y Docume n er in Cou 30, 198 | ant Search (url to search results page of Annexation PDF's) Effective Date: uncil 748/83 <u>Authority Date</u> : | • |
| Incorpora <u>Municipal</u> <u>Status</u> : <u>Authority</u> <u>Gazette</u> : <u>Commen</u> | ation Histor Boundary Tow <u>(</u> : Ord Sep | y Docume n er in Cou 30, 198 ned as t | ant Search (url to search results page of Annexation PDF's) Effective Date: Authority Date: 3, p. 2777 | August 31, 1983 |
| Incorpora <u>Municipal</u> <u>Status</u> : <u>Authority</u> <u>Gazette</u> : <u>Commen</u> <u>Status</u> : | ation Histor Boundary Tow <u>(</u> : Ord Sep <u>ts</u> : Forr Villa | y Docume n er in Cou 30, 198 ned as t | ant Search (url to search results page of Annexation PDF's) Effective Date: uncil 748/83 3, p. 2777 he Town of Millet. | September 01, 1983 August 31, 1983 June 17, 1903 June 17, 1903 |
| Incorpora | tion Histor Boundary Tow <u>c</u> : Ord Sep <u>ts</u> : Forr Villa <u>c</u> : Ord | y Docume n er in Cou 30, 198 ned as t | ant Search (url to search results page of Annexation PDF's) uncil 748/83 Effective Date: 3, p. 2777 Authority Date: he Town of Millet. Effective Date: uncil 228/03 Authority Date: | August 31, 1983 June 17, 1903 |

The Municipal Profiles are a compilation of statistical, financial, and other information about municipalities in the Province of Alberta. The information is based on reports submitted and data made available to Alberta Municipal Affairs as of today. The Ministry is not responsible for the accuracy of the information. Users are encouraged to verify the accuracy of the information contained in the Municipal Profiles before relving on it



Contacts Profile

Created on 6/27/2025 12:49:22PM

Town of Millet

Web Site: <u>www.millet.ca</u>

Email: millet@millet.ca

Hours of Operation: 8:30am-4:00pm Mon-Fri

Mayor

Doug Peel Email: millet@millet.ca

Councillors

Michael Bennett Susie Petrisor Rebecca Frost Mathew Starky Gerdie Hogstead Vacant

Chief Administrative Officer

Lisa Schoening Email: millet@millet.ca

MLA & Constituency

Honourable Rick Wilson, Maskwacis-Wetaskiwin

The Municipal Profiles are a compilation of statistical, financial, and other information about municipalities in the Province of Alberta. The information is based on reports submitted and data made available to Alberta Municipal Affairs as of today. The Ministry is not responsible for the accuracy of the information. Users are encouraged to verify the accuracy of the information contained in the Municipal Profiles before relying on it

Municipal Code: 0219

PO Box 270 Millet, AB TOC 1Z0 Phone: 780-387-4554 Fax: 780-387-4459



Statistics Profile Created on 6/27/2025 12:50:59PM

Town of Millet

Municipal Code:0219

Membership in regional services commissions

Capital Region Assessment Services Commission

Capital Region Southwest Water Services Commission

| | <u>2021</u> | <u>2020</u> | <u>2019</u> | <u>2018</u> | <u>2017</u> |
|--|-------------|-------------|-------------|-------------|-------------|
| Population | | | 1,945 | 1,945 | 1,945 |
| Total Full-Time Municipal Positions | 13 | 12 | 14 | 14 | 14 |
| Total Area of Municipality (Hectares) | 667.0 | 667.0 | 667.0 | 643.4 | 357.0 |
| Number of Hamlets (Specialized Municipalities & Municipal Districts Only) | | | | | |
| Length of all Open Roads Maintained (Kilometers) | 36.00 | 36.00 | 36.00 | 36.00 | 28.00 |
| Water Mains Length (Kilometers) | 13.50 | 13.50 | 13.50 | 13.50 | 13.50 |
| Wastewater Mains Length (Kilometers) | 14.50 | 14.50 | 14.50 | 14.50 | 14.50 |
| Storm Drainage Mains Length (Kilometers) | 3.00 | 3.00 | 3.00 | 3.00 | 3.00 |
| Number of Residences (Summer Villages Only) | | | | | |
| Number of Dwelling Units | 894 | 894 | 894 | 894 | 894 |

berta Government

Municipal Code: 0219

Created on 6/27/2025 12:52:51PM

Town of Millet

| A | <u>2021</u> | <u>2020</u> | <u>2019</u> |
|---|------------------------|----------------|--------------|
| Assets | ¢0.050.400 | ¢2.256.249 | |
| Cash and Temporary Investments | \$2,259,439 | \$3,356,318 | \$3,704,558 |
| Taxes & Grants in Place of Taxes Receivable | 110 000 | 200 507 | 407 644 |
| Current | 113,623 | 206,597 | 187,611 |
| Arrears | 99,082 | 189,740 | 131,563 |
| Allowance Receivable From Other Governments | (26,185) | 0 | 0 |
| | 566,639 0 | 1,482,090 | 895,480 |
| Loans Receivable | 592,103 | 0 365,041 | 0 324,191 |
| Trade and Other Receivables | 0 0 | 0 | 324,191 0 |
| Debt Charges Recoverable Inventories Held for Resale | 0 | 0 | 0 |
| Land | 0 | 0 | 0 |
| Other | 0 | 0 | 0 |
| Long Term Investments | 0 | 0 | 0 |
| Other Current Assets | 0 | 0 | 0 |
| Other Long Term Assets | 0 | 0 | 0 |
| - Total Financial Assets | | \$5,599,786 | \$5,243,403 |
| Liabilities – | ψ 0,004,701 | φ3,333,700 | ¥3,243,403 |
| Temporary Loans Payable | \$0 | \$0 | \$0 |
| Payable to Other Governments | 0 | 0 | 0 |
| Accounts Payable & Accrued Liabilities | 953,453 | 548,071 | 269,687 |
| Deposit Liabilities | 11,164 | 17,231 | 230,802 |
| Deferred Revenue | 348,690 | 1,518,483 | 1,766,200 |
| Long Term Debt | 1,642,241 | 401,986 | 441,384 |
| Other Current Liabilities | 0 | 0 | 0 |
| Other Long Term Liabilities | 0 | 0 | 0 |
| Total Liabilities | \$2,955,548 | \$2,485,771 | \$2,708,073 |
| Net Financial Assets (Net Debt) | \$649,153 | \$3,114,015 | \$2,535,330 |
| Non-Financial Assets | | | |
| Tangible Capital Assets | \$19,628,418 | \$15,521,062 | \$15,028,637 |
| Inventory for Consumption | 1,007 | 1,310 | 2,016 |
| Prepaid Expenses _ | 146,149 | 84,831 | 72,575 |
| Total Non-Financial Assets | \$19,777,948 | \$15,636,496 | \$15,110,320 |
| Accumulated Surplus | \$20,427,101 | \$18,750,511 | \$17,645,650 |



Created on 6/27/2025 12:52:51PM

| Town of Millet | | Μι | inicipal Code: 0219 |
|-----------------------------------|-------------|-------------|---------------------|
| | <u>2021</u> | <u>2020</u> | <u>2019</u> |
| Accumulated Surplus | | | |
| Unrestricted Surplus | 129,574 | 316,411 | 0 |
| Restricted Surplus | 2,311,350 | 3,315,024 | 3,058,397 |
| Equity in Tangible Capital Assets | 17,986,177 | 15,119,076 | 14,587,253 |

| | <u>2021</u> | <u>2020</u> | <u>2019</u> |
|------------------------|-------------|-------------|-------------|
| Debt Limit Information | | | |
| Debt limit | 6,283,116 | 5,985,863 | 5,823,728 |
| Actual debt | 1,642,241 | 401,986 | 441,384 |
| Debt servicing limit | 1,047,186 | 997,644 | 970,621 |
| Actual servicing | 141,165 | 37,958 | 56,057 |
| | | | |
| Education Taxes | 592,580 | 602,596 | 604,163 |

lberta Government

Property Tax Rates Profile

Created on 6/27/2025 12:53:43PM

Municipal Code:

Property Tax Rates (expressed in mills)

1berta Government

Assessment Profile

Created on 6/27/2025 12:54:56PM

| Town of Millet | | | Municipal Code: 0219 |
|---|-----------------------------|----------------------------|----------------------|
| | <u>2024</u> | <u>2023</u> | <u>2022</u> |
| Equalized Assessment | | | |
| Residential | \$201,115,581 | \$185,766,650 | \$181,940,755 |
| Farmland | 70,300 | 68,600 | 68,600 |
| Non-residential | 30,720,767 | 22,169,225 | 21,550,759 |
| Non-residential linear | 3,682,390 | 3,467,550 | 3,396,760 |
| Non-residential railway | 0 | 0 | 0 |
| Non-res. co-generating M&E | 0 | 0 | 0 |
| Machinery and equipment | 128,400 | 124,600 | 126,020 |
| Total = | \$235,717,438 | \$211,596,625 | \$207,082,894 |
| Equalized municipal tax rates* | 0 | 0 | 0.0090 |
| * The formula is to divide prior year's Municipal | Property Taxes by current y | year's Total Equalized Ass | sessment |
| Assessment Statistics | | | |
| Total assessment services cost | \$0 | \$0 | \$0 |
| Number of Asst. Complaints Heard by Assessment Review Board | 0 | 0 | 0 |

| Govern | ment | | Created on 6/27/2025 12:47:29PM | |
|---|--|---|--|---|
| Town of | Morin | ville | | Municipal Code: 02 |
| Location De | escriptior | ı | View Location Map (url to the pdf location map) | |
| Twp | Rge | Mer | Longitude | Latitude |
| 55 | 25 | W4 | 113°39' | 53°48' |
| Incorporatio | on Histor | y | | |
| Incorporation | on Histor oundary I | y Docume | nt Search (url to search results page of Annexation PDF's) | April 18, 1911 |
| <u>Status</u> : | on Histor oundary I Towr | y Docume | nt Search (url to search results page of Annexation PDF's) <u>Effective Date</u> : | April 18, 1911 April 21, 1911 |
| Incorporation | on Histor oundary I Towi Proc | y Docume n | nt Search (url to search results page of Annexation PDF's) <u>Effective Date</u> : | • |
| Incorporation Municipal B Status: Authority: Gazette: | on Histor oundary I Town Proc Apr | y Docume n clamatior 29, 1911 | nt Search (url to search results page of Annexation PDF's) <u>Effective Date</u> : n Order in Council <u>Authority Date</u> : | • |
| Incorporation Municipal B <u>Status</u> : Authority: | on Histor oundary I Town Proc Apr | y Docume n clamatior 29, 1911 blished t | nt Search (url to search results page of Annexation PDF's) <u>Effective Date</u> : n Order in Council p. 201 and (Corrected Notice) May 15, 1911 | April 18, 1911 April 21, 1911 August 24, 1901 |
| Incorporation Municipal B Status: Authority: Gazette: Comments | on Histor oundary I Town Proc Apr : Esta Villa | y Docume clamatior 29, 1911 blished t | nt Search (url to search results page of Annexation PDF's) Effective Date: n Order in Council D. 201 and (Corrected Notice) May 15, 1911 the Town of Morinville. | April 21, 1911 |

The Municipal Profiles are a compilation of statistical, financial, and other information about municipalities in the Province of Alberta. The information is based on reports submitted and data made available to Alberta Municipal Affairs as of today. The Ministry is not responsible for the accuracy of the information. Users are encouraged to verify the accuracy of the information contained in the Municipal Profiles before relving on it



Contacts Profile

Created on 6/27/2025 12:49:23PM

Town of Morinville

Web Site: www.morinville.ca

Email: info@morinville.ca

Hours of Operation:

8:00am-12:30pm, 1:00pm-4:30pm Mon-Fri

Mayor

Simon Boersma Email: simon.boersma@morinville.ca

Councillors

Jenn Anheliger Scott Richardson Rebecca E.M. Balanko Maurice St. Denis Stephen Dafoe Ray White

Interim Chief Administrative Officer

Michelle Hay Email: michelle.hay@morinville.ca

MLA & Constituency

Honourable Dale Nally, Morinville-St. Albert

The Municipal Profiles are a compilation of statistical, financial, and other information about municipalities in the Province of Alberta. The information is based on reports submitted and data made available to Alberta Municipal Affairs as of today. The Ministry is not responsible for the accuracy of the information. Users are encouraged to verify the accuracy of the information contained in the Municipal Profiles before relying on it

Municipal Code: 0224

10125 - 100 Avenue Morinville, AB T8R 1L6 Phone: 780-939-4361 Fax: 780-939-5633



Statistics Profile Created on 6/27/2025 12:50:59PM

Town of Morinville

Municipal Code:0224

Membership in regional services commissions

ARROW Utilities operating as ARROW Utilities

Roseridge Waste Management Services Commission

| | <u>2021</u> | <u>2020</u> | <u>2019</u> | <u>2018</u> | <u>2017</u> |
|--|-------------|-------------|-------------|-------------|-------------|
| Population | | | 9,893 | 9,893 | 9,893 |
| Total Full-Time Municipal Positions | 84 | 84 | 89 | 77 | 74 |
| Total Area of Municipality (Hectares) | 1,132.0 | 1,132.0 | 1,132.0 | 1,134.0 | 1,134.0 |
| Number of Hamlets (Specialized Municipalities & Municipal Districts Only) | | | | | |
| Length of all Open Roads Maintained (Kilometers) | 65.87 | 65.87 | 65.87 | 65.87 | 65.87 |
| Water Mains Length (Kilometers) | 58.20 | 58.20 | 58.20 | 58.20 | 58.20 |
| Wastewater Mains Length (Kilometers) | 43.20 | 43.20 | 43.20 | 43.20 | 43.20 |
| Storm Drainage Mains Length (Kilometers) | 18.20 | 18.20 | 18.20 | 18.20 | 18.20 |
| Number of Residences (Summer Villages Only) | | | | | |
| Number of Dwelling Units | 3,954 | 3,954 | 3,954 | 3,880 | 3,801 |

lberta Government

Municipal Code: 0224

Created on 6/27/2025 12:52:51PM

Town of Morinville

| Assets | <u>2021</u> | <u>2020</u> | <u>2019</u> |
|---|----------------|----------------|---------------------------------|
| | \$7,374,239 | \$5,235,597 | \$5,501,643 |
| Cash and Temporary Investments Taxes & Grants in Place of Taxes Receivable | Ψ7,074,209 | ψ0,200,007 | φ 0,001,0 1 0 |
| Current | 430,724 | 377,633 | 368,616 |
| Arrears | 182,305 | 181,197 | 334,012 |
| Allowance | (116,210) | (116,210) | (234,058) |
| Receivable From Other Governments | 1,441,285 | 3,306,247 | 4,173,360 |
| Loans Receivable | 972,185 | 0,000,211 | 0 |
| Trade and Other Receivables | 960,003 | 1,436,556 | 1,088,717 |
| Debt Charges Recoverable | 0 | 0 | 0 |
| Inventories Held for Resale | - | - | - |
| Land | 0 | 0 | 0 |
| Other | 0 | 0 | 0 |
| Long Term Investments | 0 | 0 | 0 |
| Other Current Assets | 0 | 0 | 0 |
| Other Long Term Assets | 0 | 0 | 0 |
| Total Financial Assets | \$11,244,531 | \$10,421,020 | \$11,232,290 |
| Liabilities – | | | |
| Temporary Loans Payable | \$0 | \$0 | \$2,425,476 |
| Payable to Other Governments | 0 | 0 | 0 |
| Accounts Payable & Accrued Liabilities | 2,550,656 | 3,565,603 | 2,984,532 |
| Deposit Liabilities | 249,365 | 279,622 | 215,158 |
| Deferred Revenue | 1,819,295 | 360,409 | 271,640 |
| Long Term Debt | 19,314,869 | 20,354,442 | 18,224,397 |
| Other Current Liabilities | 0 | 0 | 0 |
| Other Long Term Liabilities | 0 | 0 | 0 |
| Total Liabilities | \$23,934,185 | \$24,560,076 | \$24,121,203 |
| Net Financial Assets (Net Debt) | \$(12,689,654) | \$(14,139,056) | \$(12,888,913) |
| Non-Financial Assets | | | |
| Tangible Capital Assets | \$145,830,608 | \$148,655,442 | \$149,640,009 |
| Inventory for Consumption | 0 | 0 | 0 |
| Prepaid Expenses | 76,653 | 49,366 | 66,805 |
| Total Non-Financial Assets | \$145,907,261 | \$148,704,808 | \$149,706,814 |
| Accumulated Surplus | \$133,217,607 | \$134,565,752 | \$136,817,901 |



Created on 6/27/2025 12:52:51PM

| Town of Morinville | | N | lunicipal Code: 0224 |
|-----------------------------------|-------------|-------------|----------------------|
| | <u>2021</u> | <u>2020</u> | <u>2019</u> |
| Accumulated Surplus | | | |
| Unrestricted Surplus | 0 | 0 | 0 |
| Restricted Surplus | 6,701,868 | 6,264,752 | 5,138,382 |
| Equity in Tangible Capital Assets | 126,515,739 | 128,301,000 | 131,679,519 |

| | <u>2021</u> | <u>2020</u> | <u>2019</u> |
|------------------------|-------------|-------------|-------------|
| Debt Limit Information | | | |
| Debt limit | 33,824,420 | 34,650,162 | 33,326,901 |
| Actual debt | 19,314,869 | 20,354,442 | 18,224,397 |
| Debt servicing limit | 5,637,403 | 5,775,027 | 5,554,484 |
| Actual servicing | 1,631,707 | 1,631,708 | 1,446,408 |
| | | | |
| Education Taxes | 3,624,447 | 3,624,447 | 3,599,882 |

lberta Government

Property Tax Rates Profile

Created on 6/27/2025 12:53:43PM

Municipal Code:

Property Tax Rates (expressed in mills)

1berta Government

Assessment Profile

Created on 6/27/2025 12:54:57PM

| Town of Morinville | | | Municipal Code: 0224 |
|---|------------------------------|---------------------------|----------------------|
| | <u>2024</u> | <u>2023</u> | <u>2022</u> |
| Equalized Assessment | | | |
| Residential | \$1,209,554,530 | \$1,169,242,146 | \$1,138,519,879 |
| Farmland | 271,500 | 271,270 | 271,270 |
| Non-residential | 172,054,302 | 165,620,901 | 173,357,120 |
| Non-residential linear | 12,607,830 | 11,723,440 | 11,982,720 |
| Non-residential railway | 0 | 0 | 0 |
| Non-res. co-generating M&E | 0 | 0 | 0 |
| Machinery and equipment | 2,445,640 | 2,030,810 | 2,083,010 |
| Total | \$1,396,933,802 | \$1,348,888,567 | \$1,326,213,999 |
| Equalized municipal tax rates* | 0 | 0 | 0.0078 |
| * The formula is to divide prior year's Municipa | al Property Taxes by current | year's Total Equalized As | ssessment |
| Assessment Statistics | | | |
| Total assessment services cost | \$0 | \$0 | \$0 |
| Number of Asst. Complaints Heard by Assessment Review Board | 0 | 0 | 0 |

| Gover | rnment | Location and H Created on 6/27/202 | • | |
|--|--|---|--|--------------------------------------|
| Town c | of Mund | are | | Municipal Code: 02 |
| Location [| Descriptio | n <u>View Location Map</u> (L | ırl to the pdf location map) | |
| Twp | Rge | Mer | Longitude | Latitude |
| 53 | 16 | W4 | 112°20' | 53°36' |
| ncorpora | tion Histo | - | h results page of Appendion PDF's) | |
| Incorpora Municipal | tion Histo Boundary | Ty Document Search (url to searc | h results page of Annexation PDF's) | |
| Incorpora Municipal <u>Status</u> : | tion Histor Boundary Tow | r y <u>Document Search</u> (url to searc | Effective Date: | January 04, 1951 |
| Incorpora <u>Municipal</u> <u>Status</u> : <u>Authority</u> | tion Histor Boundary Tow : Prod | r y <u>Document Search</u> (url to searc n clamation Order in Council 9/51 | Effective Date: | January 04, 1951 January 04, 1951 |
| Incorpora Municipal Status: Authority Gazette: | tion Histo Boundary Tow : Prod Jan | ry <u>Document Search</u> (url to searc n clamation Order in Council 9/51 15, 1951, p. 1 | Effective Date: | • |
| Incorpora <u>Municipal</u> <u>Status</u> : <u>Authority</u> <u>Gazette</u> : | tion Histo Boundary Tow : Prod Jan | r y <u>Document Search</u> (url to searc n clamation Order in Council 9/51 | Effective Date: | • |
| Incorpora <u>Municipal</u> <u>Status</u> : <u>Authority</u> | tion Histo Boundary Tow : Prod Jan | Ty <u>Document Search</u> (url to search n clamation Order in Council 9/51 15, 1951, p. 1 ned as the Town of Mundare. | Effective Date: | • |
| Incorpora <u>Municipal</u> <u>Status</u> : <u>Authority</u> <u>Gazette</u> : <u>Comment</u> | tion Histor Boundary Tow : Prod Jan <u>:s</u> : Forn Villa | Ty <u>Document Search</u> (url to search n clamation Order in Council 9/51 15, 1951, p. 1 ned as the Town of Mundare. | <u>Effective Date</u> : <u>Authority Date</u> : | January 04, 1951 |
| Incorpora Municipal Status: Authority Gazette: Comment Status: | tion Histor Boundary Tow : Prov Jan ts: Forn ts: Forn Villa : Ord Mar | ry <u>Document Search</u> (url to searc n clamation Order in Council 9/51 15, 1951, p. 1 ned as the Town of Mundare. | Effective Date: Authority Date: Effective Date: Authority Date: | January 04, 1951 March 06, 1907 |

The Municipal Profiles are a compilation of statistical, financial, and other information about municipalities in the Province of Alberta. The information is based on reports submitted and data made available to Alberta Municipal Affairs as of today. The Ministry is not responsible for the accuracy of the information. Users are encouraged to verify the accuracy of the information contained in the Municipal Profiles before relving on it



Contacts Profile

Created on 6/27/2025 12:49:23PM

Town of Mundare

Web Site: <u>www.mundare.ca</u> Email: info@mundare.ca

Hours of Operation:

8:30am-4:30pm Mon-Fri

Mayor

Cheryl Calinoiu Email: ccalinoiu@mundare.ca

Councillors

Danika Brison Irene Talaga **Rick Patrie**

Glen Rozumniak

Chief Administrative Officer

Colin Zyla Email: cao@mundare.ca

MLA & Constituency

Honourable Jackie Armstrong-Homeniuk, Fort Saskatchewan-Vegreville

The Municipal Profiles are a compilation of statistical, financial, and other information about municipalities in the Province of Alberta. The information is based on reports submitted and data made available to Alberta Municipal Affairs as of today. The Ministry is not responsible for the accuracy of the information. Users are encouraged to verify the accuracy of the information contained in the Municipal Profiles before relying on it

Municipal Code: 0227

PO Box 348 Mundare, AB T0B 3H0 Phone: 780-764-3929 Fax: 780-764-2003



Statistics Profile Created on 6/27/2025 12:50:59PM

Town of Mundare

Municipal Code:0227

Membership in regional services commissions

John S.Batiuk Regional Water Commission

St. Michael Regional Solid Waste Commission

| | <u>2021</u> | <u>2020</u> | <u>2019</u> | <u>2018</u> | <u>2017</u> |
|--|-------------|-------------|-------------|-------------|-------------|
| Population | | | 852 | 852 | 852 |
| Total Full-Time Municipal Positions | 6 | 6 | 6 | 6 | 6 |
| Total Area of Municipality (Hectares) | 424.0 | 424.0 | 424.0 | 427.0 | 427.0 |
| Number of Hamlets (Specialized Municipalities & Municipal Districts Only) | | | | | |
| Length of all Open Roads Maintained (Kilometers) | 18.00 | 18.00 | 18.00 | 18.00 | 18.00 |
| Water Mains Length (Kilometers) | 11.03 | 11.03 | 11.00 | 11.00 | 11.00 |
| Wastewater Mains Length (Kilometers) | 10.03 | 10.03 | 10.00 | 10.00 | 10.00 |
| Storm Drainage Mains Length (Kilometers) | 0.60 | 0.60 | 0.60 | 0.60 | 0.60 |
| Number of Residences (Summer Villages Only) | | | | | |
| Number of Dwelling Units | 453 | 449 | 449 | 449 | 449 |

berta Government

Municipal Code: 0227

Created on 6/27/2025 12:52:51PM

Town of Mundare

| Assets | <u>2021</u> | <u>2020</u> | <u>2019</u> |
|---|---------------|-------------------|--------------|
| Cash and Temporary Investments | \$1,106,284 | \$967,504 | \$677,847 |
| Taxes & Grants in Place of Taxes Receivable | ψ1,100,204 | φ 307,30 4 | φ077,047 |
| Current | 92,274 | 137,510 | 142,380 |
| Arrears | 245,060 | 290,006 | 234,000 |
| Allowance | (139,935) | (134,435) | (134,435) |
| Receivable From Other Governments | 372,055 | 101,919 | 321,869 |
| Loans Receivable | 0 | 0 | 0 |
| Trade and Other Receivables | 57,650 | 74,521 | 65,145 |
| Debt Charges Recoverable | 0 | 0 | 0 |
| Inventories Held for Resale | - | - | - |
| Land | 9,164 | 9,164 | 9,164 |
| Other | 0 | 0 | 0 |
| Long Term Investments | 0 | 0 | 0 |
| Other Current Assets | 188 | 1,424 | 0 |
| Other Long Term Assets | 0 | 0 | 0 |
| Total Financial Assets | \$1,742,740 | \$1,447,613 | \$1,315,970 |
| Liabilities – | | | |
| Temporary Loans Payable | \$0 | \$0 | \$0 |
| Payable to Other Governments | 0 | 0 | 0 |
| Accounts Payable & Accrued Liabilities | 104,298 | 323,197 | 162,066 |
| Deposit Liabilities | 7,627 | 5,627 | 6,427 |
| Deferred Revenue | 852,396 | 727,839 | 818,021 |
| Long Term Debt | 1,599,165 | 1,443,392 | 1,265,885 |
| Other Current Liabilities | 0 | 0 | 5,265 |
| Other Long Term Liabilities | 266,000 | 0 | 0 |
| Total Liabilities | \$2,829,486 | \$2,500,055 | \$2,257,664 |
| Net Financial Assets (Net Debt) | \$(1,086,746) | \$(1,052,442) | \$(941,694) |
| Non-Financial Assets | | | |
| Tangible Capital Assets | \$11,615,246 | \$11,759,249 | \$10,970,492 |
| Inventory for Consumption | 0 | 0 | 0 |
| Prepaid Expenses | 17,371 | 16,176 | 11,514 |
| Total Non-Financial Assets | \$11,632,617 | \$11,775,425 | \$10,982,006 |
| Accumulated Surplus | \$10,545,871 | \$10,722,983 | \$10,040,312 |



Created on 6/27/2025 12:52:51PM

| Town of Mundare | | Mu | nicipal Code: 0227 |
|-----------------------------------|-------------|-------------|--------------------|
| | <u>2021</u> | <u>2020</u> | <u>2019</u> |
| Accumulated Surplus | | | |
| Unrestricted Surplus | 180,369 | 100,853 | 101,648 |
| Restricted Surplus | 349,421 | 306,273 | 234,057 |
| Equity in Tangible Capital Assets | 10,016,081 | 10,315,857 | 9,704,607 |

| | <u>2021</u> | <u>2020</u> | <u>2019</u> |
|------------------------|-------------|-------------|-------------|
| Debt Limit Information | | | |
| Debt limit | 2,939,838 | 2,815,782 | 2,722,371 |
| Actual debt | 1,599,165 | 1,443,392 | 1,265,885 |
| Debt servicing limit | 489,973 | 469,297 | 453,729 |
| Actual servicing | 170,751 | 153,742 | 138,248 |
| | | | |
| Education Taxes | 258,149 | 266,168 | 260,929 |

lberta Government

Property Tax Rates Profile

Created on 6/27/2025 12:53:43PM

Municipal Code:

Property Tax Rates (expressed in mills)

1berta Government

Assessment Profile

Created on 6/27/2025 12:54:57PM

| Town of Mundare | | | Municipal Code: 0227 |
|---|-------------------------------|--------------------------|----------------------|
| | <u>2024</u> | <u>2023</u> | <u>2022</u> |
| Equalized Assessment | | | |
| Residential | \$84,999,663 | \$84,729,716 | \$83,371,109 |
| Farmland | 85,740 | 85,740 | 85,740 |
| Non-residential | 12,179,098 | 10,793,627 | 10,150,310 |
| Non-residential linear | 1,907,450 | 1,779,930 | 1,867,410 |
| Non-residential railway | 0 | 0 | 0 |
| Non-res. co-generating M&E | 0 | 0 | 0 |
| Machinery and equipment | 1,438,580 | 1,361,640 | 1,329,650 |
| Total = | \$100,610,531 | \$98,750,653 | \$96,804,219 |
| Equalized municipal tax rates* | 0 | 0 | 0.0101 |
| * The formula is to divide prior year's Municipal | l Property Taxes by current y | ear's Total Equalized As | sessment |
| Assessment Statistics | | | |
| Total assessment services cost | \$0 | \$0 | \$0 |
| Number of Asst. Complaints Heard by Assessment Review Board | 0 | 0 | 0 |

| Gove | rnment | Location and H Created on 6/27/20 | 5 | |
|---|---|---|--|--------------------|
| Town o | of Nanto | n | | Municipal Code: 02 |
| Location I | Descriptio | N View Location Map | (url to the pdf location map) | |
| Twp | Rge | Mer | Longitude | e Latitude |
| 16 | 28 | W4 | 113°46 | 6' 50°21' |
| ncorpora | tion Histor | - | | |
| Incorpora | tion Histor | y | k No. 26 ch results page of Annexation PDF's) | |
| Incorpora Municipal | tion Histor | y Document Search (url to sear | | : August 09, 1907 |
| Incorpora <u>Municipal</u> <u>Status</u> : | ation Histor Boundary Tow | y Document Search (url to sear | ch results page of Annexation PDF's) <u>Effective Date</u> | • |
| Incorpora <u>Municipal</u> <u>Status</u> : <u>Authority</u> | tion Histor Boundary Tow : Proc | y <u>Document Search</u> (url to sear n clamation Order in Council 466 15, 1907, p. 5 | ch results page of Annexation PDF's) <u>Effective Date</u> | • |
| Incorpora <u>Municipal</u> <u>Status</u> : <u>Authority</u> <u>Gazette</u> : | tion Histor Boundary Tow <u>:</u> Proc | y <u>Document Search</u> (url to sear n clamation Order in Council 466 | ch results page of Annexation PDF's) <u>Effective Date</u> | • |
| Incorpora <u>Municipal</u> <u>Status</u> : | tion Histor Boundary Tow <u>:</u> Proc | Y <u>Document Search</u> (url to sear n clamation Order in Council 466 15, 1907, p. 5 cted as the Town of Nanton. | ch results page of Annexation PDF's) <u>Effective Date</u> | 2: August 02, 1907 |
| Incorpora <u>Municipal</u> <u>Status</u> : <u>Authority</u> <u>Gazette</u> : <u>Commen</u> | tion Histor Boundary Tow <u>c</u> : Proc Aug <u>ts</u> : Erec Villa | Y <u>Document Search</u> (url to sear n clamation Order in Council 466 15, 1907, p. 5 cted as the Town of Nanton. | ch results page of Annexation PDF's) <u>Effective Date</u> 6/07 <u>Authority Date</u> | 2: August 02, 1907 |
| Incorpora <u>Municipal</u> <u>Status</u> : <u>Authority</u> <u>Gazette</u> : <u>Comment</u> <u>Status</u> : | tion Histor Boundary Tow <u>r</u> : Proo Aug <u>ts</u> : Erec Villa <u>r</u> : Ord | y <u>Document Search</u> (url to sear n clamation Order in Council 466 15, 1907, p. 5 cted as the Town of Nanton. | ch results page of Annexation PDF's) <u>Effective Date</u> 5/07 <u>Authority Date</u> <u>Effective Date</u> | 2: August 02, 1907 |



Contacts Profile

Created on 6/27/2025 12:49:23PM

Town of Nanton

Municipal Code: 0232

Nanton, AB T0L 1R0

Fax: 403-646-2653

Phone: 403-646-2029

PO Box 609

Web Site: www.nanton.ca

Email: cao@nanton.ca

Hours of Operation:

8:30am-4:00pm Mon-Fri

Mayor

Jennifer Handley Email: jhandley@nanton.ca

Councillors

Victor Richard Czop David Kirk Mitchell John Dozeman Kenneth Sorenson Roger Miller Vacant

Chief Administrative Officer

Neil Smith Email: cao@nanton.ca

MLA & Constituency

Chelsae Petrovic, Livingstone-Macleod



Statistics Profile Created on 6/27/2025 12:51:00PM

Town of Nanton

Municipal Code:0232

Membership in regional services commissions

Foothills Regional Emergency Services Commission

- Foothills Regional Services Commission
- Oldman River Regional Services Commission

| | <u>2021</u> | <u>2020</u> | <u>2019</u> | <u>2018</u> | <u>2017</u> |
|--|-------------|-------------|-------------|-------------|-------------|
| Population | | | 2,181 | 2,181 | 2,181 |
| Total Full-Time Municipal Positions | 17 | 16 | 17 | 17 | 18 |
| Total Area of Municipality (Hectares) | 478.0 | 478.0 | 478.0 | 480.1 | 480.1 |
| Number of Hamlets (Specialized Municipalities & Municipal Districts Only) | | | | | |
| Length of all Open Roads Maintained (Kilometers) | 20.00 | 20.00 | 20.00 | 20.00 | 20.00 |
| Water Mains Length (Kilometers) | 23.68 | 23.68 | 23.68 | 23.68 | 23.68 |
| Wastewater Mains Length (Kilometers) | 19.50 | 19.50 | 19.50 | 19.50 | 19.50 |
| Storm Drainage Mains Length (Kilometers) | 5.92 | 5.92 | 5.92 | 5.92 | 5.92 |
| Number of Residences (Summer Villages Only) | | | | | |
| Number of Dwelling Units | 1,047 | 1,041 | 1,040 | 949 | 940 |

lberta Government

Created on 6/27/2025 12:52:52PM

Town of Nanton

Municipal Code: 0232

| | 2024 | 2020 | 2040 |
|---|---------------------|--------------|--------------|
| Assets | <u>2021</u> | <u>2020</u> | <u>2019</u> |
| Cash and Temporary Investments | \$5,703,820 | \$4,269,292 | \$4,102,428 |
| Taxes & Grants in Place of Taxes Receivable | | | |
| Current | 82,144 | 142,810 | 35,725 |
| Arrears | 57,477 | 76,734 | 143,937 |
| Allowance | 0 | 0 | 0 |
| Receivable From Other Governments | 58,103 | 69,128 | 126,611 |
| Loans Receivable | 0 | 0 | 0 |
| Trade and Other Receivables | 299,183 | 0 | 0 |
| Debt Charges Recoverable | 0 | 272,708 | 266,047 |
| Inventories Held for Resale | | | |
| Land | 283,344 | 287,603 | 289,106 |
| Other | 0 | 0 | 0 |
| Long Term Investments | 504,833 | 727,272 | 714,482 |
| Other Current Assets | 0 | 0 | 0 |
| Other Long Term Assets | 0 | 0 | 0 |
| Total Financial Assets | \$6,988,904 | \$5,845,547 | \$5,678,336 |
| Liabilities | ¢ 0 | \$ 0 | ۴۵ |
| Temporary Loans Payable | \$0 | \$0 | \$0 |
| Payable to Other Governments | 0 | 0 | 0 |
| Accounts Payable & Accrued Liabilities | 290,696 | 385,563 | 468,096 |
| Deposit Liabilities | 117,361 | 0 | 117,671 |
| Deferred Revenue | 417,107 | 348,881 | 214,577 |
| Long Term Debt | 773,516 | 803,136 | 831,857 |
| Other Current Liabilities | 0 | 0 | 0 |
| Other Long Term Liabilities | 0 | 0 | 0 |
| Total Liabilities | \$1,598,680 | \$1,537,580 | \$1,632,201 |
| Net Financial Assets (Net Debt) | \$5,390,224 | \$4,307,967 | \$4,046,135 |
| Non-Financial Assets | | | |
| Tangible Capital Assets | \$37,834,639 | \$38,001,309 | \$37,861,137 |
| Inventory for Consumption | 0 | 0 | 0 |
| Prepaid Expenses | 103,555 | 112,329 | 105,622 |
| Total Non-Financial Assets | \$37,938,194 | \$38,113,638 | \$37,966,759 |
| Accumulated Surplus | <u>\$43,328,418</u> | \$42,421,605 | \$42,012,894 |



Created on 6/27/2025 12:52:52PM

| Town of Nanton | | Μι | unicipal Code: 0232 |
|-----------------------------------|-------------|-------------|---------------------|
| Accumulated Surplus | <u>2021</u> | <u>2020</u> | <u>2019</u> |
| Unrestricted Surplus | 380,827 | 153,765 | 126,318 |
| Restricted Surplus | 5,243,534 | 4,351,806 | 4,117,865 |
| Equity in Tangible Capital Assets | 37,704,057 | 37,916,034 | 37,768,711 |

| | <u>2021</u> | <u>2020</u> | <u>2019</u> |
|------------------------|-------------|-------------|-------------|
| Debt Limit Information | | | |
| Debt limit | 8,552,453 | 8,291,079 | 7,887,239 |
| Actual debt | 773,516 | 803,136 | 831,857 |
| Debt servicing limit | 1,425,409 | 1,381,847 | 1,314,540 |
| Actual servicing | 52,557 | 52,557 | 52,557 |
| | | | |
| Education Taxes | 799,178 | 794,746 | 856,989 |

lberta Government

Property Tax Rates Profile

Created on 6/27/2025 12:53:44PM

Municipal Code:

Property Tax Rates (expressed in mills)

1berta Government

Assessment Profile

Created on 6/27/2025 12:54:57PM

| Town of Nanton | | | Municipal Code: 0232 |
|---|-----------------------------|----------------------------|----------------------|
| | <u>2024</u> | <u>2023</u> | <u>2022</u> |
| Equalized Assessment | | | |
| Residential | \$270,007,861 | \$248,592,196 | \$240,668,194 |
| Farmland | 30,820 | 30,820 | 30,820 |
| Non-residential | 56,288,863 | 51,846,474 | 48,556,447 |
| Non-residential linear | 4,167,240 | 3,493,000 | 3,431,520 |
| Non-residential railway | 0 | 0 | 0 |
| Non-res. co-generating M&E | 0 | 0 | 0 |
| Machinery and equipment | 5,511,560 | 5,261,870 | 5,236,940 |
| Total = | \$336,006,344 | \$309,224,360 | \$297,923,921 |
| Equalized municipal tax rates* | 0 | 0 | 0.0131 |
| * The formula is to divide prior year's Municipal | Property Taxes by current y | vear's Total Equalized Ass | essment |
| Assessment Statistics | | | |
| Total assessment services cost | \$0 | \$0 | \$0 |
| Number of Asst. Complaints Heard by Assessment Review Board | 0 | 0 | 0 |

| Gover | nment | | Location and History Profile Created on 6/27/2025 12:47:29PM | |
|--|---|---|---|---|
| Town c | of Noble | eford | | Municipal Code: 02 |
| Location [| Descriptio | n | View Location Map (url to the pdf location map) | |
| Twp | Rge | Mer | Longitude | Latitude |
| 11 | 23 | W4 | 113°3' | 49°53' |
| Incorpora | tion Histor | ry | | |
| Incorpora Municipal | tion Histor Boundary | r y Docume | nt Search (url to search results page of Annexation PDF's) | |
| Incorpora Municipal <u>Status</u> : | tion Histon Boundary Tow | r y Docume n | nt Search (url to search results page of Annexation PDF's) Effective Date: | • |
| <u>Status</u> : <u>Authority</u> | tion Histor Boundary Tow : O.C | r y Docume n . 028/20 | nt Search (url to search results page of Annexation PDF's) <u>Effective Date</u> : 18 <u>Authority Date</u> : | • |
| Incorpora Municipal Status: Authority Gazette: | tion Histor Boundary Tow : O.C Mar | r y <u>Docume</u> n . 028/20 ⁻ ch 15,20 | nt Search (url to search results page of Annexation PDF's) Effective Date: 18 Authority Date: 18, Page No 8 | February 21, 2018 |
| Incorpora <u>Municipal</u> <u>Status</u> : <u>Authority</u> | tion Histor Boundary Tow : O.C Mar | r y <u>Docume</u> n . 028/20 ⁻ ch 15,20 | nt Search (url to search results page of Annexation PDF's) <u>Effective Date</u> : 18 <u>Authority Date</u> : | February 21, 2018 |
| Incorpora Municipal Status: Authority Gazette: | tion Histor Boundary Tow : O.C Mar | n . 028/20 ⁻ ch 15,20 ctive Fet | nt Search (url to search results page of Annexation PDF's) Effective Date: 18 Authority Date: 18, Page No 8 | February 28, 2018 February 21, 2018 leford February 28, 1918 |
| Incorpora <u>Municipal</u> <u>Status</u> : <u>Authority</u> <u>Gazette</u> : <u>Comment</u> | tion Histor Boundary Tow : O.C Mar <u>s</u> : Effe Villa | n . 028/20 ⁻ ch 15,20 ctive Fet | nt Search (url to search results page of Annexation PDF's) Effective Date: 18 18 18 18 18 18, Page No 8 0.28,2018 the name of Village of Nobleford to the Town of Nob Effective Date: | February 21, 2018 leford |
| Incorpora Municipal Status: Authority Gazette: Comment Status: | tion Histor Boundary Tow : O.C Mar <u>s</u> : Effe Villa : Mini Mar | ry Docume n . 028/20 ch 15,20 ctive Fet ge sterial O 15, 1918 | nt Search (url to search results page of Annexation PDF's) Effective Date: 18 18 18 18 18 18, Page No 8 0.28,2018 the name of Village of Nobleford to the Town of Nob Effective Date: | February 21, 2018 leford February 28, 1918 |



Contacts Profile

Created on 6/27/2025 12:49:24PM

Town of Nobleford

Web Site: <u>www.nobleford.ab.ca</u> Email: admin@nobleford.ca

Hours of Operation:

9:00am-4:00pm Tue-Fri

Mayor

Joan Boeder Email: boeder.j@nobleford.ca

Councillors

Melissa Jensen Marinus de Leeuw

Corne Mans

William Oudshoorn

Chief Administrative Officer

Steven Leusink Email: cao@nobleford.ca

MLA & Constituency

Honourable Joseph Schow, Cardston-Siksika

The Municipal Profiles are a compilation of statistical, financial, and other information about municipalities in the Province of Alberta. The information is based on reports submitted and data made available to Alberta Municipal Affairs as of today. The Ministry is not responsible for the accuracy of the information. Users are encouraged to verify the accuracy of the information contained in the Municipal Profiles before relying on it

Municipal Code: 0236

PO Box 67, 906 Highway Avenue Nobleford, AB T0L 1S0 **Phone:** 403-824-3555 **Fax:** 403-824-3553



Statistics Profile Created on 6/27/2025 12:51:00PM

Town of Nobleford

Municipal Code:0236

Membership in regional services commissions

Lethbridge Regional Waste Management Services Commission

Oldman River Regional Services Commission

| | <u>2021</u> | <u>2020</u> | <u>2019</u> | <u>2018</u> | <u>2017</u> |
|--|-------------|-------------|-------------|-------------|-------------|
| Population | | | 1,278 | 1,278 | 1,278 |
| Total Full-Time Municipal Positions | 5 | 4 | 4 | 4 | 4 |
| Total Area of Municipality (Hectares) | 203.0 | 203.0 | 203.0 | 207.4 | 207.4 |
| Number of Hamlets (Specialized Municipalities & Municipal Districts Only) | | | | | |
| Length of all Open Roads Maintained (Kilometers) | 14.56 | 14.56 | 14.56 | 14.56 | 14.56 |
| Water Mains Length (Kilometers) | 11.05 | 11.05 | 11.05 | 11.05 | 11.05 |
| Wastewater Mains Length (Kilometers) | 11.42 | 11.42 | 11.42 | 11.42 | 11.42 |
| Storm Drainage Mains Length (Kilometers) | 0.19 | 0.19 | 0.19 | 0.19 | 0.19 |
| Number of Residences (Summer Villages Only) | | | | | |
| Number of Dwelling Units | 480 | 480 | 490 | 485 | 480 |



Created on 6/27/2025 12:52:52PM

Town of Nobleford

2021 2020 <u>2019</u> Assets \$3,330,379 \$3,218,539 \$4,711,302 Cash and Temporary Investments Taxes & Grants in Place of Taxes Receivable 12,667 Current 12,335 13,159 Arrears 6,711 0 20,940 0 0 Allowance 465,045 **Receivable From Other Governments** 21,378 21,886 Loans Receivable 0 0 Trade and Other Receivables 190,667 152,470 234,867 **Debt Charges Recoverable** 0 0 Inventories Held for Resale Land 479,491 114,461 283,602 Other 0 0 955,128 945,069 935,206 Long Term Investments 0 0 Other Current Assets 0 0 Other Long Term Assets **Total Financial Assets** \$4,996,089 \$4,908,251 \$6,220,962 Liabilities \$0 \$0 \$0 **Temporary Loans Payable** Payable to Other Governments 0 0 3,680 69,878 339,542 300,645 Accounts Payable & Accrued Liabilities **Deposit Liabilities** 0 0 **Deferred Revenue** 216,383 33,229 1,823,730 Long Term Debt 205.649 187,878 222,645 Other Current Liabilities 0 0 0 0 Other Long Term Liabilities **Total Liabilities** \$474,139 \$578,420 \$2,350,700 \$4,521,950 \$4,329,831 \$3,870,262 Net Financial Assets (Net Debt) **Non-Financial Assets Tangible Capital Assets** \$14,107,626 \$14,096,231 \$11,703,512 Inventory for Consumption 0 0

0 24,998 49.025 Prepaid Expenses **Total Non-Financial Assets** \$14,107,626 \$14,121,229 \$11,752,537 Accumulated Surplus \$18,451,060 \$15,622,799 \$18,629,576

The Municipal Profiles are a compilation of statistical, financial, and other information about municipalities in the Province of Alberta . The information is based on reports submitted and data made available to Alberta Municipal Affairs as of today. The Ministry is not responsible for the accuracy of the information. Users are encouraged to verify the accuracy of the information contained in the Municipal Profiles before relvina on it

Municipal Code: 0236

0

0

0

0

0

0

0

0

0

0



Created on 6/27/2025 12:52:52PM

| Town of Nobleford | | Μι | inicipal Code: 0236 |
|-----------------------------------|-------------|-------------|---------------------|
| | <u>2021</u> | <u>2020</u> | <u>2019</u> |
| Accumulated Surplus | | | |
| Unrestricted Surplus | 100,000 | 100,000 | 100,000 |
| Restricted Surplus | 4,609,828 | 4,460,478 | 4,041,932 |
| Equity in Tangible Capital Assets | 13,919,748 | 13,890,582 | 11,480,867 |

| | <u>2021</u> | <u>2020</u> | <u>2019</u> |
|------------------------|-------------|-------------|-------------|
| Debt Limit Information | | | |
| Debt limit | 1,914,392 | 2,312,816 | 2,070,114 |
| Actual debt | 187,878 | 205,650 | 222,644 |
| Debt servicing limit | 319,065 | 385,469 | 345,019 |
| Actual servicing | 26,864 | 26,864 | 26,864 |
| | | | |
| Education Taxes | 403,925 | 393,778 | 367,108 |

lberta Government

Property Tax Rates Profile

Created on 6/27/2025 12:53:44PM

Municipal Code:

Property Tax Rates (expressed in mills)



Government

Assessment Profile

Created on 6/27/2025 12:54:58PM

| Town of Nobleford | | | Municipal Code: 0236 |
|---|---------------------------|----------------------------|----------------------|
| | <u>2024</u> | <u>2023</u> | <u>2022</u> |
| Equalized Assessment | | | |
| Residential | \$135,401,195 | \$129,231,461 | \$117,016,643 |
| Farmland | 17,690 | 22,280 | 22,280 |
| Non-residential | 37,432,547 | 36,637,150 | 29,814,925 |
| Non-residential linear | 1,627,600 | 1,372,130 | 1,335,420 |
| Non-residential railway | 0 | 0 | 0 |
| Non-res. co-generating M&E | 0 | 0 | 0 |
| Machinery and equipment | 7,900,010 | 4,243,170 | 4,360,040 |
| Total = | \$182,379,042 | \$171,506,191 | \$152,549,308 |
| Equalized municipal tax rates* | 0 | 0 | 0.0020 |
| * The formula is to divide prior year's Municipal | Property Taxes by current | year's Total Equalized Ass | sessment |
| Assessment Statistics | | | |
| Total assessment services cost | \$0 | \$0 | \$0 |
| Number of Asst. Complaints Heard by Assessment Review Board | 0 | 0 | 0 |

| Governn | nent | Cı | reated on 6/27/2025 12:47:30PM | |
|---|--|--|--|---|
| Town of | Okoto | ks | | Municipal Code: 0; |
| Location De | scription | n <u>∨</u> | <u>/iew Location Map</u> (url to the pdf location map) | |
| Twp I | Rge | Mer | Longitude | Latitude |
| 20 | 29 | W4 | 113°59' | 50°44' |
| - | | - | Search (url to search results page of Annexation PDF's) | |
| Municipal Bo | oundary [| Document | | lune 01 1904 |
| <u>Municipal Bo</u> | oundary [Towr | <u>วocument</u> า | Effective Date: | June 01, 1904 May 20, 1904 |
| <u>Status</u> : <u>Authority</u> : | Dundary [Towr Proc | Document | Drder in Council <u>Effective Date</u> : <u>Authority Date</u> : | |
| <u>Municipal Bo</u> <u>Status</u> : <u>Authority</u> : <u>Gazette</u> : | Towr Towr Proc May | Document Document Iamation C 31, 1904, | Drder in Council <u>Effective Date</u> : <u>Authority Date</u> : | |
| <u>Municipal Bo</u> <u>Status</u> : <u>Authority</u> : <u>Gazette</u> : <u>Comments</u> : | Towr Towr Proc May | Document n lamation C 31, 1904, ted as the | Drder in Council <u>Effective Date</u> : p. 6 | June 01, 1904 May 20, 1904 October 25, 1899 |
| Municipal Bo | Dundary I Towr Proc May Erec Villag | Document n lamation C 31, 1904, ted as the | Drder in Council <u>Effective Date</u> : p. 6 Town of Okotoks. <u>Effective Date</u> : <u>Effective Date</u> : | May 20, 1904 |

The Municipal Profiles are a compilation of statistical, financial, and other information about municipalities in the Province of Alberta. The information is based on reports submitted and data made available to Alberta Municipal Affairs as of today. The Ministry is not responsible for the accuracy of the information. Users are encouraged to verify the accuracy of the information contained in the Municipal Profiles before relving on it



Contacts Profile

Created on 6/27/2025 12:49:24PM

Town of Okotoks

Municipal Code: 0238

Okotoks, AB T1S 1K1 Phone: 403-938-4404

Fax: 403-938-7387

PO Box 20

Web Site: <u>www.okotoks.ca</u> Email: legislativeservices@okotoks.ca

Hours of Operation: 8:30am-4:00pm Mon-Fri

Mayor

Tanya Thorn Email: tthorn@okotoks.ca

Councillors

Oliver Hallmark Brent Robinson Ken Heemeryck Rachel Swendseid Gord Lang Vacant

Chief Administrative Officer

Elaine Vincent Email: evincent@okotoks.ca

MLA & Constituency

Honourable R.J. Sigurdson, Highwood



Statistics Profile Created on 6/27/2025 12:51:00PM

Town of Okotoks

Municipal Code:0238

Membership in regional services commissions

Foothills Regional Emergency Services Commission Foothills Regional Services Commission

| | <u>2021</u> | <u>2020</u> | <u>2019</u> | <u>2018</u> | <u>2017</u> |
|--|-------------|-------------|-------------|-------------|-------------|
| Population | | | 29,002 | 29,002 | 28,881 |
| Total Full-Time Municipal Positions | 223 | 210 | 205 | 212 | 195 |
| Total Area of Municipality (Hectares) | 3,900.0 | 3,900.0 | 3,900.0 | 3,906.3 | 3,902.5 |
| Number of Hamlets (Specialized Municipalities & Municipal Districts Only) | | | | | |
| Length of all Open Roads Maintained (Kilometers) | 163.50 | 163.00 | 161.60 | 160.00 | 158.82 |
| Water Mains Length (Kilometers) | 151.50 | 150.00 | 149.40 | 147.00 | 158.69 |
| Wastewater Mains Length (Kilometers) | 133.60 | 132.00 | 131.20 | 129.20 | 131.48 |
| Storm Drainage Mains Length (Kilometers) | 133.30 | 129.00 | 128.00 | 126.80 | 130.66 |
| Number of Residences (Summer Villages Only) | | | | | |
| Number of Dwelling Units | 10,475 | 10,308 | 10,206 | 10,061 | 9,887 |

renta 1

Created on 6/27/2025 12:52:52PM

Town of Okotoks

<u>2021</u> 2020 <u>2019</u> Assets \$33,692,596 \$22,171,941 \$12,214,570 Cash and Temporary Investments Taxes & Grants in Place of Taxes Receivable Current 1,253,386 1,820,002 1,827,351 538,719 Arrears 349,921 559,684 (7,720)(15.063)(13, 967)Allowance **Receivable From Other Governments** 382,776 332,906 3,034,025 80,000 150,000 170,000 Loans Receivable Trade and Other Receivables 7,185,505 8,262,692 10,460,433 **Debt Charges Recoverable** 0 0 0 Inventories Held for Resale Land 3,638,095 3,313,095 3,313,095 Other 119,628 128,660 140,118 39,850,861 38,787,017 37.250.835 Long Term Investments 0 0 0 Other Current Assets 0 0 0 Other Long Term Assets **Total Financial Assets** \$86,545,048 \$75,489,969 \$68,956,144 Liabilities \$0 \$0 \$0 **Temporary Loans Payable** Payable to Other Governments 0 0 0 10,353,417 12,215,810 8,234,112 Accounts Payable & Accrued Liabilities **Deposit Liabilities** 1,158,202 1,308,202 1,319,913 **Deferred Revenue** 5,667,874 6,559,956 2,106,783 Long Term Debt 24,271,722 21,923,582 18,444,115 Other Current Liabilities 0 0 0 Other Long Term Liabilities 0 0 0 **Total Liabilities** \$41,451,215 \$38,528,083 \$33,584,390 \$45,093,833 \$36,961,886 \$35,371,754 Net Financial Assets (Net Debt) **Non-Financial Assets** \$402,060,852 \$388,273,270 \$375,501,675 **Tangible Capital Assets** Inventory for Consumption 52,649 61,159 80,971 Prepaid Expenses 218,499 372,167 210,726 **Total Non-Financial Assets** \$402,332,000 \$388,706,596 \$375,793,372 Accumulated Surplus \$447,425,833 \$425,668,482 \$411,165,126

The Municipal Profiles are a compilation of statistical, financial, and other information about municipalities in the Province of Alberta. The information is based on reports submitted and data made available to Alberta Municipal Affairs as of today. The Ministry is not responsible for the accuracy of the information. Users are encouraged to verify the accuracy of the information contained in the Municipal Profiles before relving on it

Municipal Code: 0238



Created on 6/27/2025 12:52:52PM

| Town of Okotoks | | N | unicipal Code: 0238 |
|-----------------------------------|-------------|-------------|---------------------|
| Accumulated Surplus | <u>2021</u> | <u>2020</u> | <u>2019</u> |
| | | | |
| Unrestricted Surplus | 21,174,261 | 17,019,113 | 10,979,193 |
| Restricted Surplus | 45,462,442 | 38,820,214 | 40,576,882 |
| Equity in Tangible Capital Assets | 380,789,130 | 369,829,155 | 359,609,051 |

| | <u>2021</u> | <u>2020</u> | <u>2019</u> |
|------------------------|-------------|-------------|-------------|
| Debt Limit Information | | | |
| Debt limit | 101,021,529 | 94,957,052 | 94,231,919 |
| Actual debt | 24,271,722 | 18,444,115 | 21,923,582 |
| Debt servicing limit | 16,836,922 | 15,826,175 | 15,705,320 |
| Actual servicing | 2,022,782 | 1,681,815 | 4,112,351 |
| | | | |
| Education Taxes | 14,483,124 | 14,437,137 | 14,262,442 |

lberta Government

Property Tax Rates Profile

Created on 6/27/2025 12:53:44PM

Municipal Code:

Property Tax Rates (expressed in mills)

1berta Government

Assessment Profile

Created on 6/27/2025 12:54:58PM

| Town of Okotoks | | | Municipal Code: 0238 |
|---|---------------------------|---------------------------|----------------------|
| | <u>2024</u> | <u>2023</u> | <u>2022</u> |
| Equalized Assessment | | | |
| Residential | \$5,381,460,147 | \$4,774,855,414 | \$4,466,915,691 |
| Farmland | 1,040,120 | 1,040,860 | 1,043,750 |
| Non-residential | 756,162,048 | 723,980,543 | 708,619,444 |
| Non-residential linear | 33,165,420 | 32,210,500 | 30,286,440 |
| Non-residential railway | 0 | 0 | 0 |
| Non-res. co-generating M&E | 0 | 0 | 0 |
| Machinery and equipment | 0 | 0 | 0 |
| Total = | \$6,171,827,735 | \$5,532,087,317 | \$5,206,865,325 |
| Equalized municipal tax rates* | 0 | 0 | 0.0058 |
| * The formula is to divide prior year's Municipal | Property Taxes by current | year's Total Equalized As | sessment |
| Assessment Statistics | | | |
| Total assessment services cost | \$0 | \$0 | \$0 |
| Number of Asst. Complaints Heard by Assessment Review Board | 0 | 0 | 0 |

| Goverr | nment | | eated on 6/27/2025 12:47:30PM | |
|---|---|---|---|--|
| Town o | f Olds | | | Municipal Code: 02 |
| Location D | escriptior | n <u>Vi</u> | ew Location Map (url to the pdf location map) | |
| Twp | Rge | Mer | Longitude | Latitude |
| 32 | 1 | W5 | 114°6' | 51°47' |
| Incorporati | ion Histor | - | | |
| Incorporati Municipal E | ion Histor Boundary I | 'y Document S | Search (url to search results page of Annexation PDF's) | |
| Incorporati Municipal E <u>Status</u> : | ion Histor Boundary I Town | 'y Document S n | Search (url to search results page of Annexation PDF's) | July 01, 1905 |
| Incorporati <u>Municipal E</u> <u>Status</u> : <u>Authority</u> : | ion Histor Boundary I Town Orde | y Document S n er in Counci | Search (url to search results page of Annexation PDF's) Effective Date: il | - |
| Incorporati Municipal E <u>Status</u> : <u>Authority</u> : <u>Gazette</u> : | ion Histor Boundary I Town Orde June | Ƴ Document S n er in Counci ∋ 30, 1905, ∣ | Search (url to search results page of Annexation PDF's) Effective Date: il p. 5 | - |
| Incorporati Municipal E <u>Status</u> : <u>Authority</u> : <u>Gazette</u> : | ion Histor Boundary I Town Orde June | Ƴ Document S n er in Counci ∋ 30, 1905, ∣ | Search (url to search results page of Annexation PDF's) Effective Date: il | - |
| Incorporati | ion Histor Boundary I Town Orde June | y Document S n er in Counci e 30, 1905, ∣ cted as the T | Search (url to search results page of Annexation PDF's) Effective Date: il p. 5 | June 13, 1905 |
| Incorporati <u>Municipal E</u> <u>Status</u> : <u>Authority</u> : <u>Gazette</u> : <u>Comments</u> | ion Histor Boundary I Town Orde June E: Erec Villa | y Document S n er in Counci e 30, 1905, ∣ cted as the T | Search (url to search results page of Annexation PDF's) Effective Date: il Authority Date: p. 5 Town of Olds. Effective Date: | July 01, 1905 June 13, 1905 May 26, 1896 May 26, 1896 |
| Incorporati Municipal E Status: Authority: Gazette: Comments Status: | ion Histor Boundary I Town Orde June s: Erec Villa Orde Jun | y Document S n er in Counci e 30, 1905, ∣ cted as the T ge er in Counci 01, 1896, p | Search (url to search results page of Annexation PDF's) Effective Date: Authority Date: p. 5 Town of Olds. Effective Date: Authority Date: | June 13, 1905 May 26, 1896 |

The Municipal Profiles are a compilation of statistical, financial, and other information about municipalities in the Province of Alberta. The information is based on reports submitted and data made available to Alberta Municipal Affairs as of today. The Ministry is not responsible for the accuracy of the information. Users are encouraged to verify the accuracy of the information contained in the Municipal Profiles before relving on it



Contacts Profile

Created on 6/27/2025 12:49:24PM

Town of Olds

Municipal Code: 0239

4512 - 46 Street

Olds, AB T4H 1R5 Phone: 403-556-6981

Fax: 403-556-6537

Web Site: www.olds.ca

Email: admin@olds.ca

Hours of Operation:

8:30am-4:30pm Mon-Fri Mavor

Judy Dahl Email: jdahl@olds.ca

Councillors

Wanda Laurel Blatz Heather Ryan

James Andrew Cummings Donald Harvey Walsh Daniel Robert Daley Darren James Wilson

Chief Administrative Officer

Brent Williams Email: bwilliams@olds.ca

MLA & Constituency

Honourable Nathan Cooper, Olds-Didsbury-Three Hills



Statistics Profile Created on 6/27/2025 12:51:00PM

Town of Olds

Municipal Code:0239

Membership in regional services commissions

Mountain View Regional Waste Management Commission

Mountain View Regional Water Services Commission

South Red Deer Regional Wastewater Commission

| | <u>2021</u> | <u>2020</u> | <u>2019</u> | <u>2018</u> | <u>2017</u> |
|--|-------------|-------------|-------------|-------------|-------------|
| Population | | | 9,184 | 9,184 | 9,184 |
| Total Full-Time Municipal Positions | 69 | 70 | 69 | 70 | 69 |
| Total Area of Municipality (Hectares) | 1,690.0 | 1,492.0 | 1,492.0 | 1,502.6 | 1,502.6 |
| Number of Hamlets (Specialized Municipalities & Municipal Districts Only) | | | | | |
| Length of all Open Roads Maintained (Kilometers) | 111.00 | 104.80 | 104.80 | 104.60 | 103.70 |
| Water Mains Length (Kilometers) | 72.90 | 84.30 | 84.30 | 83.40 | 82.00 |
| Wastewater Mains Length (Kilometers) | 73.70 | 75.80 | 75.80 | 75.20 | 74.80 |
| Storm Drainage Mains Length (Kilometers) | 141.60 | 50.50 | 50.50 | 49.80 | 49.10 |
| Number of Residences (Summer Villages Only) | | | | | |
| Number of Dwelling Units | 3,764 | 4,190 | 4,190 | 4,190 | 4,157 |

berta Government

Created on 6/27/2025 12:52:52PM

Town of Olds

| | <u>2021</u> | <u>2020</u> | <u>2019</u> |
|---|---------------|---------------|---------------|
| Assets | | | |
| Cash and Temporary Investments | \$8,411,280 | \$15,593,995 | \$3,997,477 |
| Taxes & Grants in Place of Taxes Receivable | | | |
| Current | 463,657 | 434,339 | 440,120 |
| Arrears | 303,255 | 210,372 | 107,534 |
| Allowance | 0 | 0 | 0 |
| Receivable From Other Governments | 297,496 | 333,597 | 210,637 |
| Loans Receivable | 15,000,000 | 14,095,626 | 14,095,626 |
| Trade and Other Receivables | 8,662,555 | 4,525,310 | 6,178,126 |
| Debt Charges Recoverable | 0 | 0 | 0 |
| Inventories Held for Resale | | | |
| Land | 14,888 | 17,825 | 22,516 |
| Other | 0 | 0 | 0 |
| Long Term Investments | 81,749 | 81,760 | 81,742 |
| Other Current Assets | 0 | 0 | 0 |
| Other Long Term Assets | 0 | 0 | 0 |
| Total Financial Assets | \$33,234,880 | \$35,292,824 | \$25,133,778 |
| Liabilities | | | |
| Temporary Loans Payable | \$0 | \$0 | \$0 |
| Payable to Other Governments | 0 | 0 | 0 |
| Accounts Payable & Accrued Liabilities | 2,599,627 | 4,131,169 | 3,061,223 |
| Deposit Liabilities | 932,427 | 786,625 | 784,255 |
| Deferred Revenue | 4,062,616 | 1,626,071 | 474,785 |
| Long Term Debt | 20,771,994 | 31,936,804 | 22,100,186 |
| Other Current Liabilities | 0 | 0 | 0 |
| Other Long Term Liabilities | 0 | 0 | 0 |
| Total Liabilities | \$28,366,664 | \$38,480,669 | \$26,420,449 |
| Net Financial Assets (Net Debt) | \$4,868,216 | \$(3,187,845) | \$(1,286,671) |
| Non-Financial Assets | | | |
| Tangible Capital Assets | \$101,143,007 | \$95,297,594 | \$91,224,540 |
| Inventory for Consumption | 0 | 0 | 0 |
| Prepaid Expenses | 43,998 | 19,975 | 187,170 |
| Total Non-Financial Assets | \$101,187,005 | \$95,317,569 | \$91,411,710 |
| Accumulated Surplus | \$106,055,221 | \$92,129,724 | \$90,125,039 |

The Municipal Profiles are a compilation of statistical, financial, and other information about municipalities in the Province of Alberta. The information is based on reports submitted and data made available to Alberta Municipal Affairs as of today. The Ministry is not responsible for the accuracy of the information. Users are encouraged to verify the accuracy of the information contained in the Municipal Profiles before reliving on it

Municipal Code: 0239



Created on 6/27/2025 12:52:52PM

| Town of Olds | | | Municipal Code: 0239 |
|-----------------------------------|-------------|-------------|----------------------|
| Accumulated Surplus | <u>2021</u> | <u>2020</u> | <u>2019</u> |
| Unrestricted Surplus | 5,576,230 | 4,274,480 | 1,422,655 |
| Restricted Surplus | 9,686,542 | 9,637,053 | 8,999,594 |
| Equity in Tangible Capital Assets | 80,840,645 | 78,218,191 | 79,702,790 |

| | <u>2021</u> | <u>2020</u> | <u>2019</u> |
|------------------------|-------------|-------------|-------------|
| Debt Limit Information | | | |
| Debt limit | 36,042,534 | 36,880,847 | 36,635,333 |
| Actual debt | 34,119,669 | 35,458,486 | 25,781,895 |
| Debt servicing limit | 6,007,089 | 6,146,808 | 6,105,889 |
| Actual servicing | 2,336,138 | 2,221,833 | 1,544,730 |
| | | | |
| Education Taxes | 4,195,732 | 4,059,706 | 3,998,059 |

lberta Government

Property Tax Rates Profile

Created on 6/27/2025 12:53:44PM

Municipal Code:

Property Tax Rates (expressed in mills)

1berta Government

Assessment Profile

Created on 6/27/2025 12:54:58PM

| Town of Olds | | | Municipal Code: 0239 |
|---|------------------------------|---------------------------|----------------------|
| | <u>2024</u> | <u>2023</u> | <u>2022</u> |
| Equalized Assessment | | | |
| Residential | \$1,243,462,149 | \$1,134,102,212 | \$1,127,544,066 |
| Farmland | 623,110 | 619,620 | 499,480 |
| Non-residential | 374,238,665 | 339,482,506 | 337,763,922 |
| Non-residential linear | 15,523,530 | 14,852,860 | 14,317,960 |
| Non-residential railway | 0 | 0 | 0 |
| Non-res. co-generating M&E | 0 | 0 | 0 |
| Machinery and equipment | 32,040,380 | 30,208,320 | 28,978,450 |
| Total | \$1,665,887,834 | \$1,519,265,518 | \$1,509,103,878 |
| Equalized municipal tax rates* | 0 | 0 | 0.0064 |
| * The formula is to divide prior year's Municipa | al Property Taxes by current | year's Total Equalized As | sessment |
| Assessment Statistics | | | |
| Total assessment services cost | \$0 | \$0 | \$0 |
| Number of Asst. Complaints Heard by Assessment Review Board | 0 | 0 | 0 |

| Gov | vernment | | Location and History Profile Created on 6/27/2025 12:47:30PM | |
|---|---|---|---|---|
| Town | of Onov | /ay | | Municipal Code: 02 |
| Locatior | n Descriptio | n | View Location Map (url to the pdf location map) | |
| Twp | Rge | Mer | Longitude | Latitude |
| 54 | 2 | W5 | 114°12' | 53°42' |
| Incorpo | eighbour: La ration Histo al Boundary | ry | nne County <u>nt Search</u> (url to search results page of Annexation PDF's) | |
| Incorpo Municipa | ration Histo | r y Docume | | September 01, 2005 |
| Incorpor <u>Municipa</u> <u>Status</u> : <u>Authori</u> | ration Histo al Boundary Tow <u>ty</u> : Ord | r y Docume 'n | nt Search (url to search results page of Annexation PDF's) | • |
| Incorpor <u>Municipa</u> <u>Status</u> : <u>Authorit</u> <u>Gazette</u> | ration Histo al Boundary Tow ty: Ord | r y Docume n er in Cou | nt <u>Search</u> (url to search results page of Annexation PDF's) <u>Effective Date</u> : | July 26, 2005 |
| Incorpor Municipa Status: Authorit Gazette Comme | ration Histo al Boundary Tow ty: Ord | r y Docume n er in Cou rus and n | nt Search (url to search results page of Annexation PDF's) Effective Date: Authority Date: | July 26, 2005 |
| Incorpo | ration Histo al Boundary Tow ty: Ord : ents: Stat | r y Docume n er in Cou rus and n | nt Search (url to search results page of Annexation PDF's) Incil 377/2005 Effective Date: Authority Date: name change for the Village of Onoway to the Town of Onoway Effective Date: Effective Date: Effective Date: | July 26, 2005 |
| Incorpor Municipa Status: Authorit Gazette Comme Status: | ration Histo al Boundary Tow ty: Ord : ents: Stat villa ty: Min : Jul | ry Docume In er in Cou tus and n ige isterial O 14, 1923 | nt Search (url to search results page of Annexation PDF's) Incil 377/2005 Effective Date: Authority Date: name change for the Village of Onoway to the Town of Onoway Incident of the Village of Onoway to the Town of Onoway Incident of the Village of Onoway to the Town of Onoway Incident of the Village of Onoway to the Town of Onoway Incident of the Village of Onoway to the Town of Onoway Incident of the Village of Onoway to the Town of Onoway Incident of the Village of Onoway to the Town of Onoway Incident of the Village of Onoway to the Town of Onoway Incident of the Village of Onoway to the Town of Onoway Incident of the Village of Onoway to the Town of Onoway Incident of the Village of Onoway to the Town of Onoway Incident of the Village of Onoway to the Town of Onoway Incident of the Village of Onoway to the Town of Onoway Incident of the Village of Onoway to the Town of Onoway Incident of the Village of Onoway to the Town of Onoway Incident of the Village of Onoway Incident of | July 26, 2005 June 25, 1923 June 25, 1923 |

The Municipal Profiles are a compilation of statistical, financial, and other information about municipalities in the Province of Alberta. The information is based on reports submitted and data made available to Alberta Municipal Affairs as of today. The Ministry is not responsible for the accuracy of the information. Users are encouraged to verify the accuracy of the information contained in the Municipal Profiles before relving on it



Contacts Profile

Created on 6/27/2025 12:49:25PM

Town of Onoway

Web Site: <u>www.onoway.ca</u>

Email: info@onoway.ca

Hours of Operation: 9:00am-4:00pm Mon-Fri

Mayor

Lenard Kwasny Email: lkwasny@onoway.ca

Councillors

Bridgitte Coninx Sheila Ann Pockett

Lisa Johnson

Robin Murray

Chief Administrative Officer

Jennifer Thompson Email: cao@onoway.ca

MLA & Constituency

Shane Getson, Lac Ste. Anne-Parkland

The Municipal Profiles are a compilation of statistical, financial, and other information about municipalities in the Province of Alberta. The information is based on reports submitted and data made available to Alberta Municipal Affairs as of today. The Ministry is not responsible for the accuracy of the information. Users are encouraged to verify the accuracy of the information contained in the Municipal Profiles before relying on it

Municipal Code: 0240

PO Box 540 Onoway, AB T0E 1V0 Phone: 780-967-5338 Fax: 780-967-3226



Statistics Profile

Created on 6/27/2025 12:51:01PM

Town of Onoway

Municipal Code:0240

Membership in regional services commissions

Capital Region Assessment Services Commission

Highway 43 East Waste Commission

West Inter Lake District Regional Water Services Commission

| | <u>2021</u> | <u>2020</u> | <u>2019</u> | <u>2018</u> | <u>2017</u> |
|--|-------------|-------------|-------------|-------------|-------------|
| Population | | | 1,029 | 1,029 | 1,029 |
| Total Full-Time Municipal Positions | 6 | 7 | 8 | 6 | 6 |
| Total Area of Municipality (Hectares) | 346.0 | 346.0 | 346.0 | 311.0 | 311.0 |
| Number of Hamlets (Specialized Municipalities & Municipal Districts Only) | | | | | |
| Length of all Open Roads Maintained (Kilometers) | 17.15 | 17.15 | 17.15 | 17.15 | 17.15 |
| Water Mains Length (Kilometers) | 8.38 | 8.38 | 8.38 | 8.38 | 8.38 |
| Wastewater Mains Length (Kilometers) | 4.85 | 4.85 | 4.85 | 4.85 | 4.85 |
| Storm Drainage Mains Length (Kilometers) | 1.56 | 1.56 | 1.56 | 1.56 | 1.18 |
| Number of Residences (Summer Villages Only) | | | | | |
| Number of Dwelling Units | 435 | 435 | 435 | 435 | 435 |

lberta Government

Municipal Code: 0240

Created on 6/27/2025 12:52:52PM

Town of Onoway

| | <u>2021</u> | <u>2020</u> | <u>2019</u> |
|---|--------------|--------------|---------------|
| Assets | | | |
| Cash and Temporary Investments | \$984,129 | \$518,733 | \$553,351 |
| Taxes & Grants in Place of Taxes Receivable | | | |
| Current | 41,865 | 73,733 | 49,478 |
| Arrears | 84,288 | 69,931 | 85,352 |
| Allowance | (21,741) | (21,741) | (21,741) |
| Receivable From Other Governments | 55,495 | 335,238 | 37,185 |
| Loans Receivable | 0 | 0 | 0 |
| Trade and Other Receivables | 143,309 | 127,958 | 192,655 |
| Debt Charges Recoverable | 0 | 0 | 0 |
| Inventories Held for Resale | | | |
| Land | 203,385 | 203,385 | 203,385 |
| Other | 0 | 0 | 0 |
| Long Term Investments | 0 | 0 | 0 |
| Other Current Assets | 0 | 0 | 0 |
| Other Long Term Assets | 0 | 0 | 0 |
| Total Financial Assets | \$1,490,730 | \$1,307,237 | \$1,099,665 |
| Liabilities - | | | |
| Temporary Loans Payable | \$0 | \$0 | \$0 |
| Payable to Other Governments | 100,000 | 200,000 | 300,000 |
| Accounts Payable & Accrued Liabilities | 301,409 | 179,303 | 207,752 |
| Deposit Liabilities | 0 | 0 | 0 |
| Deferred Revenue | 137,602 | 280,035 | 65,893 |
| Long Term Debt | 1,398,161 | 1,483,350 | 1,564,691 |
| Other Current Liabilities | 0 | 0 | 0 |
| Other Long Term Liabilities | 0 | 0 | 0 |
| Total Liabilities | \$1,937,172 | \$2,142,688 | \$2,138,336 |
| Net Financial Assets (Net Debt) | \$(446,442) | \$(835,451) | \$(1,038,671) |
| Non-Financial Assets | | | |
| Tangible Capital Assets | \$11,642,015 | \$11,502,359 | \$11,858,913 |
| Inventory for Consumption | 0 | 0 | 0 |
| Prepaid Expenses | 5,341 | 12,782 | 19,423 |
| Total Non-Financial Assets | \$11,647,356 | \$11,515,141 | \$11,878,336 |
| Accumulated Surplus | \$11,200,914 | \$10,679,690 | \$10,839,665 |



Created on 6/27/2025 12:52:52PM

| Town of Onoway | | Μι | inicipal Code: 0240 |
|-----------------------------------|-------------|-------------|---------------------|
| | <u>2021</u> | <u>2020</u> | <u>2019</u> |
| Accumulated Surplus | | | |
| Unrestricted Surplus | (82,232) | (200,000) | (405,306) |
| Restricted Surplus | 1,039,292 | 860,681 | 950,749 |
| Equity in Tangible Capital Assets | 10,243,854 | 10,019,009 | 10,294,222 |

| | <u>2021</u> | <u>2020</u> | <u>2019</u> |
|------------------------|-------------|-------------|-------------|
| Debt Limit Information | | | |
| Debt limit | 5,485,706 | 4,679,184 | 4,619,702 |
| Actual debt | 1,398,161 | 1,483,350 | 1,564,691 |
| Debt servicing limit | 914,284 | 779,864 | 769,950 |
| Actual servicing | 153,566 | 153,566 | 153,565 |
| | | | |
| Education Taxes | 323,535 | 336,793 | 329,820 |

lberta Government

Property Tax Rates Profile

Created on 6/27/2025 12:53:44PM

Municipal Code:

Property Tax Rates (expressed in mills)

Aberta Government

Assessment Profile

Created on 6/27/2025 12:54:58PM

| Town of Onoway | | | Municipal Code: 0240 |
|---|-----------------------------|----------------------------|----------------------|
| | <u>2024</u> | <u>2023</u> | <u>2022</u> |
| Equalized Assessment | | | |
| Residential | \$84,337,560 | \$77,405,000 | \$73,713,214 |
| Farmland | 77,930 | 77,930 | 78,170 |
| Non-residential | 35,053,524 | 28,092,178 | 28,819,033 |
| Non-residential linear | 2,244,930 | 2,145,070 | 2,041,220 |
| Non-residential railway | 0 | 0 | 0 |
| Non-res. co-generating M&E | 0 | 0 | 0 |
| Machinery and equipment | 938,700 | 903,550 | 902,360 |
| Total = | \$122,652,644 | \$108,623,728 | \$105,553,997 |
| Equalized municipal tax rates* | 0 | 0 | 0.0122 |
| * The formula is to divide prior year's Municipal | Property Taxes by current y | year's Total Equalized Ass | essment |
| Assessment Statistics | | | |
| Total assessment services cost | \$0 | \$0 | \$0 |
| Number of Asst. Complaints Heard by Assessment Review Board | 0 | 0 | 0 |

| Gove | rnment | | Location and History Profile Created on 6/27/2025 12:47:31PM | |
|---|--|--|---|---|
| Town o | of Oyen | | | Municipal Code: 02 |
| Location I | Descriptio | n | View Location Map (url to the pdf location map) | |
| Twp | Rge | Mer | Longitude | Latitude |
| 27 | 4 | W4 | 110°28' | 51°22' |
| Incorpora | ghbour: Sp ntion Histor | у | | |
| Incorpora Municipal | ation Histor | 'y Documen | nt <u>Search</u> (url to search results page of Annexation PDF's) | |
| Incorpora <u>Municipal</u> <u>Status</u> : | ntion Histor Boundary Tow | 'y Documen n | nt <u>Search</u> (url to search results page of Annexation PDF's) <u>Effective Date</u> : | • |
| Incorpora <u>Municipal</u> <u>Status</u> : <u>Authority</u> | tion Histor Boundary Tow <u>r</u> : Orde | 'y <u>Documen</u> n er in Cour | nt Search (url to search results page of Annexation PDF's) <u>Effective Date</u> : ncil 1436/65 <u>Authority Date</u> : | • |
| Incorpora <u>Municipal</u> <u>Status</u> : <u>Authority</u> <u>Gazette</u> : | tion Histor Boundary Tow <u>:</u> Orde Aug | y Documen n er in Cour 31, 1965 | nt Search (url to search results page of Annexation PDF's) Effective Date: ncil 1436/65 Authority Date: 5, p. 1720 | • |
| Incorpora <u>Municipal</u> <u>Status</u> : <u>Authority</u> <u>Gazette</u> : | tion Histor Boundary Tow <u>:</u> Orde Aug | y Documen n er in Cour 31, 1965 | nt Search (url to search results page of Annexation PDF's) <u>Effective Date</u> : ncil 1436/65 <u>Authority Date</u> : | • |
| Incorpora | tion Histor Boundary Tow <u>:</u> Orde Aug | 'y Documen n er in Cour 31, 1965 ned as th | nt Search (url to search results page of Annexation PDF's) Effective Date: ncil 1436/65 Authority Date: 5, p. 1720 | August 17, 1965 |
| Incorpora <u>Municipal</u> <u>Status</u> : <u>Authority</u> <u>Gazette</u> : <u>Comment</u> | tion Histor Boundary Tow <u>c</u> : Orde Aug <u>ts</u> : Forr Villa | y Documen n er in Cour 31, 1965 ned as the ge | nt Search (url to search results page of Annexation PDF's) Effective Date: ncil 1436/65 <u>Authority Date</u> : i, p. 1720 e Town of Oyen. | September 01, 1965 August 17, 1965 January 17, 1913 January 17, 1913 |
| Incorpora <u>Municipal</u> <u>Status</u> : <u>Authority</u> <u>Gazette</u> : <u>Comment</u> <u>Status</u> : | tion Histor Boundary Tow <u>c</u> : Orde Aug <u>ts</u> : Forr Villa <u>c</u> : Orde | y Documen n er in Cour 31, 1965 ned as the ge | at Search (url to search results page of Annexation PDF's) Effective Date: ncil 1436/65 6, p. 1720 e Town of Oyen. ncil 18/13 | August 17, 1965 January 17, 1913 |

The Municipal Profiles are a compilation of statistical, financial, and other information about municipalities in the Province of Alberta. The information is based on reports submitted and data made available to Alberta Municipal Affairs as of today. The Ministry is not responsible for the accuracy of the information. Users are encouraged to verify the accuracy of the information contained in the Municipal Profiles before relving on it



Contacts Profile

Created on 6/27/2025 12:49:25PM

Town of Oyen

Web Site: <u>www.townofoyen.com</u> Email: communications@oyen.ca

Hours of Operation:

8:30am-4:30 pm Mon-Fri

Mayor

Douglas A. Jones Email: d.jones@townofoyen.com

Councillors

Jack Hauck Ed Hogan Blake Hertz Robert Kacso Trevor Hittel James Walker

Chief Administrative Officer

Debbie Ross Email: cao@oyen.ca

MLA & Constituency

Honourable Nate Horner, Drumheller-Stettler

The Municipal Profiles are a compilation of statistical, financial, and other information about municipalities in the Province of Alberta. The information is based on reports submitted and data made available to Alberta Municipal Affairs as of today. The Ministry is not responsible for the accuracy of the information. Users are encouraged to verify the accuracy of the information contained in the Municipal Profiles before relying on it

Municipal Code: 0241

PO Box 360 Oyen, AB T0J 2J0 Phone: 403-664-3511 Fax: 403-664-3712



Statistics Profile Created on 6/27/2025 12:51:01PM

Town of Oyen

Municipal Code:0241

Membership in regional services commissions

Big Country Waste Management Services Commission Henry Kroeger Regional Water Services Commission

| | <u>2021</u> | <u>2020</u> | <u>2019</u> | <u>2018</u> | <u>2017</u> |
|--|-------------|-------------|-------------|-------------|-------------|
| Population | | | 1,022 | 1,022 | 1,022 |
| Total Full-Time Municipal Positions | 10 | 10 | 9 | 9 | 9 |
| Total Area of Municipality (Hectares) | 468.0 | 465.0 | 465.0 | 493.0 | 493.0 |
| Number of Hamlets (Specialized Municipalities & Municipal Districts Only) | | | | | |
| Length of all Open Roads Maintained (Kilometers) | 25.12 | 25.12 | 25.12 | 25.12 | 25.12 |
| Water Mains Length (Kilometers) | 22.40 | 22.40 | 22.40 | 22.40 | 22.40 |
| Wastewater Mains Length (Kilometers) | 12.16 | 12.16 | 12.16 | 12.16 | 12.16 |
| Storm Drainage Mains Length (Kilometers) | 1.56 | 1.56 | 1.56 | 1.56 | 1.56 |
| Number of Residences (Summer Villages Only) | | | | | |
| Number of Dwelling Units | 491 | 491 | 491 | 491 | 491 |

lberta Government

Created on 6/27/2025 12:52:53PM

Town of Oyen

| Annata | <u>2021</u> | <u>2020</u> | <u>2019</u> |
|---|---------------|---------------|--------------|
| Assets | ¢0 | ¢074 000 | ¢057.004 |
| Cash and Temporary Investments | \$0 | \$971,299 | \$657,994 |
| Taxes & Grants in Place of Taxes Receivable | 47 446 | 106 145 | 111 017 |
| Current | 47,416 | 106,145 | 111,817 |
| Arrears | 34,568 | 111,585 | 61,805 |
| Allowance | 0 | 0 | 0 |
| Receivable From Other Governments | 457,246 | 427,573 | 355,948 |
| Loans Receivable | 345,707 | 454,931 | 535,714 |
| Trade and Other Receivables | 191,127 | 391,262 | 212,140 |
| Debt Charges Recoverable | 0 | 0 | 0 |
| Inventories Held for Resale | 007 407 | 204 404 | 204.050 |
| Land | 307,467 | 301,194 | 304,059 |
| Other | 0 | 0 | 0 |
| Long Term Investments | 0 | 0 | 0 |
| Other Current Assets | 0 | 0 | 0 |
| Other Long Term Assets | 5,678 | 5,536 | 5,536 |
| Total Financial Assets Liabilities | \$1,389,209 | \$2,769,525 | \$2,245,013 |
| Temporary Loans Payable | \$579,319 | \$0 | \$0 |
| Payable to Other Governments | 21,251 | 0 | 0 |
| Accounts Payable & Accrued Liabilities | 208,890 | 634,222 | 638,146 |
| Deposit Liabilities | 0 | 0 | 1,329 |
| Deferred Revenue | 311,400 | 623,707 | 523,474 |
| Long Term Debt | 4,155,781 | 4,300,886 | 1,389,325 |
| Other Current Liabilities | 0 | 0 | 0 |
| Other Long Term Liabilities | 0 | 0 | 0 |
| Total Liabilities | \$5,276,641 | \$5,558,815 | \$2,552,274 |
| Net Financial Assets (Net Debt) | \$(3,887,432) | \$(2,789,290) | \$(307,261) |
| net Fillancial Assets (net Debt) | Ψ(0,001,402) | Ψ(2,100,200) | \$(001,201) |
| Non-Financial Assets | | | |
| Tangible Capital Assets | \$26,250,967 | \$25,628,205 | \$22,372,665 |
| Inventory for Consumption | 0 | 0 | 0 |
| Prepaid Expenses | 0 | 0 | 0 |
| Total Non-Financial Assets | \$26,250,967 | \$25,628,205 | \$22,372,665 |
| Accumulated Surplus | \$22,363,535 | \$22,838,915 | \$22,065,404 |

The Municipal Profiles are a compilation of statistical, financial, and other information about municipalities in the Province of Alberta. The information is based on reports submitted and data made available to Alberta Municipal Affairs as of today. The Ministry is not responsible for the accuracy of the information. Users are encouraged to verify the accuracy of the information contained in the Municipal Profiles before relving on it

Municipal Code: 0241



Created on 6/27/2025 12:52:53PM

| Town of Oyen | | Μι | unicipal Code: 0241 |
|-----------------------------------|-------------|-------------|---------------------|
| | <u>2021</u> | <u>2020</u> | <u>2019</u> |
| Accumulated Surplus | | | |
| Unrestricted Surplus | 129,260 | 1,145,230 | 723,266 |
| Restricted Surplus | 101,533 | 316,806 | 297,478 |
| Equity in Tangible Capital Assets | 22,132,742 | 21,376,879 | 21,044,660 |

| | <u>2021</u> | <u>2020</u> | <u>2019</u> |
|------------------------|-------------|-------------|-------------|
| Debt Limit Information | | | |
| Debt limit | 5,682,841 | 4,800,526 | 4,443,261 |
| Actual debt | 4,735,100 | 4,300,886 | 1,389,325 |
| Debt servicing limit | 947,140 | 800,088 | 740,543 |
| Actual servicing | 241,494 | 247,933 | 129,535 |
| | | | |
| Education Taxes | 243,129 | 241,523 | 232,167 |

lberta Government

Property Tax Rates Profile

Created on 6/27/2025 12:53:44PM

Municipal Code:

Property Tax Rates (expressed in mills)

1berta Government

Assessment Profile

Created on 6/27/2025 12:54:59PM

| Town of Oyen | | Ν | lunicipal Code: 0241 |
|---|-----------------------------|----------------------------|----------------------|
| | <u>2024</u> | <u>2023</u> | <u>2022</u> |
| Equalized Assessment | | | |
| Residential | \$70,652,215 | \$69,097,718 | \$67,457,464 |
| Farmland | 28,750 | 28,750 | 28,750 |
| Non-residential | 19,248,939 | 18,252,416 | 27,519,460 |
| Non-residential linear | 2,451,120 | 2,220,450 | 2,170,050 |
| Non-residential railway | 0 | 0 | 0 |
| Non-res. co-generating M&E | 0 | 0 | 0 |
| Machinery and equipment | 77,000 | 72,280 | 70,540 |
| Total | \$92,458,024 | \$89,671,614 | \$97,246,264 |
| Equalized municipal tax rates* | 0 | 0 | 0.0150 |
| * The formula is to divide prior year's Municipal F | Property Taxes by current y | ear's Total Equalized Asse | essment |
| Assessment Statistics | | | |
| Total assessment services cost | \$0 | \$0 | \$0 |
| Number of Asst. Complaints Heard by Assessment Review Board | 0 | 0 | 0 |

| Gove | ernment | | Location and History Created on 6/27/2025 12:47 | | |
|---|---------------------------------------|-------------------------------------|---|--|--|
| Town | of Pea | ce Rive | er | | Municipal Code: 02 |
| Location | Descripti | ion | View Location Map (url to the | pdf location map) | |
| Twp 84 Bural pa | Rge 21 | Mer W5 | District of Peace No. 135 | Longitude 117°17' | Latitude 56°15' |
| <u>Status</u> : Authorit <u>Gazette</u> : Commer | y: Pr No | ov 29, 191 | n Order in Council 2030/19 9, p. 795 the Town of Peace River. | <u>Effective Date</u> : <u>Authority Date</u> : | December 01, 1919 November 28, 1919 |
| <u>Status</u> : <u>Authorit</u> <u>Gazette</u> : <u>Commer</u> | y: Mi Ma <u>nts</u> : Th | | | Effective Date: <u>Authority Date</u> : ce River Crossing was changed | May 22, 1916 May 22, 1916 to the Village |
| <u>Status</u> : <u>Authorit</u> <u>Gazette</u> : Commer | <u>ү</u>: Мі Ји | llage inisterial C in 15, 191 | 4, p. 509 | Effective Date: <u>Authority Date</u> : rected as a Village under the na | June 02, 1914 June 02, 1914 |

The Municipal Profiles are a compilation of statistical, financial, and other information about municipalities in the Province of Alberta. The information is based on reports submitted and data made available to Alberta Municipal Affairs as of today. The Ministry is not responsible for the accuracy of the information. Users are encouraged to verify the accuracy of the information contained in the Municipal Profiles before relving on it



Contacts Profile

Created on 6/27/2025 12:49:26PM

Town of Peace River

Web Site: www.peaceriver.ca

Email: info@peaceriver.ca

Hours of Operation:

9:00am-4:30pm Mon-Thurs, 9:30am-4:30pm Fri

Mayor

Elaine Manzer Email: mayor@peaceriver.ca

Councillors

Marc Boychuk Donald Good David Bradley Carr Byron Schamehorn Orren Ford Shelly Shannon

Chief Administrative Officer

Barbara Miller Email: cao@peaceriver.ca

MLA & Constituency

Honourable Dan Williams, Peace River

The Municipal Profiles are a compilation of statistical, financial, and other information about municipalities in the Province of Alberta. The information is based on reports submitted and data made available to Alberta Municipal Affairs as of today. The Ministry is not responsible for the accuracy of the information. Users are encouraged to verify the accuracy of the information contained in the Municipal Profiles before relying on it

Municipal Code: 0247

PO Box 6600 Peace River, AB T8S 1S4 **Phone:** 780-624-2574 **Fax:** 780-624-4664



Statistics Profile Created on 6/27/2025 12:51:01PM

Town of Peace River

Municipal Code:0247

Membership in regional services commissions

(None)

| | <u>2021</u> | <u>2020</u> | <u>2019</u> | <u>2018</u> | <u>2017</u> |
|--|-------------|-------------|-------------|-------------|-------------|
| Population | | | 6,842 | 6,842 | 6,842 |
| Total Full-Time Municipal Positions | 67 | 67 | 70 | 66 | 66 |
| Total Area of Municipality (Hectares) | 2,875.0 | 2,875.0 | 2,875.0 | 2,881.6 | 2,881.6 |
| Number of Hamlets (Specialized Municipalities & Municipal Districts Only) | | | | | |
| Length of all Open Roads Maintained (Kilometers) | 75.58 | 75.58 | 75.58 | 75.58 | 75.58 |
| Water Mains Length (Kilometers) | 89.55 | 89.55 | 89.55 | 88.05 | 87.05 |
| Wastewater Mains Length (Kilometers) | 64.48 | 64.48 | 64.48 | 64.48 | 63.70 |
| Storm Drainage Mains Length (Kilometers) | 23.56 | 21.50 | 21.50 | 21.50 | 21.50 |
| Number of Residences (Summer Villages Only) | | | | | |
| Number of Dwelling Units | 2,902 | 2,902 | 2,898 | 2,898 | 2,892 |



Accumulated Surplus

Finance and Debt Limit Profile

Created on 6/27/2025 12:52:53PM

Town of Peace River

2021 2020 <u>2019</u> Assets \$8,754,520 \$6,468,305 \$5,027,087 Cash and Temporary Investments Taxes & Grants in Place of Taxes Receivable Current 759.866 1,013,775 539,388 Arrears 1.034,714 983,477 696,106 (736, 409)(72, 460)(72, 460)Allowance **Receivable From Other Governments** 8,047,800 6,364,003 3,538,739 Loans Receivable 0 0 Trade and Other Receivables 3,267,970 4,114,480 8,583,875 **Debt Charges Recoverable** 0 0 Inventories Held for Resale Land 28,881 28,881 28,881 Other 0 0 30 30 30 Long Term Investments 0 0 Other Current Assets Other Long Term Assets 1,318,526 1,523,183 1,732,345 **Total Financial Assets** \$22,475,898 \$20,423,674 \$20,073,991 Liabilities \$0 \$0 **Temporary Loans Payable** \$0 Payable to Other Governments 0 1,064,953 591 2,554,673 1,932,691 2,922,437 Accounts Payable & Accrued Liabilities **Deposit Liabilities** 71,933 73,334 68,906 **Deferred Revenue** 11,545,563 10,175,861 7,577,355 Long Term Debt 25,325,794 23.253.427 20,218,942 Other Current Liabilities 250,205 0 2,802,455 Other Long Term Liabilities 3,940,749 2,905,605 **Total Liabilities** \$43,688,917 \$39,405,871 \$33,590,686 \$(21,213,019) \$(18,982,197) \$(13,516,695) Net Financial Assets (Net Debt) **Non-Financial Assets** \$131,792,947 \$141,650,096 \$140,367,420 **Tangible Capital Assets** Inventory for Consumption 0 0 29,292 25,361 Prepaid Expenses 34,786 **Total Non-Financial Assets** \$131,822,239 \$141,675,457 \$140,402,206

The Municipal Profiles are a compilation of statistical, financial, and other information about municipalities in the Province of Alberta . The information is based on reports submitted and data made available to Alberta Municipal Affairs as of today. The Ministry is not responsible for the accuracy of the information. Users are encouraged to verify the accuracy of the information contained in the Municipal Profiles before relvina on it

\$110,609,220

\$122,693,260

Municipal Code: 0247

0

0

0

0

0

0

\$126,885,511



Created on 6/27/2025 12:52:53PM

| Town of Peace River | | Μ | unicipal Code: 0247 |
|-----------------------------------|-------------|-------------|---------------------|
| | <u>2021</u> | <u>2020</u> | <u>2019</u> |
| Accumulated Surplus | | | |
| Unrestricted Surplus | (6,775,243) | (5,234,803) | (2,650,747) |
| Restricted Surplus | 10,917,310 | 9,531,392 | 9,387,780 |
| Equity in Tangible Capital Assets | 106,467,153 | 118,396,671 | 120,148,478 |

| | <u>2021</u> | <u>2020</u> | <u>2019</u> |
|------------------------|-------------|-------------|-------------|
| Debt Limit Information | | | |
| Debt limit | 38,124,686 | 35,075,273 | 35,213,897 |
| Actual debt | 25,325,794 | 23,253,425 | 20,218,942 |
| Debt servicing limit | 6,354,114 | 5,845,879 | 5,868,983 |
| Actual servicing | 2,647,788 | 2,282,725 | 2,055,345 |
| | | | |
| Education Taxes | 2,768,275 | 2,862,895 | 2,841,872 |

lberta Government

Property Tax Rates Profile

Created on 6/27/2025 12:53:44PM

Municipal Code:

Property Tax Rates (expressed in mills)

Assessment Profile

1berta

Government

Created on 6/27/2025 12:54:59PM

| Town of Peace River | | | Municipal Code: 0247 |
|---|---------------------------|----------------------------|----------------------|
| | <u>2024</u> | <u>2023</u> | <u>2022</u> |
| Equalized Assessment | | | |
| Residential | \$649,233,824 | \$628,797,556 | \$626,567,723 |
| Farmland | 63,830 | 63,830 | 63,830 |
| Non-residential | 251,320,411 | 249,058,449 | 250,801,071 |
| Non-residential linear | 16,234,550 | 15,577,950 | 15,285,740 |
| Non-residential railway | 0 | 0 | 0 |
| Non-res. co-generating M&E | 0 | 0 | 0 |
| Machinery and equipment | 357,100 | 335,180 | 327,110 |
| Total = | \$917,209,715 | \$893,832,965 | \$893,045,474 |
| Equalized municipal tax rates* | 0 | 0 | 0.0127 |
| * The formula is to divide prior year's Municipal | Property Taxes by current | year's Total Equalized Ass | sessment |
| Assessment Statistics | | | |
| Total assessment services cost | \$0 | \$0 | \$0 |
| Number of Asst. Complaints Heard by Assessment Review Board | 0 | 0 | 0 |

| Gove | | | Location and History Prof Created on 6/27/2025 12:47:31P | | |
|---|--|---|---|---|---------------------------------------|
| Town | of Penh | old | | | Municipal Code: 0 |
| Location | Descriptio | n | View Location Map (url to the pdf lo | cation map) | |
| Twp | Rge | Mer | | Longitude | Latitude |
| 36 | 28 | W4 | | 113°52' | 52°8' |
| Incorpora | ation Histo | ry | | | |
| Incorpora | ation Histo | ry | County ant Search (url to search results page | of Annexation PDF's) | |
| Incorpora Municipa | ation Histo | r y Docume | | of Annexation PDF's) <u>Effective Date</u> : | September 01, 1980 |
| Incorpora <u>Municipa</u> <u>Status</u> : | ation Histor <u>I Boundary</u> Τοw <u>μ</u> : Ord | ry Docume n er in Cou | ent Search (url to search results page | | September 01, 1980 August 20, 1980 |
| Incorpora <u>Municipa</u> <u>Status</u> : <u>Authority</u> <u>Gazette</u> : | ation Histor I Boundary Tow <u>/</u> : Ord Sep | r y Docume n er in Cou 15, 198 | ent <u>Search</u> (url to search results page uncil 787/80 0, p. 3247 | Effective Date: | • |
| Incorpora <u>Municipa</u> <u>Status</u> : <u>Authority</u> <u>Gazette</u> : | ation Histor I Boundary Tow <u>/</u> : Ord Sep | r y Docume n er in Cou 15, 198 | ent Search (url to search results page | Effective Date: | • |
| Incorpora | ation Histor I Boundary Tow <u>/</u> : Ord Sep | r y Docume n er in Cou 15, 198 med as t | ent <u>Search</u> (url to search results page uncil 787/80 0, p. 3247 | Effective Date: | • |
| Incorpora <u>Municipa</u> <u>Status</u> : <u>Authority</u> <u>Gazette</u> : <u>Commen</u> | ation Histor I Boundary Τοw χ: Ord Sep <u>tts</u> : Forn Villa | ry Docume n er in Cou 15, 198 ned as t | ent <u>Search</u> (url to search results page uncil 787/80 0, p. 3247 | <u>Effective Date</u> : <u>Authority Date</u> : | August 20, 1980 |
| Incorpora <u>Municipa</u> <u>Status</u> : <u>Authority</u> <u>Gazette</u> : <u>Commen</u> <u>Status</u> : | ation Histor I Boundarγ Tow <u>μ</u> : Ord Sep <u>hts</u> : Forn Villa <u>μ</u> : Ord | ry Docume n er in Cou 15, 198 ned as t | ent Search (url to search results page uncil 787/80 0, p. 3247 he Town of Penhold. uncil 235/04 | Effective Date: Authority Date: Effective Date: | August 20, 1980 May 04, 1904 |

The Municipal Profiles are a compilation of statistical, financial, and other information about municipalities in the Province of Alberta. The information is based on reports submitted and data made available to Alberta Municipal Affairs as of today. The Ministry is not responsible for the accuracy of the information. Users are encouraged to verify the accuracy of the information contained in the Municipal Profiles before relving on it



Contacts Profile

Created on 6/27/2025 12:49:26PM

Town of Penhold

Web Site: <u>www.townofpenhold.ca</u> Email: info@townofpenhold.ca

Hours of Operation:

8:30am-noon, 12:30-4:30pm Mon-Fri

Mayor

Mike Yargeau Email: myargeau@townofpenhold.ca

Councillors

Teresa Cunningham Shawn Hamm Ken Denson Shaun Kranenborg Cameron Galisky Tyrone Muller

Chief Administrative Officer

Rick Binnendyk Email: rbinnendyk@townofpenhold.ca

MLA & Constituency

Honourable Devin Dreeshen, Innisfail-Sylvan Lake

The Municipal Profiles are a compilation of statistical, financial, and other information about municipalities in the Province of Alberta. The information is based on reports submitted and data made available to Alberta Municipal Affairs as of today. The Ministry is not responsible for the accuracy of the information. Users are encouraged to verify the accuracy of the information contained in the Municipal Profiles before relying on it

Municipal Code: 0248

PO Box 10 Penhold, AB T0M 1R0 **Phone:** 403-886-4567 **Fax:** 403-886-4039



Statistics Profile Created on 6/27/2025 12:51:01PM

Town of Penhold

Municipal Code:0248

Membership in regional services commissions

Central Alberta Regional Waste Management Commission

South Red Deer Regional Wastewater Commission

| | <u>2021</u> | <u>2020</u> | <u>2019</u> | <u>2018</u> | <u>2017</u> |
|--|-------------|-------------|-------------|-------------|-------------|
| Population | | | 3,563 | 3,277 | 3,277 |
| Total Full-Time Municipal Positions | 24 | 24 | 24 | 24 | 24 |
| Total Area of Municipality (Hectares) | 1,104.0 | 1,104.0 | 1,104.0 | 800.9 | 800.9 |
| Number of Hamlets (Specialized Municipalities & Municipal Districts Only) | | | | | |
| Length of all Open Roads Maintained (Kilometers) | 27.30 | 27.30 | 27.30 | 27.15 | 27.15 |
| Water Mains Length (Kilometers) | 23.81 | 23.81 | 23.81 | 23.29 | 23.29 |
| Wastewater Mains Length (Kilometers) | 23.41 | 23.41 | 23.41 | 23.26 | 23.26 |
| Storm Drainage Mains Length (Kilometers) | 11.51 | 11.51 | 11.51 | 11.36 | 11.36 |
| Number of Residences (Summer Villages Only) | | | | | |
| Number of Dwelling Units | 1,510 | 1,510 | 1,496 | 1,496 | 1,472 |

herta

Created on 6/27/2025 12:52:53PM

Town of Penhold

<u>2021</u> 2020 <u>2019</u> Assets \$7,698,043 \$5,960,901 \$5,884,542 Cash and Temporary Investments Taxes & Grants in Place of Taxes Receivable Current 307,469 311,864 299.558 144,215 Arrears 123,282 49,812 0 0 0 Allowance 0 0 **Receivable From Other Governments** 662,061 0 0 Loans Receivable 0 Trade and Other Receivables 333,363 282,616 331,537 **Debt Charges Recoverable** 0 0 0 Inventories Held for Resale Land 0 0 0 Other 0 0 0 0 0 0 Long Term Investments 0 0 0 Other Current Assets 0 0 0 Other Long Term Assets **Total Financial Assets** \$7,361,657 \$8,462,157 \$6,565,449 Liabilities \$0 \$0 \$0 **Temporary Loans Payable** Payable to Other Governments 0 0 0 623,187 845,729 710,360 Accounts Payable & Accrued Liabilities **Deposit Liabilities** 0 0 0 **Deferred Revenue** 1,342,360 1,167,781 2,118,955 Long Term Debt 2,907,236 3,141,819 3,366,377 Other Current Liabilities 0 200,112 0 177,952 0 Other Long Term Liabilities 0 **Total Liabilities** \$5,355,441 \$6,195,692 \$5,050,735 \$3,411,422 \$2,006,216 \$369,757 Net Financial Assets (Net Debt) **Non-Financial Assets Tangible Capital Assets** \$48,895,889 \$49,475,957 \$48,893,566 Inventory for Consumption 0 0 0 4,459 Prepaid Expenses 7,703 9,877 **Total Non-Financial Assets** \$48,903,592 \$49,485,834 \$48,898,025 **Accumulated Surplus** \$51,492,050 \$49,267,782 \$52,315,014

The Municipal Profiles are a compilation of statistical, financial, and other information about municipalities in the Province of Alberta. The information is based on reports submitted and data made available to Alberta Municipal Affairs as of today. The Ministry is not responsible for the accuracy of the information. Users are encouraged to verify the accuracy of the information contained in the Municipal Profiles before relving on it

Municipal Code: 0248



Created on 6/27/2025 12:52:53PM

| Town of Penhold | | Μι | unicipal Code: 0248 |
|-----------------------------------|-------------|-------------|---------------------|
| | <u>2021</u> | <u>2020</u> | <u>2019</u> |
| Accumulated Surplus | | | |
| Unrestricted Surplus | 1,853,575 | 1,135,215 | 1,685,236 |
| Restricted Surplus | 4,472,786 | 4,022,697 | 2,055,357 |
| Equity in Tangible Capital Assets | 45,988,653 | 46,334,138 | 45,527,189 |

| | <u>2021</u> | <u>2020</u> | <u>2019</u> |
|------------------------|-------------|-------------|-------------|
| Debt Limit Information | | | |
| Debt limit | 12,097,968 | 11,988,974 | 12,307,644 |
| Actual debt | 2,907,236 | 3,141,819 | 3,366,377 |
| Debt servicing limit | 2,016,328 | 1,998,162 | 2,051,274 |
| Actual servicing | 343,770 | 343,770 | 453,632 |
| | | | |
| Education Taxes | 1,101,025 | 1,016,815 | 1,080,204 |

lberta Government

Property Tax Rates Profile

Created on 6/27/2025 12:53:44PM

Municipal Code:

Property Tax Rates (expressed in mills)

1berta Government

Assessment Profile

Created on 6/27/2025 12:54:59PM

| Town of Penhold | | | Municipal Code: 0248 |
|---|-----------------------------|----------------------------|----------------------|
| | <u>2024</u> | <u>2023</u> | <u>2022</u> |
| Equalized Assessment | | | |
| Residential | \$398,709,520 | \$370,780,080 | \$355,600,011 |
| Farmland | 396,840 | 396,840 | 401,860 |
| Non-residential | 33,336,612 | 28,917,694 | 27,481,668 |
| Non-residential linear | 7,275,330 | 6,833,150 | 6,599,510 |
| Non-residential railway | 0 | 0 | 0 |
| Non-res. co-generating M&E | 0 | 0 | 0 |
| Machinery and equipment | 2,747,720 | 2,586,100 | 2,528,180 |
| Total = | \$442,466,022 | \$409,513,864 | \$392,611,229 |
| Equalized municipal tax rates* | 0 | 0 | 0.0092 |
| • * The formula is to divide prior year's Municipal | Property Taxes by current y | year's Total Equalized Ass | sessment |
| Assessment Statistics | | | |
| Total assessment services cost | \$0 | \$0 | \$0 |
| Number of Asst. Complaints Heard by Assessment Review Board | 0 | 0 | 0 |

| Abe Govern | Man t | | Location and History Profile Created on 6/27/2025 12:47:32PM | | |
|---|--|--|---|---|--|
| Town of | f Pictur | e But | te | | Municipal Code: 02 |
| Location D | escriptio | n | View Location Map (url to the pdf location m | nap) | |
| Twp 11 | Rge 21 | Mer W4 | | Longitude 112°47' | Latitude 49°53' |
| | | | | | |
| Rural neigl | n bour: Le | thbridge | County | | |
| Incorporati | on Histor | ry | County nt Search (url to search results page of Anne | exation PDF's) | |
| Incorporati | on Histor | r y Docume | nt Search (url to search results page of Anne | exation PDF's) Effective Date: | January 01, 1960 |
| Incorporati Municipal E | on Histor Boundary Tow | r y Docume n | nt Search (url to search results page of Anne | | January 01, 1960 December 15, 1959 |
| Incorporati <u>Municipal E</u> <u>Status</u> : | on Histor Boundary Tow Orde | r y Docume n er in Cou | nt Search (url to search results page of Anne | Effective Date: | - |
| Incorporati <u>Municipal E</u> <u>Status</u> : <u>Authority</u> : | on Histor Boundary Tow Orde | r y Docume n er in Cou 31, 195 | nt Search (url to search results page of Anne uncil 1866/59 | Effective Date: | - |
| Incorporati <u>Municipal E</u> <u>Status</u> : <u>Authority</u> : <u>Gazette</u> : | on Histor Boundary Tow Orde | r y Docume n er in Cou 31, 195 ned as t | nt Search (url to search results page of Anne uncil 1866/59 9, p. 2225 he Town of Picture Butte. | Effective Date: | - |
| Incorporati <u>Municipal E</u> <u>Status</u> : <u>Authority</u> : <u>Gazette</u> : <u>Comments</u> | on Histor Boundary Tow Ord Dec g: Forr Villa | r y Docume n er in Cou 31, 195 ned as t | nt Search (url to search results page of Anne uncil 1866/59 9, p. 2225 he Town of Picture Butte. | Effective Date: Authority Date: | December 15, 1959 |
| Incorporati Municipal E Status: Authority: Gazette: Comments Status: | on Histor Boundary Tow Ord Dec :: Forr Villa Mini | ry Docume n er in Cou 31, 195 med as t ge sterial C | nt Search (url to search results page of Anne uncil 1866/59 9, p. 2225 he Town of Picture Butte. | Effective Date: Authority Date: Effective Date: | December 15, 1959 February 04, 1943 |

The Municipal Profiles are a compilation of statistical, financial, and other information about municipalities in the Province of Alberta. The information is based on reports submitted and data made available to Alberta Municipal Affairs as of today. The Ministry is not responsible for the accuracy of the information. Users are encouraged to verify the accuracy of the information contained in the Municipal Profiles before relving on it



Contacts Profile

Created on 6/27/2025 12:49:26PM

Town of Picture Butte

Web Site: <u>www.picturebutte.ca</u> Email: info@picturebutte.ca

Hours of Operation:

8:00am-4:00pm Mon-Fri

Mayor

Catherine Moore Email: cmoore@picturebutte.ca

Councillors

Teresa Feist Henry de Kok Crystal Mary Ann Neels

Cynthia Papworth

Chief Administrative Officer

Keith Davis Email: keith@picturebutte.ca

MLA & Constituency

Honourable Joseph Schow, Cardston-Siksika

The Municipal Profiles are a compilation of statistical, financial, and other information about municipalities in the Province of Alberta. The information is based on reports submitted and data made available to Alberta Municipal Affairs as of today. The Ministry is not responsible for the accuracy of the information. Users are encouraged to verify the accuracy of the information contained in the Municipal Profiles before relying on it

Municipal Code: 0249

PO Box 670 Picture Butte, AB T0K 1V0 Phone: 403-732-4555 Fax: 403-732-4334



Statistics Profile Created on 6/27/2025 12:51:02PM

Town of Picture Butte

Municipal Code:0249

Membership in regional services commissions

Lethbridge Regional Waste Management Services Commission

Oldman River Regional Services Commission

| | <u>2021</u> | <u>2020</u> | <u>2019</u> | <u>2018</u> | <u>2017</u> |
|--|-------------|-------------|-------------|-------------|-------------|
| Population | | | 1,810 | 1,810 | 1,810 |
| Total Full-Time Municipal Positions | 15 | 14 | 14 | 13 | 13 |
| Total Area of Municipality (Hectares) | 293.0 | 293.0 | 273.0 | 270.7 | 270.7 |
| Number of Hamlets (Specialized Municipalities & Municipal Districts Only) | | | | | |
| Length of all Open Roads Maintained (Kilometers) | 20.84 | 20.84 | 20.84 | 20.84 | 20.84 |
| Water Mains Length (Kilometers) | 22.42 | 22.42 | 22.42 | 22.42 | 22.42 |
| Wastewater Mains Length (Kilometers) | 15.40 | 15.40 | 15.40 | 15.40 | 15.40 |
| Storm Drainage Mains Length (Kilometers) | 8.99 | 8.99 | 8.99 | 8.99 | 8.99 |
| Number of Residences (Summer Villages Only) | | | | | |
| Number of Dwelling Units | 712 | 710 | 708 | 708 | 684 |



Created on 6/27/2025 12:52:53PM

Town of Picture Butte

Municipal Code: 0249

| Accesto | <u>2021</u> | <u>2020</u> | <u>2019</u> |
|---|--------------|--------------|--------------|
| Assets | ¢5 116 215 | ¢4 417 740 | ¢4 692 240 |
| Cash and Temporary Investments Taxes & Grants in Place of Taxes Receivable | \$5,116,315 | \$4,417,740 | \$4,683,249 |
| | 40.040 | 44 604 | 10.016 |
| Current | 43,313 | 44,694 | 42,916 |
| Arrears | 27,814 | 14,865 | 8,478 |
| Allowance Receivable From Other Governments | 0 | 0 | 0 |
| | 0 | 0 | 70,545 |
| Loans Receivable | 0 | 0 | 0 |
| Trade and Other Receivables | 264,482 | 207,481 | 195,567 |
| Debt Charges Recoverable | 0 | 0 | 0 |
| Inventories Held for Resale | 000 000 | 0 | 740.050 |
| Land | 682,069 | 0 | 743,053 |
| Other | 0 | 743,053 | 0 |
| Long Term Investments | 0 | 0 | 0 |
| Other Current Assets | 0 | 0 | 0 |
| Other Long Term Assets | 0 | 0 | 0 |
| Total Financial Assets | \$6,133,993 | \$5,427,833 | \$5,743,808 |
| Temporary Loans Payable | \$0 | \$0 | \$0 |
| Payable to Other Governments | 0 | 0 | 0 |
| Accounts Payable & Accrued Liabilities | 364,116 | 262,942 | 343,447 |
| Deposit Liabilities | 10,500 | 6,000 | 14,000 |
| Deferred Revenue | 407,548 | 196,600 | 139,765 |
| Long Term Debt | 885,048 | 1,072,236 | 1,280,602 |
| Other Current Liabilities | 0 | 0 | 0 |
| Other Long Term Liabilities | 0 | 0 | 0 |
| Total Liabilities | \$1,667,212 | \$1,537,778 | \$1,777,814 |
| Net Financial Assets (Net Debt) | \$4,466,781 | \$3,890,055 | \$3,965,994 |
| Non-Financial Assets | | | |
| Tangible Capital Assets | \$25,879,063 | \$25,602,930 | \$25,856,875 |
| Inventory for Consumption | 16,657 | 26,954 | 21,302 |
| Prepaid Expenses | 10,084 | 13,961 | 15,392 |
| Total Non-Financial Assets | \$25,905,804 | \$25,643,845 | \$25,893,569 |
| Accumulated Surplus | \$30,372,585 | \$29,533,900 | \$29,859,563 |



Created on 6/27/2025 12:52:53PM

| Town of Picture Butte | n of Picture Butte Municipal Code: 0249 | | |
|-----------------------------------|---|-------------|-------------|
| Accumulated Surplus | <u>2021</u> | <u>2020</u> | <u>2019</u> |
| Unrestricted Surplus | 2,060,042 | 2,190,941 | 2,310,335 |
| Restricted Surplus | 3,318,528 | 2,812,265 | 2,972,955 |
| Equity in Tangible Capital Assets | 24,994,015 | 24,530,694 | 24,576,273 |

| | <u>2021</u> | <u>2020</u> | <u>2019</u> |
|------------------------|-------------|-------------|-------------|
| Debt Limit Information | | | |
| Debt limit | 6,901,737 | 5,856,530 | 8,044,451 |
| Actual debt | 885,048 | 1,072,236 | 1,280,602 |
| Debt servicing limit | 1,150,290 | 976,089 | 1,340,742 |
| Actual servicing | 223,781 | 225,251 | 226,721 |
| | | | |
| Education Taxes | 521,125 | 498,197 | 492,942 |

lberta Government

Property Tax Rates Profile

Created on 6/27/2025 12:53:44PM

Municipal Code:

Property Tax Rates (expressed in mills)

Assessment Profile

1berta

Government

Created on 6/27/2025 12:55:00PM

| Town of Picture Butte | | | Municipal Code: 0249 |
|---|---------------------------|----------------------------|----------------------|
| | <u>2024</u> | <u>2023</u> | <u>2022</u> |
| Equalized Assessment | | | |
| Residential | \$184,361,454 | \$163,957,432 | \$154,538,446 |
| Farmland | 69,290 | 69,290 | 69,290 |
| Non-residential | 37,879,748 | 34,258,950 | 31,761,544 |
| Non-residential linear | 2,345,710 | 2,212,980 | 2,172,990 |
| Non-residential railway | 0 | 0 | 0 |
| Non-res. co-generating M&E | 0 | 0 | 0 |
| Machinery and equipment | 1,816,610 | 1,761,350 | 1,792,060 |
| Total = | \$226,472,812 | \$202,260,002 | \$190,334,330 |
| Equalized municipal tax rates* | 0 | 0 | 0.0075 |
| * The formula is to divide prior year's Municipal | Property Taxes by current | year's Total Equalized Ass | sessment |
| Assessment Statistics | | | |
| Total assessment services cost | \$0 | \$0 | \$0 |
| Number of Asst. Complaints Heard by Assessment Review Board | 0 | 0 | 0 |

| Govern | nment | | eated on 6/27/2025 12:47:32PI | | |
|---|--|---|--|---|---------------------------------|
| Town o | f Pinch | er Creel | K | | Municipal Code: 02 |
| Location D | escriptio | n <u>Vi</u> | ew Location Map (url to the pdf loo | cation map) | |
| Twp 6 | R<u>g</u>e 30 | Mer W4 | | Longitude 113°57' | Latitude 49°29' |
| | | • | rict of Pincher Creek No. 9 | | |
| ncorporati Municipal E | ion Histor Boundary | y Document S | rict of Pincher Creek No. 9 Search (url to search results page | | May 12, 1906 |
| Incorporati Municipal E <u>Status</u> : | i on Histor Boundary Tow | y Document S | Search (url to search results page | Effective Date: | May 12, 1906 May 09, 1906 |
| Incorporati <u>Municipal E</u> <u>Status</u> : <u>Authority</u> : | i on Histor Boundary Tow Orde | y Document S n er in Counci | Search (url to search results page | | May 12, 1906 May 09, 1906 |
| Incorporati <u>Municipal E</u> <u>Status</u> : <u>Authority</u> : <u>Gazette</u> : | ion Histor Boundary Tow Orde May | y Document S n er in Counci 31, 1906, p | Search (url to search results page | Effective Date: | • |
| Incorporati <u>Municipal E</u> <u>Status</u> : <u>Authority</u> : <u>Gazette</u> : <u>Comments</u> | ion Histor Boundary Tow Orde May | y Document S n er in Counci 31, 1906, p sted as the ⊺ | Search (url to search results page I 304/06 5. 11 | Effective Date: | • |
| Incorporati | ion Histor Boundary Tow Orde May <u>s</u> : Erec Villa | y Document S n er in Counci 31, 1906, p ted as the T ge | Search (url to search results page I 304/06 5. 11 | Effective Date: Authority Date: | May 09, 1906 |
| Incorporati Municipal E Status: Authority: Gazette: Comments Status: | ion Histor Boundary Tow Orde May <u>s</u> : Erec Villa Proc | y Document S n er in Counci 31, 1906, p ted as the T ge | Search (url to search results page I 304/06 5. 11 Fown of Pincher Creek. rder in Council 387 | Effective Date: Authority Date: Effective Date: | May 09, 1906 August 18, 1898 |



Contacts Profile

Created on 6/27/2025 12:49:27PM

Town of Pincher Creek

Web Site: www.pinchercreek.ca Email: reception@pinchercreek.ca

Hours of Operation:

8:00am-4:00pm Mon-Fri

Mavor

Don Anderberg Email: reception@pinchercreek.ca

Councillors

Mark Barber Sahra Nodge Garry R. Cleland Wayne Oliver

David Arthur Green Brian Wright

Chief Administrative Officer

Konrad Dunbar Email: cao@pinchercreek.ca

MLA & Constituency

Chelsae Petrovic, Livingstone-Macleod

The Municipal Profiles are a compilation of statistical, financial, and other information about municipalities in the Province of Alberta . The information is based on reports submitted and data made available to Alberta Municipal Affairs as of today. The Ministry is not responsible for the accuracy of the information. Users are encouraged to verify the accuracy of the information contained in the Municipal Profiles before relvina on it

Municipal Code: 0250

PO Box 159 Pincher Creek, AB T0K 1W0 Phone: 403-627-3156 Fax: 403-627-4784



Statistics Profile Created on 6/27/2025 12:51:02PM

Town of Pincher Creek

Municipal Code:0250

Membership in regional services commissions

Oldman River Regional Services Commission

Pincher Creek Emergency Services Commission

| | <u>2021</u> | <u>2020</u> | <u>2019</u> | <u>2018</u> | <u>2017</u> |
|--|-------------|-------------|-------------|-------------|-------------|
| Population | | | 3,642 | 3,642 | 3,642 |
| Total Full-Time Municipal Positions | 38 | 38 | 35 | 35 | 33 |
| Total Area of Municipality (Hectares) | 1,006.0 | 1,006.0 | 1,006.0 | 1,008.7 | 1,008.7 |
| Number of Hamlets (Specialized Municipalities & Municipal Districts Only) | | | | | |
| Length of all Open Roads Maintained (Kilometers) | 48.41 | 48.41 | 48.41 | 48.41 | 48.41 |
| Water Mains Length (Kilometers) | 44.86 | 42.16 | 42.16 | 45.18 | 44.26 |
| Wastewater Mains Length (Kilometers) | 37.80 | 37.80 | 37.80 | 37.31 | 37.31 |
| Storm Drainage Mains Length (Kilometers) | 14.15 | 14.15 | 14.15 | 15.22 | 14.39 |
| Number of Residences (Summer Villages Only) | | | | | |
| Number of Dwelling Units | 1,803 | 1,801 | 1,797 | 1,795 | 1,745 |



Created on 6/27/2025 12:52:54PM

Town of Pincher Creek

Municipal Code: 0250

| Acceta | <u>2021</u> | <u>2020</u> | <u>2019</u> |
|---|--------------|--------------|--------------|
| Assets | \$6,171,502 | \$2,120,958 | \$1,316,697 |
| Cash and Temporary Investments Taxes & Grants in Place of Taxes Receivable | φ0,171,30Z | φ2,120,950 | ψ1,510,097 |
| Current | 184,367 | 330,227 | 183,506 |
| Arrears | 49,775 | 0 | 68,947 |
| Allowance | 43,779 | 0 | 00,00 |
| Receivable From Other Governments | 0 | 0 | 610,438 |
| Loans Receivable | 0 | 0 | 0 |
| Trade and Other Receivables | 1,672,239 | 2,561,032 | 1,663,396 |
| Debt Charges Recoverable | 0 | _, | 0 |
| Inventories Held for Resale | - | - | - |
| Land | 401,816 | 401,816 | 407,853 |
| Other | 0 | 0 | 0 |
| Long Term Investments | 6,753,774 | 7,371,902 | 7,476,688 |
| Other Current Assets | 0 | 0 | 0 |
| Other Long Term Assets | 0 | 0 | 0 |
| Total Financial Assets | \$15,233,473 | \$12,785,935 | \$11,727,525 |
| Liabilities - | | | |
| Temporary Loans Payable | \$0 | \$0 | \$0 |
| Payable to Other Governments | 0 | 0 | 0 |
| Accounts Payable & Accrued Liabilities | 2,238,197 | 1,078,764 | 1,320,990 |
| Deposit Liabilities | 115,631 | 88,984 | 80,586 |
| Deferred Revenue | 2,319,722 | 1,314,499 | 952,789 |
| Long Term Debt | 3,695,483 | 3,890,035 | 2,022,086 |
| Other Current Liabilities | 0 | 0 | 0 |
| Other Long Term Liabilities | 0 | 0 | 0 |
| Total Liabilities | \$8,369,033 | \$6,372,282 | \$4,376,451 |
| Net Financial Assets (Net Debt) | \$6,864,440 | \$6,413,653 | \$7,351,074 |
| Non-Financial Assets | | | |
| Tangible Capital Assets | \$49,099,191 | \$47,565,597 | \$45,315,881 |
| Inventory for Consumption | 279,690 | 290,260 | 328,674 |
| Prepaid Expenses | 117,869 | 115,552 | 135,540 |
| Total Non-Financial Assets | \$49,496,750 | \$47,971,409 | \$45,780,095 |
| Accumulated Surplus | \$56,361,190 | \$54,385,062 | \$53,131,169 |



Created on 6/27/2025 12:52:54PM

| Town of Pincher Creek | | М | unicipal Code: 0250 |
|-----------------------------------|-------------|-------------|---------------------|
| Accumulated Surplus | <u>2021</u> | <u>2020</u> | <u>2019</u> |
| Unrestricted Surplus | 839,745 | 856,275 | 757,221 |
| Restricted Surplus | 10,117,737 | 9,853,225 | 9,080,153 |
| Equity in Tangible Capital Assets | 45,403,708 | 43,675,562 | 43,293,795 |

| | <u>2021</u> | <u>2020</u> | <u>2019</u> |
|------------------------|-------------|-------------|-------------|
| Debt Limit Information | | | |
| Debt limit | 15,780,651 | 15,273,488 | 14,621,283 |
| Actual debt | 3,695,483 | 3,890,035 | 2,022,086 |
| Debt servicing limit | 2,630,109 | 2,545,581 | 2,436,881 |
| Actual servicing | 2,132,202 | 2,202,200 | 215,535 |
| | | | |
| Education Taxes | 1,301,493 | 1,299,162 | 1,222,894 |


lberta Government

Property Tax Rates Profile

Created on 6/27/2025 12:53:44PM

Municipal Code:

Property Tax Rates (expressed in mills)



Government

Created on 6/27/2025 12:55:00PM

| Town of Pincher Creek | | | Municipal Code: 0250 |
|---|---------------------------|----------------------------|----------------------|
| | <u>2024</u> | <u>2023</u> | <u>2022</u> |
| Equalized Assessment | | | |
| Residential | \$379,981,902 | \$346,196,075 | \$346,508,202 |
| Farmland | 203,400 | 203,400 | 203,400 |
| Non-residential | 118,302,687 | 111,626,724 | 104,630,136 |
| Non-residential linear | 6,612,370 | 5,961,760 | 5,672,890 |
| Non-residential railway | 0 | 0 | 0 |
| Non-res. co-generating M&E | 0 | 0 | 0 |
| Machinery and equipment | 166,070 | 176,580 | 176,920 |
| Total = | \$505,266,429 | \$464,164,539 | \$457,191,548 |
| Equalized municipal tax rates* | 0 | 0 | 0.0103 |
| * The formula is to divide prior year's Municipal | Property Taxes by current | year's Total Equalized Ass | sessment |
| Assessment Statistics | | | |
| Total assessment services cost | \$0 | \$0 | \$0 |
| Number of Asst. Complaints Heard by Assessment Review Board | 0 | 0 | 0 |

| Gove | ernment | (| Created on 6/27/2025 12:47:32PM | | |
|---|---|--|--|-----------------------------------|--|
| Town | of Pono | ka | | | Municipal Code: 0; |
| Location | Descriptio | n | View Location Map (url to the pdf location map) | | |
| Twp | Rge | Mer | Lo | ngitude | Latitude |
| 43 | 25 | W4 | | 113°35' | 52°42' |
| ncorpora | ighbour: Po ation Histor | ry | · | PDF's) | |
| Incorpora Municipa | ation Histor | r y Documen | nt <u>Search</u> (url to search results page of Annexation) | , | Octobor 15, 100/ |
| Incorpora <u>Municipa</u> <u>Status</u> : | ation Histor I Boundary Tow | ry Documen 'n | nt <u>Search</u> (url to search results page of Annexation in Effective | ve Date: | |
| Incorpora <u>Municipa</u> <u>Status</u> : Authority | ation Histor I Boundary Tow <u>y</u> : Ord | ry <u>Documen</u> m er in Cour | n <u>t Search</u> (url to search results page of Annexation in Effective ncil 498/04 <u>Author</u> | , | |
| Incorpora <u>Municipa</u> <u>Status</u> : <u>Authority</u> <u>Gazette</u> : | ation Histor I Boundary Tow <u>y</u> : Ord Oct | ry Documen 'n er in Cour 15, 1904, | n <u>t Search</u> (url to search results page of Annexation in Effective ncil 498/04 <u>Author</u> | ve Date: | |
| Incorpora <u>Municipa</u> <u>Status</u> : <u>Authority</u> <u>Gazette</u> : <u>Commen</u> | ation Histor I Boundary Tow <u>y</u> : Ord Oct | ry Documen n er in Cour 15, 1904, cted as th | n <mark>t Search</mark> (url to search results page of Annexation of Effective ncil 498/04 <u>Author</u> , p. 7 e Town of Ponoka. | ve Date: | October 10, 1904 |
| Incorpora | ation Histor I Boundary Tow Y: Ord Oct <u>nts</u> : Erea Villa | ry Documen n er in Cour 15, 1904, cted as th | n <u>t Search</u> (url to search results page of Annexation A Effectiv ncil 498/04 <u>Authori</u> , p. 7 e Town of Ponoka. <u>Effectiv</u> | <u>ve Date</u> : ity Date: | October 15, 1904 October 10, 1904 October 19, 1900 October 19, 1900 |
| Incorpora <u>Municipa</u> <u>Status</u> : <u>Authority</u> <u>Gazette</u> : <u>Commen</u> <u>Status</u> : | ation Histor I Boundary Tow y: Ord Oct <u>nts</u> : Erec Villa y: Ord Oct | ry Documen er in Cour 15, 1904, cted as th age er in Cour 31, 1900, | nt Search (url to search results page of Annexation of Effective ncil 498/04 <u>Author</u> , p. 7 e Town of Ponoka. <u>Effective</u> ncil 393/1900 <u>Author</u> | ve Date: ity Date: ve Date: | October 10, 190 October 19, 190 |

The Municipal Profiles are a compilation of statistical, financial, and other information about municipalities in the Province of Alberta. The information is based on reports submitted and data made available to Alberta Municipal Affairs as of today. The Ministry is not responsible for the accuracy of the information. Users are encouraged to verify the accuracy of the information contained in the Municipal Profiles before relving on it



Contacts Profile

Created on 6/27/2025 12:49:27PM

Town of Ponoka

Web Site: www.ponoka.ca

Email: town@ponoka.ca

Hours of Operation:

9:00am-4:30pm Mon-Fri

Mayor

Kevin Ferguson Email: kevin.ferguson@ponoka.ca

Councillors

Cal David Clayton B Nelson Carla L. Lloyd Teri Lynn Underhill Sandra Lyon Vacant

Chief Administrative Officer

Sandra Lund **Email:** sandra.lund@ponoka.ca

MLA & Constituency

Jennifer Johnson, Lacombe-Ponoka

The Municipal Profiles are a compilation of statistical, financial, and other information about municipalities in the Province of Alberta. The information is based on reports submitted and data made available to Alberta Municipal Affairs as of today. The Ministry is not responsible for the accuracy of the information. Users are encouraged to verify the accuracy of the information contained in the Municipal Profiles before relying on it

Municipal Code: 0254

#200, 5604 - 50th Street Ponoka, AB T4J 1G5 Phone: 403-783-4431 Fax: 403-783-6745



Statistics Profile

Created on 6/27/2025 12:51:02PM

Town of Ponoka

Municipal Code:0254

Membership in regional services commissions

North Red Deer River Water Services Commission

| | <u>2021</u> | <u>2020</u> | <u>2019</u> | <u>2018</u> | <u>2017</u> |
|--|-------------|-------------|-------------|-------------|-------------|
| Population | | | 7,229 | 7,229 | 7,229 |
| Total Full-Time Municipal Positions | 63 | 59 | 63 | 63 | 63 |
| Total Area of Municipality (Hectares) | 1,756.0 | 1,756.0 | 1,756.0 | 1,760.0 | 1,760.0 |
| Number of Hamlets (Specialized Municipalities & Municipal Districts Only) | | | | | |
| Length of all Open Roads Maintained (Kilometers) | 62.30 | 62.30 | 62.30 | 62.30 | 62.30 |
| Water Mains Length (Kilometers) | 74.10 | 74.10 | 74.10 | 74.10 | 74.10 |
| Wastewater Mains Length (Kilometers) | 65.00 | 65.00 | 65.00 | 65.00 | 65.00 |
| Storm Drainage Mains Length (Kilometers) | 31.60 | 31.60 | 31.60 | 31.60 | 31.60 |
| Number of Residences (Summer Villages Only) | | | | | |
| Number of Dwelling Units | 3,497 | 3,497 | 3,497 | 3,497 | 3,497 |

berta Government

Created on 6/27/2025 12:52:54PM

Town of Ponoka

| Assets | <u>2021</u> | <u>2020</u> | <u>2019</u> |
|---|--|--|---------------|
| Cash and Temporary Investments | \$11,734,481 | \$14,417,968 | \$11,907,033 |
| Taxes & Grants in Place of Taxes Receivable | <i>•••••••••••••••••••••••••••••••••••••</i> | <i>•••••••••••••••••••••••••••••••••••••</i> | <i> </i> |
| Current | 498,895 | 694,798 | 1,069,584 |
| Arrears | 46,806 | 50,789 | 105,275 |
| Allowance | (7,242) | (7,242) | (7,242) |
| Receivable From Other Governments | 0 | 0 | 0 |
| Loans Receivable | 0 | 0 | 0 |
| Trade and Other Receivables | 3,296,692 | 1,422,122 | 1,421,969 |
| Debt Charges Recoverable | 0 | 0 | 0 |
| Inventories Held for Resale | | | |
| Land | 885,652 | 885,652 | 816,276 |
| Other | 0 | 0 | 0 |
| Long Term Investments | 0 | 0 | 40 |
| Other Current Assets | 175,000 | 175,000 | 175,000 |
| Other Long Term Assets | 0 | 0 | 0 |
| Total Financial Assets | \$16,630,284 | \$17,639,087 | \$15,487,935 |
| Liabilities - | | | |
| Temporary Loans Payable | \$0 | \$0 | \$0 |
| Payable to Other Governments | 0 | 0 | 0 |
| Accounts Payable & Accrued Liabilities | 2,763,306 | 2,278,033 | 2,060,527 |
| Deposit Liabilities | 279,302 | 141,477 | 342,059 |
| Deferred Revenue | 2,741,972 | 3,564,139 | 2,999,597 |
| Long Term Debt | 14,080,177 | 14,612,386 | 15,118,732 |
| Other Current Liabilities | 0 | 0 | 0 |
| Other Long Term Liabilities | 0 | 0 | 0 |
| Total Liabilities | \$19,864,757 | \$20,596,035 | \$20,520,915 |
| Net Financial Assets (Net Debt) | \$(3,234,473) | \$(2,956,948) | \$(5,032,980) |
| Non-Financial Assets | | | |
| Tangible Capital Assets | \$67,791,108 | \$66,353,332 | \$67,255,028 |
| Inventory for Consumption | 481,758 | 390,759 | 488,209 |
| Prepaid Expenses | 126,045 | 211,836 | 110,194 |
| Total Non-Financial Assets | \$68,398,911 | \$66,955,927 | \$67,853,431 |
| Accumulated Surplus | \$65,164,438 | \$63,998,979 | \$62,820,451 |

The Municipal Profiles are a compilation of statistical, financial, and other information about municipalities in the Province of Alberta. The information is based on reports submitted and data made available to Alberta Municipal Affairs as of today. The Ministry is not responsible for the accuracy of the information. Users are encouraged to verify the accuracy of the information contained in the Municipal Profiles before reliving on it

Municipal Code: 0254



Created on 6/27/2025 12:52:54PM

| Town of Ponoka | | М | unicipal Code: 0254 |
|-----------------------------------|-------------|-------------|---------------------|
| | <u>2021</u> | <u>2020</u> | <u>2019</u> |
| Accumulated Surplus | | | |
| Unrestricted Surplus | 4,177,201 | 4,907,865 | 3,913,808 |
| Restricted Surplus | 7,276,306 | 7,350,168 | 6,770,347 |
| Equity in Tangible Capital Assets | 53,710,931 | 51,740,946 | 52,136,296 |

| | <u>2021</u> | <u>2020</u> | <u>2019</u> |
|------------------------|-------------|-------------|-------------|
| Debt Limit Information | | | |
| Debt limit | 28,888,625 | 27,576,930 | 27,128,460 |
| Actual debt | 14,080,177 | 14,612,386 | 15,118,732 |
| Debt servicing limit | 4,814,771 | 4,596,155 | 4,521,410 |
| Actual servicing | 1,142,762 | 1,264,150 | 1,264,180 |
| | | | |
| Education Taxes | 2,373,504 | 2,353,306 | 2,400,806 |

lberta Government

Property Tax Rates Profile

Created on 6/27/2025 12:53:45PM

Municipal Code:

Property Tax Rates (expressed in mills)

1berta Government

Assessment Profile

Created on 6/27/2025 12:55:00PM

| Town of Ponoka | | | Municipal Code: 0254 |
|---|-----------------------------|----------------------------|----------------------|
| | <u>2024</u> | <u>2023</u> | <u>2022</u> |
| Equalized Assessment | | | |
| Residential | \$693,730,498 | \$672,795,195 | \$657,572,521 |
| Farmland | 332,500 | 339,550 | 343,440 |
| Non-residential | 181,661,725 | 174,902,328 | 172,557,701 |
| Non-residential linear | 11,288,300 | 10,859,240 | 10,631,480 |
| Non-residential railway | 0 | 0 | 0 |
| Non-res. co-generating M&E | 0 | 0 | 0 |
| Machinery and equipment | 3,097,630 | 1,479,180 | 1,436,500 |
| Total = | \$890,110,653 | \$860,375,493 | \$842,541,642 |
| Equalized municipal tax rates* | 0 | 0 | 0.0081 |
| * The formula is to divide prior year's Municipal | Property Taxes by current y | vear's Total Equalized Ass | essment |
| Assessment Statistics | | | |
| Total assessment services cost | \$0 | \$0 | \$0 |
| Number of Asst. Complaints Heard by Assessment Review Board | 0 | 0 | 0 |

| Gove | erroment | | Location and History Profile Created on 6/27/2025 12:47:33PM | | | |
|---|---|---|---|--------------------------------|---|---------|
| Town | of Provo | ost | | | Municipal Co | ode: 02 |
| Location | Descriptio | n | View Location Map (url to the pdf location map) | | | |
| Twp | Rge | Mer | Longi | | Latitude | |
| 39 | 2 | W4 | 11 | 10°16' | 52°21' | |
| Incorpora | ation Histor | r y | istrict of Provost No. 52 | | | |
| Incorpora | ation Histor | r y | istrict of Provost No. 52 <u>t Search</u> (url to search results page of Annexation PD | 0F's) | | |
| Incorpora Municipal | ation Histor | r y Documen | | - | December 29, | 1952 |
| Incorpora Municipal <u>Status</u> : | ation Histor Boundary Tow | r y Documen | <u>t Search</u> (url to search results page of Annexation PD | Date: | December 29, 7 December 29, 7 | |
| Incorpora <u>Municipal</u> <u>Status</u> : <u>Authority</u> <u>Gazette</u> : | ation Histor Boundary Tow <u>(</u> : Proc Jan | r y Documen n clamation 15, 1953, | <u>t Search</u> (url to search results page of Annexation PD <u>Effective I</u> Order in Council 1888/52 p. 1 | Date: | , | |
| Incorpora <u>Municipal</u> <u>Status</u> : <u>Authority</u> <u>Gazette</u> : | ation Histor Boundary Tow <u>(</u> : Proc Jan | r y Documen n clamation 15, 1953, | <u>t Search</u> (url to search results page of Annexation PD <u>Effective I</u> Order in Council 1888/52 <u>Authority</u> | Date: | , | |
| Incorpora | ation Histor Boundary Tow <u>(</u> : Proc Jan | r y Documen n clamation 15, 1953, ned as th | <u>t Search</u> (url to search results page of Annexation PD <u>Effective I</u> Order in Council 1888/52 p. 1 | <u>Date</u> : <u>Date</u> : | , | 1952 |
| Incorpora <u>Municipal</u> <u>Status</u> : <u>Authority</u> <u>Gazette</u> : <u>Commen</u> | ation Histor I Boundary Tow <u>(</u> : Proc Jan t <u>s</u> : Forr Villa | r y Documen n clamation 15, 1953, ned as th | <u>t Search</u> (url to search results page of Annexation PD <u>Effective I</u> Order in Council 1888/52 p. 1 e Town of Provost. <u>Effective I</u> | Date: Date: Date: | December 29, | 1952 |
| Incorpora Municipal Status: Authority Gazette: Commen Status: | ation Histor Boundary Tow <u>(</u> : Prod Jan <u>(ts</u> : Forr Villa <u>(</u> : Ord | ry Documen n clamation 15, 1953, ned as th | t Search (url to search results page of Annexation PD Order in Council 1888/52 p. 1 e Town of Provost. meil 24/10 <u>Effective I</u> <u>Authority</u> | Date: Date: Date: | December 29, ² January 20, ² | 1952 |

The Municipal Profiles are a compilation of statistical, financial, and other information about municipalities in the Province of Alberta. The information is based on reports submitted and data made available to Alberta Municipal Affairs as of today. The Ministry is not responsible for the accuracy of the information. Users are encouraged to verify the accuracy of the information contained in the Municipal Profiles before relving on it



Contacts Profile

Created on 6/27/2025 12:49:27PM

Town of Provost

Municipal Code: 0257

Provost, AB T0B 3S0 Phone: 780-753-2261

Fax: 780-753-6889

PO Box 449

Web Site: <u>www.townofprovost.ca</u> Email: cao@townofprovost.ca

Hours of Operation: 8:30am-4:30pm Mon-Fri

Mayor Margaret (Peggy) McFadyen Email:

Councillors

Michael Angeltvedt Jeremy Rehman Dirk M.C. Brouwer Alvin Schultz Michael Hildebrandt Gillian White

Interim Chief Administrative Officer

Terena Tomlinson Email: financial@townofprovost.ca

MLA & Constituency

Honourable Nate Horner, Drumheller-Stettler



Statistics Profile Created on 6/27/2025 12:51:02PM

Town of Provost

Municipal Code:0257

Membership in regional services commissions

(None)

| | <u>2021</u> | <u>2020</u> | <u>2019</u> | <u>2018</u> | <u>2017</u> |
|--|-------------|-------------|-------------|-------------|-------------|
| Population | | | 1,998 | 1,998 | 1,998 |
| Total Full-Time Municipal Positions | 18 | 18 | 18 | 18 | 17 |
| Total Area of Municipality (Hectares) | 504.0 | 504.0 | 504.0 | 447.8 | 447.8 |
| Number of Hamlets (Specialized Municipalities & Municipal Districts Only) | | | | | |
| Length of all Open Roads Maintained (Kilometers) | 38.80 | 38.80 | 38.80 | 38.80 | 38.80 |
| Water Mains Length (Kilometers) | 25.16 | 25.16 | 25.16 | 25.16 | 25.16 |
| Wastewater Mains Length (Kilometers) | 23.18 | 23.18 | 23.18 | 23.18 | 23.18 |
| Storm Drainage Mains Length (Kilometers) | 8.73 | 8.73 | 8.73 | 8.73 | 8.73 |
| Number of Residences (Summer Villages Only) | | | | | |
| Number of Dwelling Units | 962 | 962 | 964 | 966 | 966 |

berta Government

Municipal Code: 0257

Created on 6/27/2025 12:52:54PM

Town of Provost

| Assets | <u>2021</u> | <u>2020</u> | <u>2019</u> |
|---|--------------|----------------------|--|
| Cash and Temporary Investments | \$9,434,158 | \$7,676,005 | \$7,670,016 |
| Taxes & Grants in Place of Taxes Receivable | ψ0,101,100 | <i>\\\\\\\\\\\\\</i> | <i>\(\\\\\\\\\\\\\\\\\\\\\\\\\\\\\\\\\\\</i> |
| Current | 146,064 | 160,293 | 220,697 |
| Arrears | 168,085 | 161,661 | 60,381 |
| Allowance | 0 | 0 | (12,322) |
| Receivable From Other Governments | 1,063,599 | 280,137 | 662,955 |
| Loans Receivable | 21,565 | 21,565 | 21,565 |
| Trade and Other Receivables | 411,748 | 207,352 | 189,713 |
| Debt Charges Recoverable | 0 | 0 | 0 |
| Inventories Held for Resale | | | |
| Land | 0 | 0 | 2,625,887 |
| Other | 0 | 0 | 0 |
| Long Term Investments | 0 | 0 | 0 |
| Other Current Assets | 0 | 0 | 0 |
| Other Long Term Assets | 20 | 20 | 20 |
| Total Financial Assets | \$11,245,239 | \$8,507,033 | \$11,438,912 |
| Liabilities – | * 0 | \$ 0 | * 0 |
| Temporary Loans Payable | \$0 | \$0 | \$0 |
| Payable to Other Governments | 48,676 | 47,226 | 38,278 |
| Accounts Payable & Accrued Liabilities | 603,191 | 347,369 | 871,792 |
| Deposit Liabilities | 104,458 | 106,064 | 104,048 |
| Deferred Revenue | 2,000,705 | 119,503 | 103,316 |
| Long Term Debt | 757,652 | 919,462 | 1,070,522 |
| Other Current Liabilities | 224,465 | 0 | 0 |
| Other Long Term Liabilities | 0 | 222,825 | 218,518 |
| Total Liabilities | \$3,739,147 | \$1,762,449 | \$2,406,474 |
| Net Financial Assets (Net Debt) | \$7,506,092 | \$6,744,584 | \$9,032,438 |
| Non-Financial Assets | | | |
| Tangible Capital Assets | \$33,993,949 | \$33,417,058 | \$32,934,001 |
| Inventory for Consumption | 18,971 | 10,028 | 14,017 |
| Prepaid Expenses | 16,800 | 17,640 | 6,880 |
| Total Non-Financial Assets | \$36,655,607 | \$36,070,613 | \$32,954,898 |
| Accumulated Surplus | \$44,161,699 | \$42,815,197 | \$41,987,336 |



Created on 6/27/2025 12:52:54PM

| Town of Provost | | Μι | unicipal Code: 0257 |
|-----------------------------------|-------------|-------------|---------------------|
| | <u>2021</u> | <u>2020</u> | <u>2019</u> |
| Accumulated Surplus | | | |
| Unrestricted Surplus | 2,987,231 | 3,830,344 | 3,581,250 |
| Restricted Surplus | 7,650,263 | 6,137,861 | 6,135,809 |
| Equity in Tangible Capital Assets | 33,524,205 | 32,846,992 | 32,270,277 |

| | <u>2021</u> | <u>2020</u> | <u>2019</u> |
|------------------------|-------------|-------------|-------------|
| Debt Limit Information | | | |
| Debt limit | 8,419,352 | 8,119,743 | 8,555,630 |
| Actual debt | 757,652 | 919,462 | 1,070,522 |
| Debt servicing limit | 1,403,225 | 1,353,291 | 1,425,938 |
| Actual servicing | 184,809 | 184,809 | 184,809 |
| | | | |
| Education Taxes | 668,547 | 671,450 | 686,301 |

lberta Government

Property Tax Rates Profile

Created on 6/27/2025 12:53:45PM

Municipal Code:

Property Tax Rates (expressed in mills)

1berta Government

Assessment Profile

Created on 6/27/2025 12:55:01PM

| Town of Provost | | | Municipal Code: 0257 |
|---|---------------|----------------------------|----------------------|
| | <u>2024</u> | <u>2023</u> | <u>2022</u> |
| Equalized Assessment | | | |
| Residential | \$142,188,946 | \$143,067,132 | \$142,868,621 |
| Farmland | 57,410 | 57,410 | 58,200 |
| Non-residential | 61,433,416 | 63,824,880 | 64,013,427 |
| Non-residential linear | 4,100,450 | 3,829,440 | 4,042,540 |
| Non-residential railway | 0 | 0 | 0 |
| Non-res. co-generating M&E | 0 | 0 | 0 |
| Machinery and equipment | 40,250 | 39,090 | 39,350 |
| Total = | \$207,820,472 | \$210,817,952 | \$211,022,138 |
| Equalized municipal tax rates* | 0 | 0 | 0.0119 |
| * The formula is to divide prior year's Municipal | | vear's Total Equalized Ass | essment |
| Assessment Statistics | | | |
| Total assessment services cost | \$0 | \$0 | \$0 |
| Number of Asst. Complaints Heard by Assessment Review Board | 0 | 0 | 0 |

| Gov | ernment | | Location and History Profile Created on 6/27/2025 12:47:33PM | |
|-------------------|-----------------|-----------|---|---|
| Town | of Raint | bow La | ake | Municipal Code: |
| Locatior | n Descriptio | 'n | View Location Map (url to the pdf location map) | |
| Twp 109 | Rge 9 | Mer W6 | Longi 11 | iitude Latitude 19°23' 58°30' |
| Incorpo | aighbour: M | ry | | |
| | | | ent <u>Search</u> (url to search results page of Annexation PD | |
| <u>Status</u> : | Tow | | Effective I | · · · |
| Authori | | | uncil 1606/66 <u>Authority</u> | <u>/ Date</u> : August 30, 196 |
| <u>Gazette</u> | _ : | | 6, p. 1649 as the New Town of Rainbow Lake. | |
| Comme | | | as the New Lowe at Dechaut Lake | |



Contacts Profile

Created on 6/27/2025 12:49:28PM

Town of Rainbow Lake

Web Site: <u>www.rainbowlake.ca</u> Email: admin@rainbowlake.ca

Hours of Operation:

7:40am-4:30pm Mon-Fri

Mayor

Michelle Farris Email: mfarris@rainbowlake.ca

Councillors

Koral D'Aoust Don Werner Julie Melville

Chris Mitchell

Interim Chief Administrative Officer

Mark Kastiro Email: mkastiro@rainbowlake.ca

MLA & Constituency

Honourable Dan Williams, Peace River

The Municipal Profiles are a compilation of statistical, financial, and other information about municipalities in the Province of Alberta. The information is based on reports submitted and data made available to Alberta Municipal Affairs as of today. The Ministry is not responsible for the accuracy of the information. Users are encouraged to verify the accuracy of the information contained in the Municipal Profiles before relying on it

Municipal Code: 0260

PO Box 149 Rainbow Lake, AB T0H 2Y0 **Phone:** 780-956-3934 **Fax:** 780-956-5613



Statistics Profile Created on 6/27/2025 12:51:03PM

Created off 6/27/2025 12.51.0

Town of Rainbow Lake

Municipal Code:0260

Membership in regional services commissions

Mackenzie Regional Waste Management Commission

| | <u>2021</u> | <u>2020</u> | <u>2019</u> | <u>2018</u> | <u>2017</u> |
|--|-------------|-------------|-------------|-------------|-------------|
| Population | | | 795 | 795 | 795 |
| Total Full-Time Municipal Positions | 10 | 10 | 12 | 13 | 13 |
| Total Area of Municipality (Hectares) | 1,116.0 | 1,116.0 | 1,116.0 | 1,100.0 | 1,100.0 |
| Number of Hamlets (Specialized Municipalities & Municipal Districts Only) | | | | | |
| Length of all Open Roads Maintained (Kilometers) | 19.90 | 19.90 | 19.90 | 19.90 | 19.90 |
| Water Mains Length (Kilometers) | 15.71 | 15.71 | 15.71 | 15.71 | 15.71 |
| Wastewater Mains Length (Kilometers) | 17.63 | 17.63 | 17.63 | 17.63 | 17.63 |
| Storm Drainage Mains Length (Kilometers) | | | | | |
| Number of Residences (Summer Villages Only) | | | | | |
| Number of Dwelling Units | 405 | 405 | 419 | 466 | 466 |



Created on 6/27/2025 12:52:54PM

Town of Rainbow Lake

<u>2021</u> 2020 <u>2019</u> Assets \$353,491 \$797,177 \$1,067,608 Cash and Temporary Investments Taxes & Grants in Place of Taxes Receivable 0 Current 0 187,226 238,095 280,418 Arrears 224,788 (226.018)(222, 360)(354.063)Allowance **Receivable From Other Governments** 0 0 0 0 0 0 Loans Receivable Trade and Other Receivables 696,142 304,983 433,130 **Debt Charges Recoverable** 0 0 0 Inventories Held for Resale Land 223,586 313,186 298,186 Other 0 0 0 3,031,311 3,790,692 4,211,762 Long Term Investments 0 0 0 Other Current Assets 0 0 0 Other Long Term Assets **Total Financial Assets** \$4,316,607 \$5,264,096 \$6,068,637 Liabilities \$0 \$0 \$0 **Temporary Loans Payable** Payable to Other Governments 0 0 0 364,073 358,062 321,611 Accounts Payable & Accrued Liabilities **Deposit Liabilities** 82,893 85,584 93,707 **Deferred Revenue** 0 123,655 705,412 Long Term Debt 825.957 983.083 1,133,153 Other Current Liabilities 0 0 0 0 0 0 Other Long Term Liabilities **Total Liabilities** \$1,550,384 \$2,253,883 \$1,272,923 \$3,043,684 \$3,713,712 \$3,814,754 Net Financial Assets (Net Debt) **Non-Financial Assets Tangible Capital Assets** \$33,627,176 \$33,474,502 \$32,766,667 Inventory for Consumption 12,796 12,796 12,796 Prepaid Expenses 141,012 148,602 129,279 **Total Non-Financial Assets** \$33,780,984 \$33,635,900 \$32,908,742 Accumulated Surplus \$36,824,668 \$37,349,612 \$36,723,496

The Municipal Profiles are a compilation of statistical, financial, and other information about municipalities in the Province of Alberta. The information is based on reports submitted and data made available to Alberta Municipal Affairs as of today. The Ministry is not responsible for the accuracy of the information. Users are encouraged to verify the accuracy of the information contained in the Municipal Profiles before relving on it

Municipal Code: 0260



Created on 6/27/2025 12:52:54PM

| Town of Rainbow Lake | | M | unicipal Code: 0260 |
|-----------------------------------|-------------|-------------|---------------------|
| Accumulated Surplus | <u>2021</u> | <u>2020</u> | <u>2019</u> |
| Unrestricted Surplus | 167,959 | 752,703 | 943,959 |
| Restricted Surplus | 3,855,490 | 4,105,490 | 4,146,023 |
| Equity in Tangible Capital Assets | 32,801,219 | 32,491,419 | 31,633,514 |

| | <u>2021</u> | <u>2020</u> | <u>2019</u> |
|------------------------|-------------|-------------|-------------|
| Debt Limit Information | | | |
| Debt limit | 5,350,838 | 6,213,725 | 5,851,094 |
| Actual debt | 825,957 | 983,083 | 1,133,153 |
| Debt servicing limit | 891,806 | 1,035,620 | 975,182 |
| Actual servicing | 201,074 | 201,074 | 294,439 |
| | | | |
| Education Taxes | 160,612 | 208,082 | 248,025 |

lberta Government

Property Tax Rates Profile

Created on 6/27/2025 12:53:45PM

Municipal Code:

Property Tax Rates (expressed in mills)



1berta

Government

Created on 6/27/2025 12:55:01PM

| Town of Rainbow Lake | | | Municipal Code: 0260 |
|---|-----------------------------|--------------------------|----------------------|
| | <u>2024</u> | <u>2023</u> | <u>2022</u> |
| Equalized Assessment | | | |
| Residential | \$16,008,470 | \$18,121,174 | \$20,312,868 |
| Farmland | 0 | 0 | 0 |
| Non-residential | 11,009,103 | 11,754,837 | 12,339,645 |
| Non-residential linear | 2,117,040 | 1,986,460 | 1,959,230 |
| Non-residential railway | 0 | 0 | 0 |
| Non-res. co-generating M&E | 0 | 0 | 0 |
| Machinery and equipment | 0 | 0 | 0 |
| Total | \$29,134,613 | \$31,862,471 | \$34,611,743 |
| Equalized municipal tax rates* | 0 | 0 | 0.0133 |
| * The formula is to divide prior year's Municipal I | Property Taxes by current y | ear's Total Equalized As | sessment |
| Assessment Statistics | | | |
| Total assessment services cost | \$0 | \$0 | \$0 |
| Number of Asst. Complaints Heard by Assessment Review Board | 0 | 0 | 0 |

| Gove | erta | | Location and History Pro | | |
|---|---|--|---|--|--------------------------------|
| Town | of Raym | nond | | | Municipal Code: 02 |
| Location | Descriptio | n | View Location Map (url to the pdf | location map) | |
| Twp 6 | Rge 20 | Mer W4 | | Longitude 112°39' | Latitude 49°27' |
| ncorpora | ation Histo | ry | /arner No. 5 | e of Annevation PDE's) | |
| Incorpora Municipa | ation Histo | r y Documen | Varner No. 5 <u>t Search</u> (url to search results pag | | July 01, 1903 |
| Incorpora <u>Municipa</u> <u>Status</u> : | ation Histor Il Boundary Tow | ry Documen n | | e of Annexation PDF's) <u>Effective Date</u> : <u>Authority Date</u> : | July 01, 1903 June 20, 1903 |
| Incorpora <u>Municipa</u> <u>Status</u> : Authority | ation Histor Il Boundary Tow <u>y</u> : Prod | ry Documen n | <u>t Search</u> (url to search results pag Order in Council 234/03 | Effective Date: | • |
| Incorpora <u>Municipa</u> <u>Status</u> : <u>Authority</u> <u>Gazette</u> : | ation Histor Il Boundary Tow <u>y</u> : Prod Jul | ry <u>Documen</u> n clamation 15, 1903, | <u>t Search</u> (url to search results pag Order in Council 234/03 | Effective Date: | • |
| Incorpora | ation Histor Il Boundary Tow <u>y</u> : Prod Jul | Documen n clamation 15, 1903, cted as the | <u>t Search</u> (url to search results pag Order in Council 234/03 p. 4 | Effective Date: | • |
| Incorpora <u>Municipa</u> <u>Status</u> : <u>Authority</u> <u>Gazette</u> : <u>Commen</u> | ation Histor Il Boundary Tow y: Prov Jul <u>tts</u> : Erec Villa | r y Documen n clamation 15, 1903, cted as the | <u>t Search</u> (url to search results pag Order in Council 234/03 p. 4 | Effective Date: Authority Date: | June 20, 1903 |
| Incorpora <u>Municipa</u> <u>Status</u> : <u>Authority</u> <u>Gazette</u> : <u>Commen</u> <u>Status</u> : | ation Histor Il Boundary Tow y: Prod Jul <u>tts</u> : Ered Villa y: Ord Jul | ry Documen clamation 15, 1903, cted as the age er in Cour 15, 1902, | <u>t Search</u> <i>(url to search results pag</i> Order in Council 234/03 p. 4 e Town of Raymond. ncil 151/02 | Effective Date: Authority Date: Effective Date: | June 20, 1903 May 30, 1902 |

The Municipal Profiles are a compilation of statistical, financial, and other information about municipalities in the Province of Alberta. The information is based on reports submitted and data made available to Alberta Municipal Affairs as of today. The Ministry is not responsible for the accuracy of the information. Users are encouraged to verify the accuracy of the information contained in the Municipal Profiles before relving on it



Contacts Profile

Created on 6/27/2025 12:49:28PM

Town of Raymond

Web Site: www.raymond.ca

Email: contact@raymond.ca

Hours of Operation:

8:30am-12:00pm, 1:00pm-4:30pm Mon-Fri

Mayor

Jim Depew Email: depew@raymond.ca

Councillors

Bryce Coppieters Kathleen Kindt

Matthew Evans Neil Sieben

Kelly Jensen Allen Tollestrup

Chief Administrative Officer

Kurtis Pratt Email: kurtispratt@raymond.ca

MLA & Constituency

Honourable Grant Hunter, Taber-Warner

The Municipal Profiles are a compilation of statistical, financial, and other information about municipalities in the Province of Alberta . The information is based on reports submitted and data made available to Alberta Municipal Affairs as of today. The Ministry is not responsible for the accuracy of the information. Users are encouraged to verify the accuracy of the information contained in the Municipal Profiles before relvina on it 1

Municipal Code: 0261

PO Box 629 Raymond, AB T0K 2S0 Phone: 403-752-3322 Fax: 403-752-4379



Statistics Profile Created on 6/27/2025 12:51:03PM

Town of Raymond

Municipal Code:0261

Membership in regional services commissions

Chief Mountain Regional Solid Waste Services Commission

Oldman River Regional Services Commission

Ridge Regional Public Safety Services Commission

Ridge Water Services Commission

| | <u>2021</u> | <u>2020</u> | <u>2019</u> | <u>2018</u> | <u>2017</u> |
|--|-------------|-------------|-------------|-------------|-------------|
| Population | | | 4,241 | 4,252 | 4,037 |
| Total Full-Time Municipal Positions | 25 | 27 | 28 | 32 | 32 |
| Total Area of Municipality (Hectares) | 751.0 | 751.0 | 751.0 | 653.7 | 653.7 |
| Number of Hamlets (Specialized Municipalities & Municipal Districts Only) | | | | | |
| Length of all Open Roads Maintained (Kilometers) | 54.70 | 54.70 | 54.70 | 54.70 | 54.70 |
| Water Mains Length (Kilometers) | 142.50 | 142.50 | 142.50 | 142.50 | 142.50 |
| Wastewater Mains Length (Kilometers) | 35.50 | 35.50 | 35.50 | 35.50 | 35.50 |
| Storm Drainage Mains Length (Kilometers) | 13.60 | 13.60 | 13.60 | 13.60 | 13.60 |
| Number of Residences (Summer Villages Only) | | | | | |
| Number of Dwelling Units | 1,440 | 1,425 | 1,410 | 1,409 | 1,409 |

lberta Government

Municipal Code: 0261

Created on 6/27/2025 12:52:55PM

Town of Raymond

| | <u>2021</u> | <u>2020</u> | <u>2019</u> |
|---|---------------|---------------|---------------|
| Assets | | | |
| Cash and Temporary Investments | \$1,664,703 | \$1,262,852 | \$347,795 |
| Taxes & Grants in Place of Taxes Receivable | | | |
| Current | 279,108 | 235,965 | 277,907 |
| Arrears | 90,587 | 159,148 | 143,005 |
| Allowance | 0 | 0 | 0 |
| Receivable From Other Governments | 0 | 148,896 | 683,252 |
| Loans Receivable | 0 | 0 | 0 |
| Trade and Other Receivables | 839,837 | 324,760 | 998,913 |
| Debt Charges Recoverable | 0 | 0 | 0 |
| Inventories Held for Resale | | | |
| Land | 106,385 | 106,385 | 109,226 |
| Other | 0 | 0 | 0 |
| Long Term Investments | 0 | 0 | 0 |
| Other Current Assets | 522,585 | 0 | 0 |
| Other Long Term Assets | 0 | 0 | 0 |
| Total Financial Assets — | \$3,503,205 | \$2,238,006 | \$2,560,098 |
| | ¢0 | ¢ 0 | ¢O |
| Temporary Loans Payable | \$0 | \$0 | \$0 |
| Payable to Other Governments | 0 | 0 | 0 |
| Accounts Payable & Accrued Liabilities | 843,615 | 672,596 | 1,033,103 |
| Deposit Liabilities | 0 | 0 | 0 |
| Deferred Revenue | 2,108,274 | 642,676 | 0 |
| Long Term Debt | 8,396,861 | 9,013,565 | 10,040,810 |
| Other Current Liabilities | 0 | 0 | 0 |
| Other Long Term Liabilities | 0 | 0 | 0 |
| Total Liabilities | \$11,348,750 | \$10,328,837 | \$11,073,913 |
| Net Financial Assets (Net Debt) | \$(7,845,545) | \$(8,090,831) | \$(8,513,815) |
| Non-Financial Assets | | | |
| Tangible Capital Assets | \$33,445,383 | \$33,480,206 | \$33,135,720 |
| Inventory for Consumption | 90,112 | 38,182 | 28,380 |
| Prepaid Expenses | 0 | 0 | 0 |
| Total Non-Financial Assets | \$33,535,495 | \$33,518,388 | \$33,164,100 |
| Accumulated Surplus | \$25,689,950 | \$25,427,557 | \$24,650,285 |



Created on 6/27/2025 12:52:55PM

| Town of Raymond | | Μι | unicipal Code: 0261 |
|-----------------------------------|-------------|-------------|---------------------|
| Accumulated Surplus | <u>2021</u> | <u>2020</u> | <u>2019</u> |
| Unrestricted Surplus | 256,506 | 506,572 | 1,103,577 |
| Restricted Surplus | 384,916 | 454,344 | 451,798 |
| Equity in Tangible Capital Assets | 25,048,528 | 24,466,641 | 23,094,910 |

| | <u>2021</u> | <u>2020</u> | <u>2019</u> |
|------------------------|-------------|-------------|-------------|
| Debt Limit Information | | | |
| Debt limit | 12,538,170 | 11,887,140 | 11,603,745 |
| Actual debt | 8,396,861 | 9,013,565 | 10,040,810 |
| Debt servicing limit | 2,089,695 | 1,981,190 | 1,933,958 |
| Actual servicing | 914,177 | 906,535 | 1,210,321 |
| | | | |
| Education Taxes | 920,024 | 891,529 | 830,967 |

lberta Government

Property Tax Rates Profile

Created on 6/27/2025 12:53:45PM

Municipal Code:

Property Tax Rates (expressed in mills)



Government

Created on 6/27/2025 12:55:01PM

| Town of Raymond | | | Municipal Code: 0261 |
|---|---------------------------|----------------------------|----------------------|
| | <u>2024</u> | <u>2023</u> | <u>2022</u> |
| Equalized Assessment | | | |
| Residential | \$387,727,779 | \$351,532,953 | \$323,919,940 |
| Farmland | 122,110 | 125,430 | 125,430 |
| Non-residential | 23,812,617 | 21,736,756 | 19,968,729 |
| Non-residential linear | 4,909,420 | 3,868,410 | 3,763,750 |
| Non-residential railway | 0 | 0 | 0 |
| Non-res. co-generating M&E | 0 | 0 | 0 |
| Machinery and equipment | 70,660 | 365,050 | 367,170 |
| Total _ | \$416,642,586 | \$377,628,599 | \$348,145,019 |
| Equalized municipal tax rates* | 0 | 0 | 0.0090 |
| * The formula is to divide prior year's Municipal | Property Taxes by current | year's Total Equalized Ass | sessment |
| Assessment Statistics | | | |
| Total assessment services cost | \$0 | \$0 | \$0 |
| Number of Asst. Complaints Heard by Assessment Review Board | 0 | 0 | 0 |

| Albe Gover | ente | | Location and History Pro Created on 6/27/2025 12:47:34 | | |
|--|--|---|--|---|-------------------------------------|
| Town c | of Redcl | iff | | | Municipal Code: 02 |
| Location [| Descriptio | า | View Location Map (url to the pdf l | ocation map) | |
| Twp | Rge | Mer | | Longitude | Latitude |
| 13 | 6 | W4 | | 110°47' | 50°5' |
| Incorpora | ghbour: Cy tion Histor | у У | | | |
| Incorpora Municipal | tion Histor Boundary | ' y Docume | ounty <u>nt Search</u> (url to search results pag | | |
| Incorpora Municipal <u>Status</u> : | tion Histor Boundary Tow | r y Docume | nt Search (url to search results pag | Effective Date: | August 05, 1912 |
| Incorpora <u>Municipal</u> <u>Status</u> : <u>Authority</u> | tion Histor Boundary Tow : Orde | r y Docume n er in Cou | nt Search (url to search results pag uncil 781/12 | | August 05, 1912 August 19, 1912 |
| Incorpora <u>Municipal</u> <u>Status</u> : <u>Authority</u> <u>Gazette</u> : | tion Histor Boundary Tow : Orde Aug | r <u>y</u> Docume n er in Cou 31, 191: | nt <u>Search</u> (url to search results pag uncil 781/12 2, p. 515 | Effective Date: | • |
| Incorpora <u>Municipal</u> <u>Status</u> : <u>Authority</u> | tion Histor Boundary Tow : Orde Aug | r <u>y</u> Docume n er in Cou 31, 191: | nt Search (url to search results pag uncil 781/12 | Effective Date: | • |
| Incorpora <u>Municipal</u> <u>Status</u> : <u>Authority</u> <u>Gazette</u> : | tion Histor Boundary Tow : Orde Aug | r y Docume n er in Cou 31, 191: cted as th | nt <u>Search</u> (url to search results pag uncil 781/12 2, p. 515 | Effective Date: | • |
| Incorpora <u>Municipal</u> <u>Status</u> : <u>Authority</u> <u>Gazette</u> : <u>Comment</u> | tion Histor Boundary Tow : Orde Aug <u>ts</u> : Erec Villa | y Docume n er in Cou 31, 191: cted as ti | nt <u>Search</u> (url to search results pag uncil 781/12 2, p. 515 | Effective Date: Authority Date: | August 19, 1912 |
| Incorpora Municipal Status: Authority Gazette: Comment Status: | tion Histor Boundary Tow : Orde Aug <u>ss</u> : Erec Villa : Orde | Docume n er in Cou 31, 1912 cted as th ge er in Cou | nt <u>Search</u> (url to search results pag uncil 781/12 2, p. 515 he Town of Redcliff. | Effective Date: Authority Date: Effective Date: | August 19, 1912 October 29, 1910 |

The Municipal Profiles are a compilation of statistical, financial, and other information about municipalities in the Province of Alberta. The information is based on reports submitted and data made available to Alberta Municipal Affairs as of today. The Ministry is not responsible for the accuracy of the information. Users are encouraged to verify the accuracy of the information contained in the Municipal Profiles before relving on it



Contacts Profile

Created on 6/27/2025 12:49:28PM

Town of Redcliff

Web Site: www.redcliff.ca

Email: redcliff@redcliff.ca

Hours of Operation:

Municipal Code: 0264

PO Box 40 Redcliff, AB T0J 2P0 Phone: 403-548-3618 Fax: 403-548-6623

Mayor Dwight Kilpatrick Email: mayor@redcliff.ca

8:00am-4:30pm Mon-Fri

Councillors

James Allen Larry Leipert Catherine Anne Crozier Matthew David St.Pierre Christopher Czember James Steinke

Municipal Manager

Shanon Simon

Email: shanons@redcliff.ca

MLA & Constituency

Premier Danielle Smith, Brooks-Medicine Hat



Statistics Profile Created on 6/27/2025 12:51:03PM

Town of Redcliff

Municipal Code:0264

Membership in regional services commissions

(None)

| | <u>2021</u> | <u>2020</u> | <u>2019</u> | <u>2018</u> | <u>2017</u> |
|--|-------------|-------------|-------------|-------------|-------------|
| Population | | | 5,600 | 5,600 | 5,600 |
| Total Full-Time Municipal Positions | 47 | 43 | 44 | 42 | 42 |
| Total Area of Municipality (Hectares) | 1,668.0 | 1,668.0 | 1,668.0 | 1,666.7 | 1,666.7 |
| Number of Hamlets (Specialized Municipalities & Municipal Districts Only) | | | | | |
| Length of all Open Roads Maintained (Kilometers) | 63.55 | 63.55 | 63.55 | 65.07 | 90.05 |
| Water Mains Length (Kilometers) | 66.33 | 66.33 | 65.96 | 67.27 | 87.26 |
| Wastewater Mains Length (Kilometers) | 50.94 | 50.94 | 50.82 | 51.11 | 74.87 |
| Storm Drainage Mains Length (Kilometers) | 25.35 | 25.35 | 25.35 | 25.18 | 30.01 |
| Number of Residences (Summer Villages Only) | | | | | |
| Number of Dwelling Units | 2,099 | 2,097 | 2,093 | 2,095 | 2,082 |

berta Government

Municipal Code: 0264

Created on 6/27/2025 12:52:55PM

Town of Redcliff

| Acceta | <u>2021</u> | <u>2020</u> | <u>2019</u> |
|---|-----------------|----------------------|----------------------|
| Assets | \$28,844,430 | \$27,429,697 | \$363,719 |
| Cash and Temporary Investments Taxes & Grants in Place of Taxes Receivable | φ20,044,430 | φ <i>21</i> ,429,097 | φ303,71 3 |
| | 248,199 | 225,586 | 420,467 |
| Current Arrears | 166,183 | 223,300 | 124,738 |
| Allowance | 100,105 | 223,313 | 124,750 |
| Receivable From Other Governments | 3,357,127 | 0 | 0 |
| Loans Receivable | 893,305 | 1,143,643 | 1,255,714 |
| Trade and Other Receivables | 000,000 | 6,185,595 | 6,431,510 |
| Debt Charges Recoverable | 0 | 0 | 0,401,010 |
| Inventories Held for Resale | 0 | 0 | 0 |
| Land | 861,533 | 873,550 | 923,473 |
| Other | 23,396 | 23,396 | 23,396 |
| Long Term Investments | 0 | 0 | 22,421,236 |
| Other Current Assets | 0 | 0 | 0 |
| Other Long Term Assets | 0 | 0 | 0 |
| Total Financial Assets | \$34,394,173 | \$36,104,782 | \$31,964,253 |
| Liabilities – | · · · · · · · · | | ,, |
| Temporary Loans Payable | \$0 | \$0 | \$0 |
| Payable to Other Governments | 0 | 0 | 0 |
| Accounts Payable & Accrued Liabilities | 1,195,022 | 1,617,750 | 1,076,110 |
| Deposit Liabilities | 0 | 0 | 0 |
| Deferred Revenue | 2,650,881 | 5,137,136 | 3,363,180 |
| Long Term Debt | 5,008,346 | 5,442,642 | 5,870,082 |
| Other Current Liabilities | 172,778 | 0 | 0 |
| Other Long Term Liabilities | 0 | 0 | 0 |
| Total Liabilities | \$9,027,027 | \$12,197,528 | \$10,309,372 |
| Net Financial Assets (Net Debt) | \$25,367,146 | \$23,907,254 | \$21,654,881 |
| Non-Financial Assets | | | |
| Tangible Capital Assets | \$82,753,310 | \$82,423,464 | \$82,472,250 |
| Inventory for Consumption | 56,603 | 68,889 | 62,661 |
| Prepaid Expenses | 377,702 | 265,606 | 323,786 |
| Total Non-Financial Assets | \$83,187,615 | \$82,757,959 | \$82,858,697 |
| Accumulated Surplus | \$108,554,761 | \$106,665,213 | <u>\$104,513,578</u> |



Created on 6/27/2025 12:52:55PM

| Town of Redcliff | | Μι | unicipal Code: 0264 |
|-----------------------------------|-------------|-------------|---------------------|
| | <u>2021</u> | <u>2020</u> | <u>2019</u> |
| Accumulated Surplus | | | |
| Unrestricted Surplus | 11,781,464 | 10,667,107 | 10,066,142 |
| Restricted Surplus | 19,028,333 | 19,017,284 | 17,845,268 |
| Equity in Tangible Capital Assets | 77,744,964 | 76,980,822 | 76,602,168 |

| | <u>2021</u> | <u>2020</u> | <u>2019</u> |
|------------------------|-------------|-------------|-------------|
| Debt Limit Information | | | |
| Debt limit | 19,070,600 | 18,982,518 | 19,141,494 |
| Actual debt | 5,008,346 | 5,442,642 | 5,870,082 |
| Debt servicing limit | 3,178,433 | 3,163,753 | 3,190,249 |
| Actual servicing | 551,422 | 616,193 | 627,357 |
| | | | |
| Education Taxes | 2,173,675 | 2,082,486 | 2,073,438 |

lberta Government

Property Tax Rates Profile

Created on 6/27/2025 12:53:45PM

Municipal Code:

Property Tax Rates (expressed in mills)

1berta Government

Assessment Profile

Created on 6/27/2025 12:55:02PM

| Town of Redcliff | | | Municipal Code: 0264 |
|---|---------------------------|----------------------------|----------------------|
| | <u>2024</u> | <u>2023</u> | <u>2022</u> |
| Equalized Assessment | | | |
| Residential | \$601,302,124 | \$550,407,371 | \$544,576,004 |
| Farmland | 5,735,810 | 5,441,440 | 5,497,550 |
| Non-residential | 197,653,458 | 175,909,703 | 176,316,692 |
| Non-residential linear | 11,764,330 | 11,313,250 | 10,969,810 |
| Non-residential railway | 0 | 0 | 0 |
| Non-res. co-generating M&E | 0 | 0 | 0 |
| Machinery and equipment | 8,874,490 | 8,486,200 | 8,582,480 |
| Total = | \$825,330,212 | \$751,557,964 | \$745,942,536 |
| Equalized municipal tax rates* | 0 | 0 | 0.0075 |
| * The formula is to divide prior year's Municipal | Property Taxes by current | year's Total Equalized Ass | essment |
| Assessment Statistics | | | |
| Total assessment services cost | \$0 | \$0 | \$0 |
| Number of Asst. Complaints Heard by Assessment Review Board | 0 | 0 | 0 |

| Gover | entaj rnment | | Location and History Profile Created on 6/27/2025 12:47:34PM | |
|--|--|--|---|---|
| Town c | of Redw | vater | | Municipal Code: 02 |
| Location [| Descriptio | n | View Location Map (url to the pdf location map) | |
| Twp | Rge | Mer | Longitude | Latitude |
| 57 | 21 | W4 | 113°6' | 53°57' |
| ncorpora | tion Histo | ry | | |
| Incorpora Municipal | tion Histo Boundary | r y Documen | t <u>Search</u> (url to search results page of Annexation PDF's) | December 21, 1050 |
| Incorpora Municipal <u>Status</u> : | tion Histo Boundary Tow | r y Documen 'n | nt <u>Search</u> (url to search results page of Annexation PDF's) <u>Effective Date</u> : | December 31, 1950 |
| <u>Status</u> : <u>Authority</u> | tion Histo Boundary Tow : Pro | r y Documen m clamation | nt Search (url to search results page of Annexation PDF's) <u>Effective Date</u> : Order in Council 1483/50 <u>Authority Date</u> : | |
| Incorpora Municipal <u>Status</u> : <u>Authority</u> <u>Gazette</u> : | tion Histo Boundary Tow : Pro Dec | ry Documen n clamation : 15, 1950 | nt Search (url to search results page of Annexation PDF's) <u>Effective Date</u> : Order in Council 1483/50 <u>Authority Date</u> : | |
| Incorpora Municipal <u>Status</u> : | tion Histo Boundary Tow : Pro Dec | ry Documen n clamation : 15, 1950 med as the | at Search (url to search results page of Annexation PDF's) Effective Date: Order in Council 1483/50 Authority Date: y, p. 1692 | December 31, 1950 November 25, 1950 December 31, 1949 |
| Incorpora <u>Municipal</u> <u>Status</u> : <u>Authority</u> <u>Gazette</u> : <u>Comment</u> | tion Histo Boundary Tow : Pro Dec ts: For Villa | ry Documen n clamation : 15, 1950 med as the | t Search (url to search results page of Annexation PDF's) Corder in Council 1483/50 p. 1692 e Town of Redwater. Effective Date: <u>Effective Date</u> : <u>Effective Date</u> : | November 25, 1950 |
| Incorpora Municipal Status: Authority Gazette: Comment Status: | tion Histo Boundary Tow : Pro Dec t <u>s</u> : For Villa : Min Jan | ry Documen clamation 15, 1950 med as the age isterial Ore 14, 1950, | at Search (url to search results page of Annexation PDF's) Order in Council 1483/50 9, p. 1692 e Town of Redwater. Effective Date: der | November 25, 1950 December 31, 1949 |

The Municipal Profiles are a compilation of statistical, financial, and other information about municipalities in the Province of Alberta. The information is based on reports submitted and data made available to Alberta Municipal Affairs as of today. The Ministry is not responsible for the accuracy of the information. Users are encouraged to verify the accuracy of the information contained in the Municipal Profiles before relving on it



Contacts Profile

Created on 6/27/2025 12:49:29PM

Town of Redwater

Web Site: <u>www.redwater.ca</u> Email: redwater@redwater.ca

Email: reuwater@reuwate

Hours of Operation:

8:30am-4:30pm Mon-Thur; 8:30am-4:00pm Fri

Mayor

David McRae Email: dmcrae@redwater.ca

Councillors

Constance Butcher Robert Olsen Tina Cosby Dwayne Spicer Joseph Melnick Joanne Williams

Chief Administrative Officer

Ken Van Buul Email: kvanbuul@redwater.ca

MLA & Constituency

Honourable Dale Nally, Morinville-St. Albert

The Municipal Profiles are a compilation of statistical, financial, and other information about municipalities in the Province of Alberta. The information is based on reports submitted and data made available to Alberta Municipal Affairs as of today. The Ministry is not responsible for the accuracy of the information. Users are encouraged to verify the accuracy of the information contained in the Municipal Profiles before relying on it

Municipal Code: 0265

PO Box 397 Redwater, AB T0A 2W0 Phone: 780-942-3519 Fax: 780-942-4321



Statistics Profile Created on 6/27/2025 12:51:03PM

Town of Redwater

Municipal Code:0265

Membership in regional services commissions

Capital Region Assessment Services Commission

Capital Region Northeast Water Services Commission

Roseridge Waste Management Services Commission

| | <u>2021</u> | <u>2020</u> | <u>2019</u> | <u>2018</u> | <u>2017</u> |
|--|-------------|-------------|-------------|-------------|-------------|
| Population | | | 2,053 | 2,053 | 2,053 |
| Total Full-Time Municipal Positions | 24 | 23 | 24 | 24 | 24 |
| Total Area of Municipality (Hectares) | 2,053.0 | 2,053.0 | 2,053.0 | 2,027.0 | 2,027.0 |
| Number of Hamlets (Specialized Municipalities & Municipal Districts Only) | | | | | |
| Length of all Open Roads Maintained (Kilometers) | 61.00 | 61.00 | 61.00 | 61.00 | 61.00 |
| Water Mains Length (Kilometers) | 35.00 | 35.00 | 35.00 | 35.00 | 35.00 |
| Wastewater Mains Length (Kilometers) | 25.00 | 25.00 | 25.00 | 25.00 | 25.00 |
| Storm Drainage Mains Length (Kilometers) | 1.40 | 1.00 | 1.00 | 1.00 | 1.00 |
| Number of Residences (Summer Villages Only) | | | | | |
| Number of Dwelling Units | 926 | 926 | 925 | 922 | 918 |

herta

Created on 6/27/2025 12:52:55PM

Town of Redwater

<u>2021</u> 2020 <u>2019</u> Assets \$3,661,634 \$4,990,427 \$3,065,022 Cash and Temporary Investments Taxes & Grants in Place of Taxes Receivable Current 541.025 647.091 617,222 Arrears 444,716 391,574 247,040 (43,738)(82,343)(58,043)Allowance 543,347 **Receivable From Other Governments** 326,655 133.288 Loans Receivable 0 0 424,637 Trade and Other Receivables 697,526 380,675 **Debt Charges Recoverable** 0 0 Inventories Held for Resale Land 0 0 Other 0 0 39.608 39.608 39.628 Long Term Investments 0 0 Other Current Assets Other Long Term Assets 4,725 4,725 4,725 **Total Financial Assets** \$6,742,374 \$5,888,843 \$4,429,557 Liabilities \$0 \$0 **Temporary Loans Payable** \$0 Payable to Other Governments 192.130 216,580 58,131 659,759 330,909 353,523 Accounts Payable & Accrued Liabilities **Deposit Liabilities** 114,695 163,431 491,466 **Deferred Revenue** 43,086 102,386 142,806 Long Term Debt 4,316,823 4,671,662 2,334,666 Other Current Liabilities 0 0 4,725 4,725 Other Long Term Liabilities 4,725 **Total Liabilities** \$5,331,218 \$5,489,693 \$3,385,317 \$557,625 \$1,252,681 \$1,044,240 Net Financial Assets (Net Debt) **Non-Financial Assets Tangible Capital Assets** \$29,345,257 \$22,925,133 \$22,744,959 Inventory for Consumption 84,960 84,226 99,010 26,973 Prepaid Expenses 31,951 25,822 **Total Non-Financial Assets** \$29,462,168 \$23,036,332 \$22,869,791 **Accumulated Surplus** \$30,019,793 \$24,289,013 \$23,914,031

The Municipal Profiles are a compilation of statistical, financial, and other information about municipalities in the Province of Alberta . The information is based on reports submitted and data made available to Alberta Municipal Affairs as of today. The Ministry is not responsible for the accuracy of the information. Users are encouraged to verify the accuracy of the information contained in the Municipal Profiles before relvina on it

Municipal Code: 0265

0

0

0

0

0

0



Created on 6/27/2025 12:52:55PM

| Town of Redwater | | Μι | unicipal Code: 0265 |
|-----------------------------------|-------------|-------------|---------------------|
| Accumulated Surplus | <u>2021</u> | <u>2020</u> | <u>2019</u> |
| Unrestricted Surplus | 1,865,019 | 4,076,794 | 1,201,959 |
| Restricted Surplus | 3,126,340 | 1,958,748 | 2,301,779 |
| Equity in Tangible Capital Assets | 25,028,434 | 18,253,471 | 20,410,293 |

| | <u>2021</u> | <u>2020</u> | <u>2019</u> |
|------------------------|-------------|-------------|-------------|
| Debt Limit Information | | | |
| Debt limit | 11,004,276 | 10,092,810 | 10,831,755 |
| Actual debt | 4,316,823 | 4,671,662 | 2,334,666 |
| Debt servicing limit | 1,834,046 | 1,682,135 | 1,805,293 |
| Actual servicing | 494,430 | 494,430 | 360,808 |
| | | | |
| Education Taxes | 903,715 | 905,488 | 893,669 |

lberta Government

Property Tax Rates Profile

Created on 6/27/2025 12:53:45PM

Municipal Code:

Property Tax Rates (expressed in mills)

1berta Government

Assessment Profile

Created on 6/27/2025 12:55:02PM

| Town of Redwater | | | Municipal Code: 0265 |
|---|---------------------------|----------------------------|----------------------|
| | <u>2024</u> | <u>2023</u> | <u>2022</u> |
| Equalized Assessment | | | |
| Residential | \$207,783,626 | \$195,994,785 | \$195,412,992 |
| Farmland | 1,113,560 | 1,123,760 | 572,460 |
| Non-residential | 77,424,469 | 78,793,325 | 81,263,194 |
| Non-residential linear | 12,644,070 | 11,583,530 | 10,993,330 |
| Non-residential railway | 0 | 0 | 0 |
| Non-res. co-generating M&E | 0 | 0 | 0 |
| Machinery and equipment | 19,552,910 | 18,630,200 | 18,385,270 |
| Total = | \$318,518,635 | \$306,125,600 | \$306,627,246 |
| Equalized municipal tax rates* | 0 | 0 | 0.0099 |
| * The formula is to divide prior year's Municipal | Property Taxes by current | year's Total Equalized Ass | essment |
| Assessment Statistics | | | |
| Total assessment services cost | \$0 | \$0 | \$0 |
| Number of Asst. Complaints Heard by Assessment Review Board | 0 | 0 | 0 |

| Gove | encolor ernment | | Created on 6/27/2025 12:47:34PM | | |
|---|--|--|---|---|--|
| Town | of Rimb | еу | | | Municipal Code: 0 |
| Location | Descriptio | า | View Location Map (url to the pdf location | n map) | |
| Twp | Rge | Mer | | Longitude | Latitude |
| 42 | 2 | W5 | | 114°14' | 52°38' |
| ncorpora | ation Histor | у | | | |
| ncorpora | ation Histor | у | nt Search (url to search results page of Ar | nnexation PDF's) | |
| Incorpora Municipal | ation Histor | 'y Docume | | nnexation PDF's) <u>Effective Date</u> : | December 13, 1948 |
| Incorpora <u>Municipa</u> <u>Status</u> : | ation Histor I Boundary Tow <u>y</u> : Proc | 'y <u>Docume</u> n clamatior | nt Search (url to search results page of Ar | | December 13, 1948 December 13, 1948 |
| Incorpora <u>Municipal</u> <u>Status</u> : <u>Authority</u> <u>Gazette</u> : | ation Histor I Boundary Tow <u>y</u> : Proc Dec | y Docume n clamatior 31, 194 | nt <u>Search</u> (url to search results page of Ar n Order in Council 1450/48 8, p. 1265 | Effective Date: | |
| Incorpora <u>Municipal</u> <u>Status</u> : <u>Authority</u> <u>Gazette</u> : | ation Histor I Boundary Tow <u>y</u> : Proc Dec | y Docume n clamatior 31, 194 | nt Search (url to search results page of Ar | Effective Date: | |
| Incorpora <u>Municipal</u> <u>Status</u> : <u>Authority</u> <u>Gazette</u> : <u>Commen</u> | ation Histor I Boundary Tow <u>y</u> : Proc Dec | y Docume n clamatior 31, 194 ned as tl | nt <u>Search</u> (url to search results page of Ar n Order in Council 1450/48 8, p. 1265 | Effective Date: | December 13, 1948 |
| Incorpora | ation Histor I Boundary Tow Y: Proc Dec <u>nts</u> : Forr Villa | y Docume n clamatior 31, 194 ned as tl | nt Search (url to search results page of Ar n Order in Council 1450/48 8, p. 1265 he Town of Rimbey. | Effective Date: Authority Date: | |
| Incorpora Municipal Status: Authority Gazette: Commen Status: | ation Histor I Boundary Tow Y: Proo Dec Dec <u>nts</u> : Forr Villa Y: Mini Jun | Docume n clamatior 31, 194 ned as th ge sterial O 30, 1919 | nt Search (url to search results page of Ar n Order in Council 1450/48 8, p. 1265 he Town of Rimbey. | Effective Date: Authority Date: Effective Date: | December 13, 1948 June 13, 1919 |



Contacts Profile

Created on 6/27/2025 12:49:29PM

Town of Rimbey

Web Site: <u>www.rimbey.com</u>

Email: generalinfo@rimbey.com

Hours of Operation:

8:30am-4:30 pm Mon-Fri

Mayor

Rick Pankiw Email: rick.pankiw@rimbey.com

Councillors

Wayne Clark Gayle Rondeel

Lana Curle

Ronald Jeff Johnstone

Chief Administrative Officer

Craig Douglas Email: craig@rimbey.com

MLA & Constituency

Honourable Jason Nixon, Rimbey-Rocky Mountain House-Sundre

The Municipal Profiles are a compilation of statistical, financial, and other information about municipalities in the Province of Alberta. The information is based on reports submitted and data made available to Alberta Municipal Affairs as of today. The Ministry is not responsible for the accuracy of the information. Users are encouraged to verify the accuracy of the information contained in the Municipal Profiles before relying on it

Municipal Code: 0266

PO Box 350 Rimbey, AB T0C 2J0 Phone: 403-843-2113 Fax: 403-843-6599



Statistics Profile Created on 6/27/2025 12:51:03PM

Town of Rimbey

Municipal Code:0266

Membership in regional services commissions

(None)

| | <u>2021</u> | <u>2020</u> | <u>2019</u> | <u>2018</u> | <u>2017</u> |
|--|-------------|-------------|-------------|-------------|-------------|
| Population | | | 2,567 | 2,567 | 2,567 |
| Total Full-Time Municipal Positions | 20 | 20 | 20 | 18 | 21 |
| Total Area of Municipality (Hectares) | 1,123.0 | 1,123.0 | 1,123.0 | 1,102.0 | 1,102.0 |
| Number of Hamlets (Specialized Municipalities & Municipal Districts Only) | | | | | |
| Length of all Open Roads Maintained (Kilometers) | 40.00 | 40.00 | 40.00 | 40.00 | 40.00 |
| Water Mains Length (Kilometers) | 37.00 | 35.00 | 35.00 | 35.00 | 35.00 |
| Wastewater Mains Length (Kilometers) | 31.50 | 31.50 | 31.50 | 31.50 | 31.50 |
| Storm Drainage Mains Length (Kilometers) | 6.00 | 6.00 | 6.00 | 6.00 | 6.00 |
| Number of Residences (Summer Villages Only) | | | | | |
| Number of Dwelling Units | 1,226 | 1,222 | 1,221 | 1,222 | 1,224 |

lberta Government

Municipal Code: 0266

Created on 6/27/2025 12:52:55PM

Town of Rimbey

| Assets | <u>2021</u> | <u>2020</u> | <u>2019</u> |
|---|--------------------|------------------------|-------------------------|
| Cash and Temporary Investments | \$5,413,482 | \$5,827,604 | \$4,852,306 |
| Taxes & Grants in Place of Taxes Receivable | ψ0,410,40 2 | ₩0,027,00 4 | ψ 1 ,002,000 |
| Current | 71,886 | 84,052 | 88,298 |
| Arrears | 7,488 | 10,366 | 18,400 |
| Allowance | 0 | 0 | 0 |
| Receivable From Other Governments | 742,195 | 208,455 | 57,555 |
| Loans Receivable | 50,000 | 0 | 0 |
| Trade and Other Receivables | 264,359 | 166,734 | 297,716 |
| Debt Charges Recoverable | 0 | 0 | 0 |
| Inventories Held for Resale | | | |
| Land | 0 | 0 | 0 |
| Other | 0 | 0 | 0 |
| Long Term Investments | 2,527 | 2,488 | 2,377 |
| Other Current Assets | 0 | 0 | 0 |
| Other Long Term Assets | 0 | 0 | 0 |
| Total Financial Assets | \$6,551,937 | \$6,299,699 | \$5,316,652 |
| Liabilities — | | | |
| Temporary Loans Payable | \$0 | \$0 | \$0 |
| Payable to Other Governments | 0 | 0 | 0 |
| Accounts Payable & Accrued Liabilities | 1,507,904 | 759,479 | 323,111 |
| Deposit Liabilities | 112,381 | 0 | 72,175 |
| Deferred Revenue | 1,219,402 | 1,568,905 | 1,536,679 |
| Long Term Debt | 1,843,096 | 1,410,221 | 1,719,578 |
| Other Current Liabilities | 0 | 0 | 24,310 |
| Other Long Term Liabilities | 25,100 | 23,688 | 0 |
| Total Liabilities | \$4,707,883 | \$3,762,293 | \$3,675,853 |
| Net Financial Assets (Net Debt) | \$1,844,054 | \$2,537,406 | \$1,640,799 |
| Non-Financial Assets | | | |
| Tangible Capital Assets | \$32,007,876 | \$29,361,518 | \$29,400,034 |
| Inventory for Consumption | 0 | 0 | 0 |
| Prepaid Expenses | 109,152 | 101,267 | 106,380 |
| Total Non-Financial Assets | \$32,333,457 | \$29,705,185 | \$29,774,786 |
| Accumulated Surplus | \$34,177,511 | \$32,242,591 | \$31,415,585 |



Created on 6/27/2025 12:52:55PM

| Town of Rimbey | | Μι | unicipal Code: 0266 |
|-----------------------------------|-------------|-------------|---------------------|
| | <u>2021</u> | <u>2020</u> | <u>2019</u> |
| Accumulated Surplus | | | |
| Unrestricted Surplus | 2,246,650 | 2,422,924 | 897,314 |
| Restricted Surplus | 1,766,081 | 1,868,371 | 2,837,814 |
| Equity in Tangible Capital Assets | 30,164,780 | 27,951,296 | 27,680,457 |

| | <u>2021</u> | <u>2020</u> | <u>2019</u> |
|------------------------|-------------|-------------|-------------|
| Debt Limit Information | | | |
| Debt limit | 7,993,125 | 8,015,321 | 7,718,235 |
| Actual debt | 1,843,096 | 1,410,221 | 1,719,577 |
| Debt servicing limit | 1,332,188 | 1,335,887 | 1,286,373 |
| Actual servicing | 424,260 | 376,965 | 376,964 |
| | | | |
| Education Taxes | 904,995 | 894,396 | 902,389 |

lberta Government

Property Tax Rates Profile

Created on 6/27/2025 12:53:45PM

Municipal Code:

Property Tax Rates (expressed in mills)

1berta Government

Assessment Profile

Created on 6/27/2025 12:55:02PM

| Town of Rimbey | | | Municipal Code: 0266 |
|---|---------------------------|----------------------------|----------------------|
| | <u>2024</u> | <u>2023</u> | <u>2022</u> |
| Equalized Assessment | | | |
| Residential | \$239,487,392 | \$231,943,258 | \$233,667,366 |
| Farmland | 347,500 | 347,500 | 347,500 |
| Non-residential | 77,264,125 | 78,682,478 | 72,966,230 |
| Non-residential linear | 5,028,440 | 4,488,600 | 4,396,870 |
| Non-residential railway | 0 | 0 | 0 |
| Non-res. co-generating M&E | 0 | 0 | 0 |
| Machinery and equipment | 1,552,360 | 1,296,100 | 1,312,030 |
| Total = | \$323,679,817 | \$316,757,936 | \$312,689,996 |
| Equalized municipal tax rates* | 0 | 0 | 0.0081 |
| * The formula is to divide prior year's Municipal | Property Taxes by current | year's Total Equalized Ass | essment |
| Assessment Statistics | | | |
| Total assessment services cost | \$0 | \$0 | \$0 |
| Number of Asst. Complaints Heard by Assessment Review Board | 0 | 0 | 0 |



Location and History Profile

Created on 6/27/2025 12:47:34PM

| Loootion De | | View Leastier M | | |
|--|--------------------------------|--|--|------------------------------|
| Location De | scription | View Location Ma | ap (url to the pdf location map) | |
| Twp | Rge | Mer | Longitude | Latitude |
| 39 | 7 | W5 | 114°55' | 52°22' |
| Rural neigh | bour: Cle | arwater County | | |
| Incorporatio | on History | 1 | | |
| <u>Municipal B</u> | oundary D | ocument Search (url to s | earch results page of Annexation PDF's) | |
| <u>Status</u> : | Towr | i | Effective Date: | August 31, 1939 |
| | 0 | r in Council 1063/39 | Authority Date: | August 16, 1939 |
| Authority: | Orde | | | |
| <u>Authority</u> : <u>Gazette</u> : | | 31, 1939, p. 709 | | |
| | Aug | | Mountain House. | |
| Gazette: | Aug | 31, 1939, p. 709 ted as the Town of Rocky | Mountain House. <u>Effective Date</u> : | May 15, 1913 |
| <u>Gazette</u> : <u>Comments</u> | Aug : Erec Villag | 31, 1939, p. 709 ted as the Town of Rocky | | May 15, 1913 May 15, 1913 |
| Gazette: Comments Status: | Aug Erec Villaç Minis | 31, 1939, p. 709 and as the Town of Rocky ge | Effective Date: | • |



Contacts Profile

Created on 6/27/2025 12:49:30PM

Town of Rocky Mountain House

Web Site: <u>www.rockymtnhouse.com</u> Email: legislative@trmh.ca

Hours of Operation:

8:30am-4:30pm Mon-Fri

Interim Mayor

Leonard (Len) Phillips Email: LPhillips@trmh.ca

Councillors

David Auld Ken Moesker Marley Nicole Capraro Leonard (Len) Phillips Tina Hutchinson Dale N. Shippelt

Chief Administrative Officer

Dean Krause Email: dkrause@trmh.ca

MLA & Constituency

Honourable Jason Nixon, Rimbey-Rocky Mountain House-Sundre

The Municipal Profiles are a compilation of statistical, financial, and other information about municipalities in the Province of Alberta. The information is based on reports submitted and data made available to Alberta Municipal Affairs as of today. The Ministry is not responsible for the accuracy of the information. Users are encouraged to verify the accuracy of the information contained in the Municipal Profiles before relying on it

Municipal Code: 0268

PO Box 1509 Rocky Mountain House, AB T4T 1B2 Phone: 403-845-2866 Fax: 403-845-3230



Statistics Profile Created on 6/27/2025 12:51:04PM

Town of Rocky Mountain House

Municipal Code:0268

Membership in regional services commissions

(None)

| | <u>2021</u> | <u>2020</u> | <u>2019</u> | <u>2018</u> | <u>2017</u> |
|--|-------------|-------------|-------------|-------------|-------------|
| Population | | | 6,635 | 6,635 | 6,635 |
| Total Full-Time Municipal Positions | 65 | 62 | 62 | 62 | 61 |
| Total Area of Municipality (Hectares) | 1,294.0 | 1,294.0 | 1,294.0 | 1,294.0 | 1,294.0 |
| Number of Hamlets (Specialized Municipalities & Municipal Districts Only) | | | | | |
| Length of all Open Roads Maintained (Kilometers) | 56.95 | 54.54 | 54.54 | 54.54 | 52.08 |
| Water Mains Length (Kilometers) | 52.05 | 55.14 | 51.92 | 51.92 | 51.67 |
| Wastewater Mains Length (Kilometers) | 52.12 | 56.33 | 52.93 | 52.93 | 48.41 |
| Storm Drainage Mains Length (Kilometers) | 20.38 | 20.38 | 20.08 | 20.08 | 18.20 |
| Number of Residences (Summer Villages Only) | | | | | |
| Number of Dwelling Units | 3,093 | 3,002 | 2,984 | 2,980 | 3,016 |

berta 1

Created on 6/27/2025 12:52:56PM

Town of Rocky Mountain House

<u>2021</u> 2020 <u>2019</u> Assets \$26,106,426 \$18,364,023 \$17,641,579 Cash and Temporary Investments Taxes & Grants in Place of Taxes Receivable Current 296,616 290,090 128,720 Arrears 42,461 99.055 356,129 0 0 Allowance 6,332,970 3,005,769 1,933,718 **Receivable From Other Governments** 551,602 592,100 592,100 Loans Receivable Trade and Other Receivables 1,032,842 831,500 905,911 **Debt Charges Recoverable** 0 0 Inventories Held for Resale Land 1,623,434 1,623,434 1,623,434 Other 0 0 1,170 0 Long Term Investments 0 3,113 114,940 Other Current Assets Other Long Term Assets 1,727,967 1,243,968 **Total Financial Assets** \$37,715,488 \$23,296,531 \$26,053,052 Liabilities \$0 **Temporary Loans Payable** \$1,596,511 Payable to Other Governments 3,192,496 1,120,065 1,230,194 2,559,381 2,434,297 Accounts Payable & Accrued Liabilities 1,594,294 **Deposit Liabilities** 160,389 188,293 165,286 **Deferred Revenue** 8,647,877 3,923,821 4,249,943 Long Term Debt 5,388,995 6,219,163 5,147,658 Other Current Liabilities 0 0 0 Other Long Term Liabilities 0 **Total Liabilities** \$20,580,562 \$13,227,378 \$14,010,723 \$17,134,926 \$12,042,329 \$10,069,153 Net Financial Assets (Net Debt) **Non-Financial Assets** \$95,210,328 \$93,707,586 \$90,229,282 **Tangible Capital Assets**

Inventory for Consumption 61,428 53,203 185,536 Prepaid Expenses 73,375 72,344 305,243 **Total Non-Financial Assets** \$95,345,131 \$93,833,133 \$90,720,061 Accumulated Surplus \$112,480,057 \$105,875,462 \$100,789,214

The Municipal Profiles are a compilation of statistical, financial, and other information about municipalities in the Province of Alberta . The information is based on reports submitted and data made available to Alberta Municipal Affairs as of today. The Ministry is not responsible for the accuracy of the information. Users are encouraged to verify the accuracy of the information contained in the Municipal Profiles before relvina on it

Municipal Code: 0268

0

0

0

0

0

\$0

0

0



Created on 6/27/2025 12:52:56PM

| Town of Rocky Mountain House | | M | unicipal Code: 0268 |
|-----------------------------------|-------------|-------------|---------------------|
| Accumulated Surplus | <u>2021</u> | <u>2020</u> | <u>2019</u> |
| Unrestricted Surplus | 2,386,498 | 2,750,315 | 7,815,610 |
| Restricted Surplus | 19,796,077 | 15,114,998 | 7,326,567 |
| Equity in Tangible Capital Assets | 90,297,482 | 88,010,149 | 85,647,037 |

| | <u>2021</u> | <u>2020</u> | <u>2019</u> |
|------------------------|-------------|-------------|-------------|
| Debt Limit Information | | | |
| Debt limit | 30,910,917 | 30,850,257 | 32,190,482 |
| Actual debt | 5,388,995 | 6,219,163 | 5,147,659 |
| Debt servicing limit | 5,151,820 | 5,141,710 | 5,365,080 |
| Actual servicing | 2,624,744 | 1,028,233 | 1,030,245 |
| | | | |
| Education Taxes | 2,699,508 | 2,665,245 | 2,734,174 |

lberta Government

Property Tax Rates Profile

Created on 6/27/2025 12:53:45PM

Municipal Code:

Property Tax Rates (expressed in mills)

Assessment Profile

lberta

Government

Created on 6/27/2025 12:55:02PM

| Town of Rocky Mountain House | | | Municipal Code: 0268 |
|---|---------------------------|--------------------------|----------------------|
| | <u>2024</u> | <u>2023</u> | <u>2022</u> |
| Equalized Assessment | | | |
| Residential | \$706,083,165 | \$700,476,601 | \$654,784,448 |
| Farmland | 463,280 | 472,090 | 70,410 |
| Non-residential | 270,594,402 | 252,125,444 | 224,680,592 |
| Non-residential linear | 12,414,470 | 11,428,080 | 11,177,460 |
| Non-residential railway | 0 | 0 | 0 |
| Non-res. co-generating M&E | 0 | 0 | 0 |
| Machinery and equipment | 234,530 | 227,030 | 191,500 |
| Total | \$989,789,847 | \$964,729,245 | \$890,904,410 |
| Equalized municipal tax rates* | 0 | 0 | 0.0102 |
| * The formula is to divide prior year's Municipal I | Property Taxes by current | year's Total Equalized A | Assessment |
| Assessment Statistics | | | |
| Total assessment services cost | \$0 | \$0 | \$0 |
| Number of Asst. Complaints Heard by Assessment Review Board | 0 | 0 | 0 |

| Govern | ment | | Location and History Prof Created on 6/27/2025 12:47:35P | | |
|---|--|---|--|---|--|
| Town of | Sedge | ewick | | | Municipal Code: 02 |
| Location De | escription | | View Location Map (url to the pdf loc | cation map) | |
| Twp 44 | Rge 12 | Mer W4 | | Longitude 111°41' | Latitude 52°46' |
| ncorporati | on Histor | y | | | |
| Incorporati Municipal E | on Histor | y Docume | ounty nt Search (url to search results page | | May 01, 1066 |
| <u>Status</u> : | on Histor Soundary [Towr | y Documer | nt Search (url to search results page | Effective Date: | May 01, 1966 |
| Incorporati <u>Municipal E</u> <u>Status</u> : <u>Authority</u> : | on Histor Boundary [Towr Orde | y Documer n er in Cou | nt Search (url to search results page | | • |
| Incorporati <u>Municipal E</u> <u>Status</u> : | on Histor Soundary [Towr Orde May | y Documer n er in Cou 14, 196 | nt Search (url to search results page | Effective Date: | • |
| Incorporati <u>Municipal E</u> <u>Status</u> : <u>Authority</u> : <u>Gazette</u> : | on Histor Soundary [Towr Orde May | y Documer n er in Cou 14, 1960 ned as th | nt <u>Search</u> (url to search results page Incil 778/06 6, p. 888 | Effective Date: | May 03, 1966 |
| Incorporati <u>Municipal E</u> <u>Status</u> : <u>Authority</u> : <u>Gazette</u> : <u>Comments</u> | on Histor Coundary I Towr Orde May : Form Villag | y Documen n er in Cou 14, 1960 ned as th ge | nt <u>Search</u> (url to search results page Incil 778/06 6, p. 888 | Effective Date: Authority Date: | May 01, 1966 May 03, 1966 March 06, 1907 March 06, 1907 |
| Incorporati Municipal E Status: Authority: Gazette: Comments Status: | on Histor Soundary [Towr Orde May : Form Villag Orde | y Documen n er in Cou 14, 1960 ned as th ge | nt <u>Search</u> (url to search results page Incil 778/06 6, p. 888 ne Town of Sedgewick. | Effective Date: Authority Date: Effective Date: | May 03, 1966 March 06, 1907 |

The Municipal Profiles are a compilation of statistical, financial, and other information about municipalities in the Province of Alberta. The information is based on reports submitted and data made available to Alberta Municipal Affairs as of today. The Ministry is not responsible for the accuracy of the information. Users are encouraged to verify the accuracy of the information contained in the Municipal Profiles before relving on it



Contacts Profile

Created on 6/27/2025 12:49:30PM

Town of Sedgewick

Web Site: www.sedgewick.ca

Email: cao@sedgewick.ca

Hours of Operation: 8:30am-4:30pm Mon-Thurs

Mayor

Stephen Levy Email: slevy@sedgewick.ca

Councillors

Tom Bahm Ian MacEachern **Clayton Travis Hinkey**

Nolan Lewis

Chief Administrative Officer

Sean Mascaluk Email: cao@sedgewick.ca

MLA & Constituency

Jackie Lovely, Camrose

The Municipal Profiles are a compilation of statistical, financial, and other information about municipalities in the Province of Alberta. The information is based on reports submitted and data made available to Alberta Municipal Affairs as of today. The Ministry is not responsible for the accuracy of the information. Users are encouraged to verify the accuracy of the information contained in the Municipal Profiles before relying on it

Municipal Code: 0280

PO Box 129 Sedgewick, AB T0B 4C0 Phone: 780-384-3504 Fax: 780-384-3545



Statistics Profile Created on 6/27/2025 12:51:04PM

Town of Sedgewick

Municipal Code:0280

Membership in regional services commissions

(None)

| | <u>2021</u> | <u>2020</u> | <u>2019</u> | <u>2018</u> | <u>2017</u> |
|--|-------------|-------------|-------------|-------------|-------------|
| Population | | | 811 | 811 | 811 |
| Total Full-Time Municipal Positions | 4 | 4 | 4 | 4 | 4 |
| Total Area of Municipality (Hectares) | 268.0 | 268.0 | 268.0 | 278.0 | 278.0 |
| Number of Hamlets (Specialized Municipalities & Municipal Districts Only) | | | | | |
| Length of all Open Roads Maintained (Kilometers) | 14.00 | 14.00 | 13.00 | 13.00 | 13.00 |
| Water Mains Length (Kilometers) | 13.00 | 13.00 | 11.00 | 11.00 | 11.00 |
| Wastewater Mains Length (Kilometers) | 15.00 | 15.00 | 10.00 | 10.00 | 10.00 |
| Storm Drainage Mains Length (Kilometers) | 4.00 | 4.00 | 11.00 | 11.00 | 11.00 |
| Number of Residences (Summer Villages Only) | | | | | |
| Number of Dwelling Units | 397 | 397 | 397 | 397 | 397 |



Created on 6/27/2025 12:52:56PM

Town of Sedgewick

<u>2021</u> 2020 <u>2019</u> Assets \$2,385,169 \$2,662,558 \$2,105,279 Cash and Temporary Investments Taxes & Grants in Place of Taxes Receivable Current 28,889 26,196 21,423 Arrears 35,223 44,250 84,321 (2,153)(2.153)(2, 153)Allowance 577,682 **Receivable From Other Governments** 423,631 400,213 Loans Receivable 0 0 0 Trade and Other Receivables 239,104 156,890 133,716 **Debt Charges Recoverable** 0 0 0 Inventories Held for Resale Land 438,072 432,472 394,472 Other 8,068 0 0 0 0 0 Long Term Investments 0 0 0 Other Current Assets Other Long Term Assets 102,739 94,508 97,970 **Total Financial Assets** \$4,090,182 \$3,281,073 \$3,515,131 Liabilities \$0 \$0 \$0 **Temporary Loans Payable** Payable to Other Governments 0 0 0 382,718 212,991 393,471 Accounts Payable & Accrued Liabilities **Deposit Liabilities** 0 0 721,805 **Deferred Revenue** 758,502 778,919 0 Long Term Debt 1,286,345 1,373,366 1,458,300 Other Current Liabilities 0 0 0 0 0 0 Other Long Term Liabilities **Total Liabilities** \$2,427,565 \$2,573,576 \$2,365,276 \$1,662,617 \$915,797 \$941,555 Net Financial Assets (Net Debt) **Non-Financial Assets Tangible Capital Assets** \$12,450,018 \$11,513,172 \$11,307,113 Inventory for Consumption 0 0 0 103,048 Prepaid Expenses 106,742 119,679 **Total Non-Financial Assets** \$12,553,066 \$11,619,914 \$11,426,792 Accumulated Surplus \$14,215,683 \$12,535,711 \$12,368,347

The Municipal Profiles are a compilation of statistical, financial, and other information about municipalities in the Province of Alberta. The information is based on reports submitted and data made available to Alberta Municipal Affairs as of today. The Ministry is not responsible for the accuracy of the information. Users are encouraged to verify the accuracy of the information contained in the Municipal Profiles before relving on it

Municipal Code: 0280



Created on 6/27/2025 12:52:56PM

| Town of Sedgewick | | Mu | nicipal Code: 0280 |
|-----------------------------------|-------------|-------------|--------------------|
| | <u>2021</u> | <u>2020</u> | <u>2019</u> |
| Accumulated Surplus | | | |
| Unrestricted Surplus | 1,769,070 | 1,638,615 | 1,512,333 |
| Restricted Surplus | 1,282,940 | 757,290 | 1,007,201 |
| Equity in Tangible Capital Assets | 11,163,673 | 10,139,806 | 9,848,813 |

| | <u>2021</u> | <u>2020</u> | <u>2019</u> |
|------------------------|-------------|-------------|-------------|
| Debt Limit Information | | | |
| Debt limit | 4,686,654 | 3,370,412 | 3,524,343 |
| Actual debt | 1,286,345 | 1,373,366 | 1,458,300 |
| Debt servicing limit | 781,109 | 561,735 | 587,391 |
| Actual servicing | 120,038 | 120,038 | 120,038 |
| | | | |
| Education Taxes | 253,052 | 251,661 | 249,875 |

lberta Government

Property Tax Rates Profile

Created on 6/27/2025 12:53:45PM

Municipal Code:

Property Tax Rates (expressed in mills)



1berta

Government

Created on 6/27/2025 12:55:03PM

| Town of Sedgewick | | Ν | Junicipal Code: 0280 |
|---|-----------------------------|----------------------------|----------------------|
| | <u>2024</u> | <u>2023</u> | <u>2022</u> |
| Equalized Assessment | | | |
| Residential | \$71,553,426 | \$68,189,630 | \$66,380,251 |
| Farmland | 10,590 | 10,590 | 10,590 |
| Non-residential | 16,854,244 | 16,892,970 | 16,696,348 |
| Non-residential linear | 1,679,610 | 1,558,990 | 1,489,210 |
| Non-residential railway | 0 | 0 | 0 |
| Non-res. co-generating M&E | 0 | 0 | 0 |
| Machinery and equipment | 0 | 0 | 0 |
| Total | \$90,097,870 | \$86,652,180 | \$84,576,399 |
| Equalized municipal tax rates* | 0 | 0 | 0.0102 |
| * The formula is to divide prior year's Municipal F | Property Taxes by current y | ear's Total Equalized Asse | essment |
| Assessment Statistics | | | |
| Total assessment services cost | \$0 | \$0 | \$0 |
| Number of Asst. Complaints Heard by Assessment Review Board | 0 | 0 | 0 |

| Gover | rnment | | cation and History P ated on 6/27/2025 12:47:3 | | |
|--|---|---|---|---|--------------------------------------|
| Town c | of Sexsi | nith | | | Municipal Code: 02 |
| Location [| Descriptio | n <u>Vie</u> | w Location Map (url to the po | df location map) | |
| Twp | Rge | Mer | | Longitude | Latitude |
| 73 | 6 | W6 | | 118°47' | 55°21' |
| Incorpora | tion Histo | ry | nde Prairie No. 1 | | |
| Incorpora | tion Histo | ry | nde Prairie No. 1 <u>earch</u> (url to search results p | - | |
| Incorpora Municipal <u>Status</u> : | tion Histo Boundary Tow | r y Document Se | earch (url to search results p | Effective Date: | October 15, 1979 |
| Incorpora <u>Municipal</u> <u>Status</u> : <u>Authority</u> | tion Histor Boundary Tow : Ord | r y Document So n er in Council | <u>earch</u> (url to search results p 973/79 | - | October 15, 1979 October 10, 1979 |
| Incorpora <u>Municipal</u> <u>Status</u> : <u>Authority</u> <u>Gazette</u> : | tion Histor Boundary Tow : Ord Nov | r y Document So n er in Council 15, 1979, p. | <u>earch</u> (url to search results p 973/79 3695 | Effective Date: | |
| Incorpora <u>Municipal</u> <u>Status</u> : <u>Authority</u> <u>Gazette</u> : | tion Histor Boundary Tow : Ord Nov | r y Document So n er in Council 15, 1979, p. | <u>earch</u> (url to search results p 973/79 | Effective Date: | |
| Incorpora <u>Municipal</u> <u>Status</u> : <u>Authority</u> | tion Histor Boundary Tow : Ord Nov | r y Document So n er in Council 15, 1979, p. med as the To | <u>earch</u> (url to search results p 973/79 3695 | Effective Date: | |
| Incorpora <u>Municipal</u> <u>Status</u> : <u>Authority</u> <u>Gazette</u> : <u>Comment</u> | tion Histor Boundary Tow : Ord Sc: Forn Sc: Forn Villa | r y Document So n er in Council 15, 1979, p. med as the To | <u>earch</u> (url to search results p 973/79 3695 own of Sexsmith. | Effective Date: Authority Date: | October 10, 1979 |
| Incorpora Municipal Status: Authority Gazette: Comment Status: | tion Histor Boundary Tow : Ord Nov : Forn Se: Forn Villa : Min Apr | ry Document Si n er in Council 15, 1979, p. med as the To nge isterial Order 30, 1929, p. | earch (url to search results p 973/79 3695 own of Sexsmith. | Effective Date: Authority Date: <u>Effective Date</u> : | October 10, 1979 April 12, 1929 |

The Municipal Profiles are a compilation of statistical, financial, and other information about municipalities in the Province of Alberta. The information is based on reports submitted and data made available to Alberta Municipal Affairs as of today. The Ministry is not responsible for the accuracy of the information. Users are encouraged to verify the accuracy of the information contained in the Municipal Profiles before relving on it



Contacts Profile

Created on 6/27/2025 12:49:30PM

Town of Sexsmith

Web Site: <u>www.sexsmith.ca</u> Email: reception@sexsmith.ca

Hours of Operation:

8:30am-4:30pm Mon-Fri

Mayor

Kate Potter Email: mayorpotter@sexsmith.ca

Councillors

Bruce Black Kenneth Hildebrand Daycie Bohning Jonathan Siggelkow Clinton Froehlick Dennis Stredulinsky

Chief Administrative Officer

Rachel Wueschner Email: admin@sexsmith.ca

MLA & Constituency

Ron Wiebe, Grande Prairie-Wapiti

The Municipal Profiles are a compilation of statistical, financial, and other information about municipalities in the Province of Alberta. The information is based on reports submitted and data made available to Alberta Municipal Affairs as of today. The Ministry is not responsible for the accuracy of the information. Users are encouraged to verify the accuracy of the information contained in the Municipal Profiles before relying on it

Municipal Code: 0281

PO Box 420 Sexsmith, AB T0H 3C0 Phone: 780-568-3681 Fax: 780-568-2200



Statistics Profile Created on 6/27/2025 12:51:04PM

Town of Sexsmith

Municipal Code:0281

Membership in regional services commissions

(None)

| | <u>2021</u> | <u>2020</u> | <u>2019</u> | <u>2018</u> | <u>2017</u> |
|--|-------------|-------------|-------------|-------------|-------------|
| Population | | | 2,620 | 2,620 | 2,620 |
| Total Full-Time Municipal Positions | 11 | 11 | 11 | 13 | 14 |
| Total Area of Municipality (Hectares) | 1,315.0 | 1,315.0 | 1,315.0 | 1,295.0 | 1,295.0 |
| Number of Hamlets (Specialized Municipalities & Municipal Districts Only) | | | | | |
| Length of all Open Roads Maintained (Kilometers) | 29.38 | 29.38 | 29.38 | 29.38 | 29.38 |
| Water Mains Length (Kilometers) | 25.23 | 25.04 | 25.04 | 25.04 | 24.90 |
| Wastewater Mains Length (Kilometers) | 19.96 | 19.76 | 19.76 | 19.76 | 19.31 |
| Storm Drainage Mains Length (Kilometers) | 1.41 | 1.41 | 1.41 | 1.41 | 1.41 |
| Number of Residences (Summer Villages Only) | | | | | |
| Number of Dwelling Units | 995 | 992 | 991 | 984 | 980 |

herta

Created on 6/27/2025 12:52:56PM

Town of Sexsmith

2021 2020 <u>2019</u> Assets \$5,707,232 \$5,477,090 \$6,489,485 Cash and Temporary Investments Taxes & Grants in Place of Taxes Receivable Current 129,585 154,922 213,230 Arrears 61,931 294,251 54,412 0 0 0 Allowance 306,773 **Receivable From Other Governments** 149,869 950,847 0 Loans Receivable 0 0 Trade and Other Receivables 852,537 683,283 556,292 **Debt Charges Recoverable** 0 0 0 Inventories Held for Resale Land 76,223 76,223 0 Other 0 0 0 0 0 12,561,719 Long Term Investments 2,675 2.675 0 Other Current Assets Other Long Term Assets 14,826,691 13,570,898 114,260 **Total Financial Assets** \$21,963,647 \$21,421,606 \$19,927,850 Liabilities \$0 \$0 \$0 **Temporary Loans Payable** Payable to Other Governments 0 0 0 240,614 530,505 232,239 Accounts Payable & Accrued Liabilities **Deposit Liabilities** 0 0 0 **Deferred Revenue** 828,352 1,706,337 1,773,298 Long Term Debt 1,258,053 1,474,412 1,965,509 Other Current Liabilities 22,410 58,368 0 157,471 Other Long Term Liabilities 0 0 **Total Liabilities** \$2,349,429 \$3,769,622 \$4,128,517 \$19,614,218 \$17,651,984 \$15,799,333 Net Financial Assets (Net Debt) **Non-Financial Assets** \$23,905,737 \$23,626,644 \$23,196,411 **Tangible Capital Assets** Inventory for Consumption 0 0 0 16,229 6.988 Prepaid Expenses 8,279 **Total Non-Financial Assets** \$23,921,966 \$23,633,632 \$23,280,913 **Accumulated Surplus** \$43,536,184 \$41,285,616 \$39,080,246

The Municipal Profiles are a compilation of statistical, financial, and other information about municipalities in the Province of Alberta. The information is based on reports submitted and data made available to Alberta Municipal Affairs as of today. The Ministry is not responsible for the accuracy of the information. Users are encouraged to verify the accuracy of the information contained in the Municipal Profiles before relving on it

Municipal Code: 0281



Created on 6/27/2025 12:52:56PM

| Town of Sexsmith | | Μι | unicipal Code: 0281 |
|-----------------------------------|-------------|-------------|---------------------|
| Accumulated Surplus | <u>2021</u> | <u>2020</u> | <u>2019</u> |
| Unrestricted Surplus | 2,667,641 | 3,084,606 | 3,822,195 |
| Restricted Surplus | 18,220,859 | 16,048,778 | 14,026,946 |
| Equity in Tangible Capital Assets | 22,647,684 | 22,152,232 | 21,231,105 |

| | <u>2021</u> | <u>2020</u> | <u>2019</u> |
|------------------------|-------------|-------------|-------------|
| Debt Limit Information | | | |
| Debt limit | 7,156,951 | 7,201,188 | 7,100,213 |
| Actual debt | 1,258,053 | 1,474,412 | 1,965,509 |
| Debt servicing limit | 1,192,825 | 1,200,198 | 1,183,369 |
| Actual servicing | 269,722 | 269,722 | 406,876 |
| | | | |
| Education Taxes | 920,183 | 880,692 | 856,198 |

lberta Government

Property Tax Rates Profile

Created on 6/27/2025 12:53:46PM

Municipal Code:

Property Tax Rates (expressed in mills)

1berta Government

Assessment Profile

Created on 6/27/2025 12:55:03PM

| Town of Sexsmith | | | Municipal Code: 0281 |
|---|-----------------------------|----------------------------|----------------------|
| | <u>2024</u> | <u>2023</u> | <u>2022</u> |
| Equalized Assessment | | | |
| Residential | \$265,654,551 | \$264,925,634 | \$259,637,067 |
| Farmland | 424,400 | 426,390 | 426,550 |
| Non-residential | 43,148,663 | 49,600,421 | 48,654,014 |
| Non-residential linear | 8,024,250 | 6,844,080 | 6,714,020 |
| Non-residential railway | 0 | 0 | 0 |
| Non-res. co-generating M&E | 0 | 0 | 0 |
| Machinery and equipment | 545,600 | 965,690 | 979,840 |
| Total = | \$317,797,464 | \$322,762,215 | \$316,411,491 |
| Equalized municipal tax rates* | 0 | 0 | 0.0089 |
| * The formula is to divide prior year's Municipal | Property Taxes by current y | year's Total Equalized Ass | essment |
| Assessment Statistics | | | |
| Total assessment services cost | \$0 | \$0 | \$0 |
| Number of Asst. Complaints Heard by Assessment Review Board | 0 | 0 | 0 |

| Abe | Ha ment | | tion and History P ed on 6/27/2025 12:47:3 | | |
|---|---|---|--|--|-----------------------------------|
| Town of | Slave | Lake | | | Municipal Code: 02 |
| Location D | escription | n <u>View L</u> | ocation Map (url to the po | f location map) | |
| Fwp 72 | Rge 5 | Mer W5 | | Longitude 114°46' | Latitude 55°17' |
| | | • | of Lesser Slave River No. | - | |
| Incorporati Municipal E | on Histor | y Document Searc | of Lesser Slave River No. <u>ch</u> (url to search results pa | 124 age of Annexation PDF's) | August 02, 1965 |
| Incorporati <u>Municipal E</u> <u>Status</u> : | on Histor Soundary Tow | y Document Searc | <u>ch</u> (url to search results pa | 124 age of Annexation PDF's) <u>Effective Date</u> : | August 02, 1965 July 27, 1965 |
| Incorporati <u>Municipal E</u> <u>Status</u> : <u>Authority</u> : | on Histor Boundary Tow Orde | y Document Searc | <u>ch</u> (url to search results pa 15/65 | 124 age of Annexation PDF's) | • |
| Incorporati <u>Municipal E</u> <u>Status</u> : <u>Authority</u> : <u>Gazette</u> : | on Histor Coundary Tow Orde Aug | y Document Searc n er in Council 13 ⁻¹ 14, 1965, p. 15 | <u>ch</u> (url to search results pa 15/65 | 124 age of Annexation PDF's) <u>Effective Date</u> : | • |
| Incorporati | on Histor Coundary Tow Orde Aug | y Document Searc n er in Council 13 ⁻¹ 14, 1965, p. 15 ⁻¹ ned as the Towr | <u>ch</u> (url to search results pa 15/65 73 | 124 age of Annexation PDF's) <u>Effective Date</u> : | July 27, 1965 |
| Incorporati <u>Municipal E</u> <u>Status</u> : <u>Authority</u> : <u>Gazette</u> : <u>Comments</u> | on Histor Coundary Tow Orde Aug : Forr ; Forr Villa Mini | y Document Searce n er in Council 13 ⁷ 14, 1965, p. 15 ⁷ ned as the Town ge sterial Order | <u>ch</u> (url to search results pa 15/65 73 n of Slave Lake. | 124 age of Annexation PDF's) <u>Effective Date</u> : <u>Authority Date</u> : | • |
| Incorporati Municipal E Status: Authority: Gazette: Comments Status: | on Histor Coundary Tow Orde Aug : Forr : Forr Villa Mini Jan | y Document Searce n er in Council 13 ⁷ 14, 1965, p. 15 ⁷ ned as the Town ge sterial Order 31, 1961, p. 154 | <u>ch</u> (url to search results pa 15/65 73 n of Slave Lake. | 124 age of Annexation PDF's) <u>Effective Date</u> : <u>Authority Date</u> : <u>Effective Date</u> : | July 27, 1965 January 01, 1961 |

The Municipal Profiles are a compilation of statistical, financial, and other information about municipalities in the Province of Alberta. The information is based on reports submitted and data made available to Alberta Municipal Affairs as of today. The Ministry is not responsible for the accuracy of the information. Users are encouraged to verify the accuracy of the information contained in the Municipal Profiles before relving on it



Contacts Profile

Created on 6/27/2025 12:49:31PM

Town of Slave Lake

Municipal Code: 0284

Fax: 780-849-2633

Slave Lake, AB T0G 2A0 Phone: 780-849-8000

PO Box 1030

Web Site: www.slavelake.ca

Email: town@slavelake.ca

Hours of Operation: 8:15am-noon, 1:00pm-4:15pm

Mayor Francesca Alexandra Ward Email: mayor@slavelake.ca

Councillors

Andrew Achoba Vacant Steven Adams Vacant **Kimberly Hughes**

Interim Chief Administrative Officer

Alex Pavcek Email: alex.pavcek@slavelake.ca

MLA & Constituency

Scott Sinclair, Lesser Slave Lake



Statistics Profile Created on 6/27/2025 12:51:04PM

Town of Slave Lake

Municipal Code:0284

Membership in regional services commissions

Lesser Slave Lake Regional Waste Management Services Commission

Slave Lake Airport Services Commission

| | <u>2021</u> | <u>2020</u> | <u>2019</u> | <u>2018</u> | <u>2017</u> |
|--|-------------|-------------|-------------|-------------|-------------|
| Population | | | 6,651 | 6,651 | 6,651 |
| Total Full-Time Municipal Positions | 73 | 67 | 67 | 66 | 66 |
| Total Area of Municipality (Hectares) | 1,511.0 | 1,511.0 | 1,511.0 | 1,515.0 | 1,515.0 |
| Number of Hamlets (Specialized Municipalities & Municipal Districts Only) | | | | | |
| Length of all Open Roads Maintained (Kilometers) | 50.60 | 50.60 | 50.60 | 50.60 | 50.60 |
| Water Mains Length (Kilometers) | 51.20 | 51.20 | 51.20 | 51.20 | 51.20 |
| Wastewater Mains Length (Kilometers) | 45.70 | 45.70 | 45.70 | 45.70 | 45.70 |
| Storm Drainage Mains Length (Kilometers) | 9.80 | 9.80 | 9.80 | 9.80 | 9.80 |
| Number of Residences (Summer Villages Only) | | | | | |
| Number of Dwelling Units | 2,683 | 2,274 | 2,274 | 2,574 | 2,574 |



Created on 6/27/2025 12:52:56PM

Town of Slave Lake

<u>2021</u> 2020 <u>2019</u> Assets \$10,253,179 \$7,631,053 \$9,270,873 Cash and Temporary Investments Taxes & Grants in Place of Taxes Receivable Current 550,226 594,313 460,745 Arrears 746,762 217,576 155,158 (637, 414)(54.089)(10,000)Allowance **Receivable From Other Governments** 0 0 0 0 0 0 Loans Receivable Trade and Other Receivables 4,839,842 4,931,732 4,731,936 **Debt Charges Recoverable** 0 0 0 Inventories Held for Resale Land 0 0 0 Other 202,426 0 0 10,622,772 10,505,048 10,296,322 Long Term Investments 0 0 0 Other Current Assets 115,263 Other Long Term Assets 115,263 115,263 **Total Financial Assets** \$26,490,630 \$24,143,322 \$25,020,297 Liabilities \$523,985 \$0 **Temporary Loans Payable** \$523,985 Payable to Other Governments 0 0 0 2,122,824 3,531,845 5,390,138 Accounts Payable & Accrued Liabilities **Deposit Liabilities** 304,869 369,275 378,480 **Deferred Revenue** 6,578,467 5,308,869 7,248,513 Long Term Debt 25,920,793 28,542,105 29,997,406 Other Current Liabilities 0 0 0 350,898 377,681 421,202 Other Long Term Liabilities **Total Liabilities** \$35,801,836 \$38,653,760 \$43,435,739 \$(9,311,206) \$(14,510,438) \$(18,415,442) Net Financial Assets (Net Debt) **Non-Financial Assets** \$155,234,920 \$156,635,342 \$155,760,933 **Tangible Capital Assets** Inventory for Consumption 287,940 324,751 322,999 Prepaid Expenses 0 0 0 **Total Non-Financial Assets** \$155,522,860 \$156,960,093 \$156,083,932 **Accumulated Surplus** \$146,211,654 \$142,449,655 \$137,668,490

The Municipal Profiles are a compilation of statistical, financial, and other information about municipalities in the Province of Alberta. The information is based on reports submitted and data made available to Alberta Municipal Affairs as of today. The Ministry is not responsible for the accuracy of the information. Users are encouraged to verify the accuracy of the information contained in the Municipal Profiles before relving on it

Municipal Code: 0284



Created on 6/27/2025 12:52:56PM

| Town of Slave Lake | | Μ | unicipal Code: 0284 |
|-----------------------------------|-------------|-------------|---------------------|
| | <u>2021</u> | <u>2020</u> | <u>2019</u> |
| Accumulated Surplus | | | |
| Unrestricted Surplus | 2,485,594 | 1,984,189 | 1,587,980 |
| Restricted Surplus | 14,411,933 | 12,372,229 | 10,316,983 |
| Equity in Tangible Capital Assets | 129,314,127 | 128,093,237 | 125,763,527 |

| | <u>2021</u> | <u>2020</u> | <u>2019</u> |
|------------------------|-------------|-------------|-------------|
| Debt Limit Information | | | |
| Debt limit | 34,455,113 | 32,925,050 | 35,546,250 |
| Actual debt | 13,258,579 | 15,823,596 | 14,017,390 |
| Debt servicing limit | 5,742,519 | 5,487,508 | 5,924,375 |
| Actual servicing | 1,254,174 | 7,874,326 | 7,910,691 |
| | | | |
| Education Taxes | 2,458,102 | 2,508,445 | 2,678,413 |

lberta Government

Property Tax Rates Profile

Created on 6/27/2025 12:53:46PM

Municipal Code:

Property Tax Rates (expressed in mills)

Assessment Profile

1berta

Government

Created on 6/27/2025 12:55:03PM

| Town of Slave Lake | | | Municipal Code: 0284 |
|---|---------------------------|----------------------------|----------------------|
| | <u>2024</u> | <u>2023</u> | <u>2022</u> |
| Equalized Assessment | | | |
| Residential | \$636,634,411 | \$620,063,330 | \$611,827,508 |
| Farmland | 2,710 | 2,710 | 2,710 |
| Non-residential | 239,391,125 | 232,826,085 | 225,719,382 |
| Non-residential linear | 13,197,970 | 12,599,560 | 12,321,730 |
| Non-residential railway | 0 | 0 | 0 |
| Non-res. co-generating M&E | 0 | 0 | 0 |
| Machinery and equipment | 0 | 0 | 0 |
| Total = | \$889,226,216 | \$865,491,685 | \$849,871,330 |
| Equalized municipal tax rates* | 0 | 0 | 0.0106 |
| * The formula is to divide prior year's Municipal | Property Taxes by current | vear's Total Equalized Ass | sessment |
| Assessment Statistics | | | |
| Total assessment services cost | \$0 | \$0 | \$0 |
| Number of Asst. Complaints Heard by Assessment Review Board | 0 | 0 | 0 |

| Govern | nment | (| Created on 6/27/2025 12:47:36PM | | |
|---|--|---|---|---|--|
| Town o | f Smok | ky Lake |) | | Municipal Code: 02 |
| Location D | escriptio | n | View Location Map (url to the pdf locati | on map) | |
| Twp | Rge | Mer | | Longitude | Latitude |
| 59 | 17 | W4 | | 112°28' | 54°7' |
| ncorporat | ion Histo | ry | - | Annexation PDF's) | |
| Incorporat | ion Histo Boundary | ry Documen | e County n <u>t Search</u> (url to search results page of A | | February 01 1962 |
| Incorporat <u>Municipal I</u> <u>Status</u> : | ion Histo Boundary Tow | r y Documen | nt <u>Search</u> (url to search results page of A | Effective Date: | February 01, 1962 February 06, 1962 |
| Incorporat <u>Municipal I</u> <u>Status</u> : <u>Authority</u> : | ion Histo Boundary Tow Ord | r y Documen | n <u>t Search</u> (url to search results page of A | | • |
| Incorporat <u>Municipal I</u> <u>Status</u> : <u>Authority</u> : <u>Gazette</u> : | ion Histo Boundary Tow Ord Feb | ry Documen 'n er in Cour . 15, 1962 | n <u>t Search</u> (url to search results page of A | Effective Date: | • |
| Incorporat <u>Municipal I</u> <u>Status</u> : <u>Authority</u> : <u>Gazette</u> : <u>Comments</u> | ion Histo Boundary Tow Ord Feb | ry Documen n er in Cour . 15, 1962 med as th | n <u>t Search</u> (url to search results page of A ncil 162/62 2, p. 294 | Effective Date: | February 01, 1962 February 06, 1962 March 26, 1923 |
| Rural neig Incorporat <u>Municipal I</u> <u>Status</u> : <u>Authority</u> : <u>Gazette</u> : <u>Comments</u> <u>Status</u> : <u>Authority</u> : | ion Histor Boundary Tow Ord Feb <u>s</u> : Forr Villa | ry Documen n er in Cour . 15, 1962 med as th | n <mark>t Search</mark> (url to search results page of A ncil 162/62 2, p. 294 e Town of Smoky Lake. | Effective Date: Authority Date: | February 06, 1962 |
| Incorporat Municipal I Status: Authority: Gazette: Comment: Status: | ion Histor Boundary Tow Ord Feb <u>s</u> : Forr Villa Mini Apr | ry Documen er in Cour . 15, 1962 med as th age isterial Or 14, 1923, | n <u>t Search</u> (url to search results page of A ncil 162/62 2, p. 294 e Town of Smoky Lake. | Effective Date: Authority Date: Effective Date: | February 06, 1962 March 26, 1923 |



Contacts Profile

Created on 6/27/2025 12:49:31PM

Town of Smoky Lake

Web Site: <u>www.smokylake.ca</u> Email: town@smokylake.ca

Hours of Operation: 8:30am to 4:00pm Mon-Fri

Mayor Amy Cherniwchan Email: amy@smokylake.ca

Councillors

Evelynne Kobes Vacant Mel Morton

Marianne Prockiw-Zarusky

Interim Chief Administrative Officer

Crystal Bryks Email: finance@smokylake.ca

MLA & Constituency

Glenn van Dijken, Athabasca-Barrhead-Westlock

The Municipal Profiles are a compilation of statistical, financial, and other information about municipalities in the Province of Alberta. The information is based on reports submitted and data made available to Alberta Municipal Affairs as of today. The Ministry is not responsible for the accuracy of the information. Users are encouraged to verify the accuracy of the information contained in the Municipal Profiles before relying on it

Municipal Code: 0285

PO Box 460 Smoky Lake, AB T0A 3C0 Phone: 780-656-3674 Fax: 780-656-3675



Statistics Profile Created on 6/27/2025 12:51:05PM

Town of Smoky Lake

Municipal Code:0285

Membership in regional services commissions

Capital Region Assessment Services Commission

Evergreen Regional Waste Management Services Commission

Highway 28/63 Regional Water Services Commission

| | <u>2021</u> | <u>2020</u> | <u>2019</u> | <u>2018</u> | <u>2017</u> |
|--|-------------|-------------|-------------|-------------|-------------|
| Population | | | 964 | 964 | 964 |
| Total Full-Time Municipal Positions | 9 | 9 | 7 | 7 | 7 |
| Total Area of Municipality (Hectares) | 412.0 | 412.0 | 412.0 | 389.0 | 389.0 |
| Number of Hamlets (Specialized Municipalities & Municipal Districts Only) | | | | | |
| Length of all Open Roads Maintained (Kilometers) | 24.00 | 24.00 | 24.00 | 24.00 | 24.00 |
| Water Mains Length (Kilometers) | 20.00 | 20.00 | 20.00 | 20.00 | 20.00 |
| Wastewater Mains Length (Kilometers) | 13.00 | 13.00 | 13.00 | 13.00 | 13.00 |
| Storm Drainage Mains Length (Kilometers) | 5.00 | 5.00 | 5.00 | 5.00 | 5.00 |
| Number of Residences (Summer Villages Only) | | | | | |
| Number of Dwelling Units | 464 | 464 | 451 | 451 | 450 |



Created on 6/27/2025 12:52:56PM

Town of Smoky Lake

Municipal Code: 0285

| Accesta | <u>2021</u> | <u>2020</u> | <u>2019</u> |
|---|---------------------------------|-------------|-------------|
| Assets | \$2,003,924 | \$2,045,942 | \$2,239,845 |
| Cash and Temporary Investments Taxes & Grants in Place of Taxes Receivable | ψ 2 ,003,32 4 | ψ2,040,942 | φ2,209,040 |
| | 124,117 | 134,640 | 230,184 |
| Current Arrears | 93,871 | 71,006 | 179,368 |
| Allowance | 93,871 | 0 | 0 |
| Receivable From Other Governments | 1,228,774 | 508,802 | 189,245 |
| Loans Receivable | 256,286 | 0 | 00,240 |
| Trade and Other Receivables | 379,959 | 272,263 | 267,928 |
| Debt Charges Recoverable | 0 | 0 | 0 |
| Inventories Held for Resale | · | · · | · |
| Land | 0 | 0 | 81,814 |
| Other | 0 | 0 | 0 |
| Long Term Investments | 0 | 281,967 | 258,061 |
| Other Current Assets | 0 | 0 | 0 |
| Other Long Term Assets | 0 | 0 | 0 |
| - Total Financial Assets | \$4,086,931 | \$3,314,620 | \$3,446,445 |
| Liabilities | | | . , , |
| Temporary Loans Payable | \$0 | \$0 | \$0 |
| Payable to Other Governments | 0 | 0 | 0 |
| Accounts Payable & Accrued Liabilities | 581,830 | 449,861 | 419,487 |
| Deposit Liabilities | 50 | 10,060 | 10,050 |
| Deferred Revenue | 1,030,010 | 913,149 | 960,026 |
| Long Term Debt | 548,745 | 388,324 | 464,668 |
| Other Current Liabilities | 0 | 0 | 0 |
| Other Long Term Liabilities | 39,950 | 39,950 | 63,935 |
| Total Liabilities | \$2,200,585 | \$1,801,344 | \$1,918,166 |
| Net Financial Assets (Net Debt) | \$1,886,346 | \$1,513,276 | \$1,528,279 |
| Non-Financial Assets | | | |
| Tangible Capital Assets | \$8,737,216 | \$8,316,378 | \$7,873,157 |
| Inventory for Consumption | 106,211 | 66,147 | 72,868 |
| Prepaid Expenses | 20,760 | 29,019 | 48,687 |
| Total Non-Financial Assets | \$8,864,187 | \$8,411,544 | \$7,994,712 |
| Accumulated Surplus | \$10,750,533 | \$9,924,820 | \$9,522,991 |



Created on 6/27/2025 12:52:56PM

| Town of Smoky Lake | | Mu | nicipal Code: 0285 |
|-----------------------------------|-------------|-------------|--------------------|
| Accumulated Surplus | <u>2021</u> | <u>2020</u> | <u>2019</u> |
| Unrestricted Surplus | 573,474 | 496,821 | 614,557 |
| Restricted Surplus | 1,988,588 | 1,499,945 | 1,499,945 |
| Equity in Tangible Capital Assets | 8,188,471 | 7,928,054 | 7,408,489 |

| | <u>2021</u> | <u>2020</u> | <u>2019</u> |
|------------------------|-------------|-------------|-------------|
| Debt Limit Information | | | |
| Debt limit | 5,956,772 | 5,037,749 | 5,284,956 |
| Actual debt | 548,745 | 388,324 | 464,668 |
| Debt servicing limit | 992,795 | 839,625 | 880,826 |
| Actual servicing | 68,018 | 75,808 | 88,835 |
| | | | |
| Education Taxes | 250,955 | 259,812 | 265,116 |

lberta Government

Property Tax Rates Profile

Created on 6/27/2025 12:53:46PM

Municipal Code:

Property Tax Rates (expressed in mills)

Assessment Profile

1berta

Government

Created on 6/27/2025 12:55:04PM

| Town of Smoky Lake | | Ν | Junicipal Code: 0285 |
|--|-----------------------------|----------------------------|----------------------|
| | <u>2024</u> | <u>2023</u> | <u>2022</u> |
| Equalized Assessment | | | |
| Residential | \$76,894,471 | \$75,787,651 | \$68,898,288 |
| Farmland | 95,100 | 95,100 | 97,400 |
| Non-residential | 16,790,213 | 16,608,863 | 16,384,940 |
| Non-residential linear | 3,074,350 | 2,906,710 | 2,884,670 |
| Non-residential railway | 0 | 0 | 0 |
| Non-res. co-generating M&E | 0 | 0 | 0 |
| Machinery and equipment | 34,300 | 32,200 | 31,400 |
| Total | \$96,888,434 | \$95,430,524 | \$88,296,698 |
| Equalized municipal tax rates* | 0 | 0 | 0.0114 |
| * The formula is to divide prior year's Municipal F | Property Taxes by current y | ear's Total Equalized Asse | essment |
| Assessment Statistics | | | |
| Total assessment services cost | \$0 | \$0 | \$0 |
| Number of Asst. Complaints Heard by Assessment Review Board | 0 | 0 | 0 |

| Alb. Gove | ente | | Location and History Pro Created on 6/27/2025 12:47:36F | | |
|--|---|--|---|--|--|
| Town o | of Spirit | River | | | Municipal Code: 02 |
| Location | Descriptio | า | View Location Map (url to the pdf lo | ocation map) | |
| Twp 78 | Rge 6 | Mer W6 | | Longitude 118°50' | Latitude 55°47' |
| ncorpora | ation Histor | У | District of Spirit River No. 133 | | |
| Incorpora Municipal | ation Histor | 'y Docume | District of Spirit River No. 133 nt Search (url to search results page | | September 18, 1951 |
| Incorpora <u>Municipal</u> <u>Status</u> : | ation Histor Boundary Tow | y Docume n | | e of Annexation PDF's) <u>Effective Date</u> : <u>Authority Date</u> : | September 18, 1951 September 18, 1951 |
| Incorpora <u>Municipal</u> <u>Status</u> : <u>Authority</u> | ation Histor Boundary Tow <u>r</u> : Proc | y Docume n clamation | nt <u>Search</u> (url to search results page | Effective Date: | • |
| Incorpora <u>Municipal</u> <u>Status</u> : <u>Authority</u> <u>Gazette</u> : | ation Histor Boundary Tow <u>(</u> : Proc | y Docume n clamation 29, 195 | nt Search (url to search results page n Order in Council 1330/51 | Effective Date: | • |
| Incorpora <u>Municipal</u> <u>Status</u> : <u>Authority</u> <u>Gazette</u> : <u>Commen</u> | ation Histor Boundary Tow <u>(</u> : Proc | y Docume n clamation 29, 195 ned as t | n <u>t Search</u> (url to search results page n Order in Council 1330/51 1, p. 1301 | Effective Date: | • |
| Incorpora | ation Histor Boundary Tow <u>(</u> : Proc Sep <u>ts</u> : Forr Villa | y Docume n clamation 29, 195 ned as t | nt <u>Search</u> <i>(url to search results page</i> n Order in Council 1330/51 1, p. 1301 he Town of Spirit River. | Effective Date: Authority Date: | September 18, 1951 |
| Incorpora <u>Municipal</u> <u>Status</u> : <u>Authority</u> <u>Gazette</u> : <u>Commen</u> <u>Status</u> : | tion Histor Boundary Tow <u>c</u> : Proo Sep <u>ts</u> : Forr <u>ts</u> : Forr Villa <u>c</u> : Mini Jun | Docume n clamation 29, 195 ned as t ge sterial C 30, 1916 | nt <u>Search</u> <i>(url to search results page</i> n Order in Council 1330/51 1, p. 1301 he Town of Spirit River. | Effective Date: Authority Date: Effective Date: | September 18, 1951 June 13, 1916 |

The Municipal Profiles are a compilation of statistical, financial, and other information about municipalities in the Province of Alberta. The information is based on reports submitted and data made available to Alberta Municipal Affairs as of today. The Ministry is not responsible for the accuracy of the information. Users are encouraged to verify the accuracy of the information contained in the Municipal Profiles before relving on it



Contacts Profile

Created on 6/27/2025 12:49:31PM

Town of Spirit River

Web Site: www.townofspiritriver.ca

Email: clerk@townofspiritriver.ca

Hours of Operation:

9:00am-12:00pm, 1:00pm-5:00pm Mon-Fri

Mayor

Tammy Yaremko Email: tyaremko@townofspiritriver.ca

Councillors

Harry Ezio Denise Skoworodko

Wayne Meyer Brenda Stanich James Nicholson Robert James Thomas

Chief Administrative Officer

Steve Jack Email: cao@townofspiritriver.ca

MLA & Constituency

Honourable Todd Loewen, Central Peace-Notley

The Municipal Profiles are a compilation of statistical, financial, and other information about municipalities in the Province of Alberta. The information is based on reports submitted and data made available to Alberta Municipal Affairs as of today. The Ministry is not responsible for the accuracy of the information. Users are encouraged to verify the accuracy of the information contained in the Municipal Profiles before relying on it

Municipal Code: 0289

PO Box 130 Spirit River, AB T0H 3G0 **Phone:** 780-864-3998 **Fax:** 780-864-3433



Statistics Profile

Created on 6/27/2025 12:51:05PM

Town of Spirit River

Municipal Code:0289

Membership in regional services commissions

Central Peace Fire and Rescue Commission

Central Peace Regional Waste Management Commission

| | <u>2021</u> | <u>2020</u> | <u>2019</u> | <u>2018</u> | <u>2017</u> |
|--|-------------|-------------|-------------|-------------|-------------|
| Population | | | 995 | 995 | 995 |
| Total Full-Time Municipal Positions | 8 | 8 | 8 | 8 | 8 |
| Total Area of Municipality (Hectares) | 327.0 | 327.0 | 327.0 | 228.0 | 228.0 |
| Number of Hamlets (Specialized Municipalities & Municipal Districts Only) | | | | | |
| Length of all Open Roads Maintained (Kilometers) | 18.00 | 18.00 | 18.00 | 18.00 | 18.00 |
| Water Mains Length (Kilometers) | 12.00 | 12.00 | 12.00 | 12.00 | 12.00 |
| Wastewater Mains Length (Kilometers) | 12.00 | 12.00 | 12.00 | 12.00 | 12.00 |
| Storm Drainage Mains Length (Kilometers) | 1.00 | 1.00 | 1.00 | 1.00 | 1.00 |
| Number of Residences (Summer Villages Only) | | | | | |
| Number of Dwelling Units | 456 | 456 | 456 | 456 | 456 |

herta

Created on 6/27/2025 12:52:57PM

Town of Spirit River

2021 2020 <u>2019</u> Assets \$5,907,671 \$5,452,123 \$4,841,553 Cash and Temporary Investments Taxes & Grants in Place of Taxes Receivable Current 143,037 144,862 155,981 Arrears 162,857 170,773 161,590 (88.029)(67,741)(5,716)Allowance **Receivable From Other Governments** 1,581,020 794,632 16,309 Loans Receivable 0 0 0 Trade and Other Receivables 1,058,818 1,138,861 1,262,811 **Debt Charges Recoverable** 0 0 0 Inventories Held for Resale Land 395.839 446,961 446,961 Other 52,508 22,380 21,655 630,067 640,465 611,879 Long Term Investments 0 0 0 Other Current Assets 0 0 0 Other Long Term Assets **Total Financial Assets** \$8,743,316 \$7,513,023 \$9,843,788 Liabilities \$0 \$0 \$0 **Temporary Loans Payable** Payable to Other Governments 0 0 71,457 1,501,946 483,562 200,151 Accounts Payable & Accrued Liabilities **Deposit Liabilities** 45,310 44,830 42,690 **Deferred Revenue** 1,621,684 1,143,843 498,982 Long Term Debt 735.821 791.884 852,168 Other Current Liabilities 0 0 0 Other Long Term Liabilities 3,575 3,575 3,575 **Total Liabilities** \$3,908,336 \$2,467,694 \$1,669,023 \$5,935,452 \$6,275,622 \$5,844,000 Net Financial Assets (Net Debt) **Non-Financial Assets Tangible Capital Assets** \$20,348,149 \$16,151,570 \$15,183,405 Inventory for Consumption 0 0 0 105,426 112,332 Prepaid Expenses 124,778 **Total Non-Financial Assets** \$20,453,575 \$16,263,902 \$15,308,183 **Accumulated Surplus** \$26,389,027 \$22,539,524 \$21,152,183

The Municipal Profiles are a compilation of statistical, financial, and other information about municipalities in the Province of Alberta. The information is based on reports submitted and data made available to Alberta Municipal Affairs as of today. The Ministry is not responsible for the accuracy of the information. Users are encouraged to verify the accuracy of the information contained in the Municipal Profiles before relving on it

Municipal Code: 0289



Created on 6/27/2025 12:52:57PM

| Town of Spirit River | | Μι | inicipal Code: 0289 |
|-----------------------------------|-------------|-------------|---------------------|
| | <u>2021</u> | <u>2020</u> | <u>2019</u> |
| Accumulated Surplus | | | |
| Unrestricted Surplus | 5,009,188 | 4,493,433 | 4,212,896 |
| Restricted Surplus | 1,207,592 | 2,083,782 | 1,961,254 |
| Equity in Tangible Capital Assets | 20,172,247 | 15,962,309 | 14,978,033 |

| | <u>2021</u> | <u>2020</u> | <u>2019</u> |
|------------------------|-------------|-------------|-------------|
| Debt Limit Information | | | |
| Debt limit | 4,982,196 | 5,070,816 | 5,468,106 |
| Actual debt | 735,821 | 791,884 | 852,168 |
| Debt servicing limit | 830,366 | 845,136 | 911,351 |
| Actual servicing | 86,358 | 86,358 | 93,229 |
| | | | |
| Education Taxes | 248,500 | 249,754 | 247,645 |

lberta Government

Property Tax Rates Profile

Created on 6/27/2025 12:53:46PM

Municipal Code:

Property Tax Rates (expressed in mills)



1berta

Government

Created on 6/27/2025 12:55:04PM

| Town of Spirit River | | Ν | Iunicipal Code: 0289 |
|---|-----------------------------|----------------------------|----------------------|
| | <u>2024</u> | <u>2023</u> | <u>2022</u> |
| Equalized Assessment | | | |
| Residential | \$64,990,512 | \$68,132,943 | \$68,288,099 |
| Farmland | 52,240 | 52,240 | 52,240 |
| Non-residential | 16,642,836 | 17,323,213 | 16,932,673 |
| Non-residential linear | 3,400,640 | 3,208,960 | 3,221,810 |
| Non-residential railway | 0 | 0 | 0 |
| Non-res. co-generating M&E | 0 | 0 | 0 |
| Machinery and equipment | 13,900 | 13,040 | 12,740 |
| Total = | \$85,100,128 | \$88,730,396 | \$88,507,562 |
| Equalized municipal tax rates* | 0 | 0 | 0.0150 |
| * The formula is to divide prior year's Municipal | Property Taxes by current y | ear's Total Equalized Asse | essment |
| Assessment Statistics | | | |
| Total assessment services cost | \$0 | \$0 | \$0 |
| Number of Asst. Complaints Heard by Assessment Review Board | 0 | 0 | 0 |

| Govern | iment | | Location and History Profile Created on 6/27/2025 12:47:36PM | • | |
|---|---|---|---|---|--|
| Town o | f St. Pa | aul | | | Municipal Code: 02 |
| Location D | escriptior | ו | View Location Map (url to the pdf locati | ion map) | |
| Twp 58 | Rge 9 | Mer W4 | | Longitude 111°17' | Latitude 53°59' |
| | | • | St. Paul No. 19 | | |
| Incorporati | on Histor | y y | St. Paul No. 19 In <u>Search</u> (url to search results page of) | Annexation PDF's) | |
| Incorporati | on Histor | y Documer | | Annexation PDF's) <u>Effective Date</u> : | December 15, 1936 |
| Incorporati Municipal E | on Histor Boundary I Tow Proc | y Documer n | n <u>t Search</u> (url to search results page of a Order in Council 1656/36 | | December 15, 1936 December 01, 1936 |
| Incorporati Municipal E <u>Status</u> : <u>Authority</u> : <u>Gazette</u> : | on Histor Boundary Tow Proc Dec | y Documer n lamation 15, 1936 | n <u>t Search</u> (url to search results page of A Order in Council 1656/36 5, p. 1278 | Effective Date: | |
| Incorporati <u>Municipal E</u> <u>Status</u> : <u>Authority</u> : | on Histor Boundary Tow Proc Dec | y Documer n lamation 15, 1936 | n <u>t Search</u> (url to search results page of a Order in Council 1656/36 | Effective Date: | |
| Incorporati Municipal E <u>Status</u> : <u>Authority</u> : <u>Gazette</u> : | on Histor Boundary Tow Proc Dec | y Documer n lamation 15, 1936 ted as th | n <u>t Search</u> (url to search results page of A Order in Council 1656/36 5, p. 1278 | Effective Date: | |
| Incorporati <u>Municipal E</u> <u>Status</u> : <u>Authority</u> : <u>Gazette</u> : <u>Comments</u> | on Histor Boundary I Town Proc Dec Erec Villa | y Documer n lamation 15, 1936 ted as th ge | n <u>t Search</u> (url to search results page of A Order in Council 1656/36 5, p. 1278 | Effective Date: Authority Date: | December 01, 1936 |
| Incorporati Municipal E Status: Authority: Gazette: Comments Status: | on Histor Boundary Tow Proc Dec <u>:</u> Erec Villa Orde | y Documer n lamation 15, 1936 ted as th ge | n <u>t Search</u> (url to search results page of Order in Council 1656/36 5, p. 1278 ie Town of St. Paul. ncil 518/12 | Effective Date: Authority Date: Effective Date: | December 01, 1936 June 14, 1912 |

The Municipal Profiles are a compilation of statistical, financial, and other information about municipalities in the Province of Alberta. The information is based on reports submitted and data made available to Alberta Municipal Affairs as of today. The Ministry is not responsible for the accuracy of the information. Users are encouraged to verify the accuracy of the information contained in the Municipal Profiles before relving on it



Contacts Profile

Created on 6/27/2025 12:49:32PM

Town of St. Paul

Municipal Code: 0293

St. Paul, AB T0A 3A0 Phone: 780-645-4481

Fax: 780-645-5076

PO Box 1480

Web Site: <u>www.stpaul.ca</u> Email: townhall@town.stpaul.ab.ca

Hours of Operation:

8:30am-4:30pm Mon-Fri

Mayor

Maureen Miller Email: mmiller@town.stpaul.ab.ca

Councillors

Ron Boisvert Siddharth (Sid) Sood Brad Eamon Nathan Taylor Norm Noel Gary Ward

Chief Administrative Officer

Steven Jeffery Email: sjeffery@town.stpaul.ab.ca

MLA & Constituency

Scott Cyr, Bonnyville-Cold Lake-St. Paul



Statistics Profile Created on 6/27/2025 12:51:05PM

Town of St. Paul

Municipal Code:0293

Membership in regional services commissions

Evergreen Regional Waste Management Services Commission

| | <u>2021</u> | <u>2020</u> | <u>2019</u> | <u>2018</u> | <u>2017</u> |
|--|-------------|-------------|-------------|-------------|-------------|
| Population | | | 5,963 | 5,963 | 5,963 |
| Total Full-Time Municipal Positions | 67 | 67 | 66 | 67 | 64 |
| Total Area of Municipality (Hectares) | 1,026.0 | 1,026.0 | 1,026.0 | 1,024.0 | 1,024.0 |
| Number of Hamlets (Specialized Municipalities & Municipal Districts Only) | | | | | |
| Length of all Open Roads Maintained (Kilometers) | 74.06 | 74.06 | 74.06 | 74.06 | 74.06 |
| Water Mains Length (Kilometers) | 71.85 | 71.85 | 71.85 | 71.85 | 71.85 |
| Wastewater Mains Length (Kilometers) | 51.75 | 51.75 | 51.75 | 51.75 | 51.75 |
| Storm Drainage Mains Length (Kilometers) | 30.00 | 30.00 | 30.00 | 30.00 | 30.00 |
| Number of Residences (Summer Villages Only) | | | | | |
| Number of Dwelling Units | 2,071 | | 2,348 | 2,348 | 2,346 |

nonta p

Created on 6/27/2025 12:52:57PM

Town of St. Paul

Current

Arrears

Loans Receivable

Land

Other

Other Current Assets

Long Term Investments

Allowance

Trade and Other Receivables

Debt Charges Recoverable

Inventories Held for Resale

Assets

2021 2020 2019 \$0 \$1,077,509 \$6,045,045 Cash and Temporary Investments Taxes & Grants in Place of Taxes Receivable 190,535 260,151 161,533 125,889 116,439 131,077 (12,000)(12,000)(12,000)**Receivable From Other Governments** 3,371,024 4,561,372 1,148,482 429,572 494,040 429,726 972,023 1,180,663 1,249,214 0 0 0 2,068,732 2,068,732 2,068,732 28,511 7,588 20,793 20,847 20,320 19,722 0 0 23,590

| Other Long Term Assets | 0 | 0 | 0 |
|--|---------------|---------------|---------------|
| Total Financial Assets | \$7,403,773 | \$9,744,747 | \$11,107,341 |
| Liabilities – | | | |
| Temporary Loans Payable | \$8,874 | \$0 | \$0 |
| Payable to Other Governments | 0 | 0 | 0 |
| Accounts Payable & Accrued Liabilities | 1,797,924 | 3,271,277 | 2,757,792 |
| Deposit Liabilities | 22,399 | 20,363 | 17,369 |
| Deferred Revenue | 2,801,135 | 2,302,600 | 1,128,126 |
| Long Term Debt | 9,496,219 | 10,379,894 | 9,474,119 |
| Other Current Liabilities | 9,948 | 70,468 | 0 |
| Other Long Term Liabilities | 0 | 0 | 0 |
| Total Liabilities | \$14,136,499 | \$16,044,602 | \$13,377,406 |
| Net Financial Assets (Net Debt) | \$(6,732,726) | \$(6,299,855) | \$(2,270,065) |
| Non-Financial Assets | | | |
| Tangible Capital Assets | \$78,482,803 | \$77,416,316 | \$66,361,605 |
| Inventory for Consumption | 147,296 | 171,309 | 164,816 |
| Prepaid Expenses | 104,173 | 114,420 | 111,713 |
| Total Non-Financial Assets | \$78,734,272 | \$77,702,045 | \$66,638,134 |
| Accumulated Surplus | \$72,001,546 | \$71,402,190 | \$64,368,069 |

The Municipal Profiles are a compilation of statistical, financial, and other information about municipalities in the Province of Alberta . The information is based on reports submitted and data made available to Alberta Municipal Affairs as of today. The Ministry is not responsible for the accuracy of the information. Users are encouraged to verify the accuracy of the information contained in the Municipal Profiles before relvina on it

Municipal Code: 0293



Created on 6/27/2025 12:52:57PM

| Town of St. Paul | | M | unicipal Code: 0293 |
|-----------------------------------|-------------|-------------|---------------------|
| Accumulated Surplus | <u>2021</u> | <u>2020</u> | <u>2019</u> |
| Accultulated Sulpius | | | |
| Unrestricted Surplus | 1,989,993 | 2,851,275 | 3,657,077 |
| Restricted Surplus | 724,803 | 1,147,859 | 3,386,940 |
| Equity in Tangible Capital Assets | 69,286,750 | 67,403,056 | 57,324,052 |

| | <u>2021</u> | <u>2020</u> | <u>2019</u> |
|------------------------|-------------|-------------|-------------|
| Debt Limit Information | | | |
| Debt limit | 22,514,248 | 23,354,292 | 22,652,636 |
| Actual debt | 9,196,053 | 10,013,260 | 9,044,393 |
| Debt servicing limit | 3,752,375 | 3,892,382 | 3,775,439 |
| Actual servicing | 1,095,709 | 1,095,709 | 1,000,168 |
| | | | |
| Education Taxes | 1,948,712 | 1,972,480 | 2,054,063 |

lberta Government

Property Tax Rates Profile

Created on 6/27/2025 12:53:46PM

Municipal Code:

Property Tax Rates (expressed in mills)

Aberta Government

Assessment Profile

Created on 6/27/2025 12:55:04PM

| Town of St. Paul | | | Municipal Code: 0293 |
|---|-----------------------------|----------------------------|----------------------|
| | <u>2024</u> | <u>2023</u> | <u>2022</u> |
| Equalized Assessment | | | |
| Residential | \$492,266,203 | \$486,461,518 | \$490,322,921 |
| Farmland | 89,320 | 89,890 | 89,890 |
| Non-residential | 157,309,801 | 148,919,487 | 155,447,696 |
| Non-residential linear | 9,631,320 | 9,282,130 | 9,208,560 |
| Non-residential railway | 0 | 0 | 0 |
| Non-res. co-generating M&E | 0 | 0 | 0 |
| Machinery and equipment | 543,980 | 516,640 | 455,380 |
| Total = | \$659,840,624 | \$645,269,665 | \$655,524,447 |
| Equalized municipal tax rates* | 0 | 0 | 0.0106 |
| * The formula is to divide prior year's Municipal | Property Taxes by current y | year's Total Equalized Ass | essment |
| Assessment Statistics | | | |
| Total assessment services cost | \$0 | \$0 | \$0 |
| Number of Asst. Complaints Heard by Assessment Review Board | 0 | 0 | 0 |

| Govern | nment | Created on 6/27/202 | 5 12:47:37PM | |
|--|--|---|---|------------------------------|
| Town o | f Stave | ly | | Municipal Code: 02 |
| Location D | escriptio | N <u>View Location Map</u> (ui | l to the pdf location map) | |
| Twp 14 | Rge 27 | Mer W4 | Longitude 113°38' | Latitude 50°10' |
| ncorporat | ion Histor | - | | |
| Incorporat | ion Histor | Y Document Search (url to search | No. 26 results page of Annexation PDF's) <u>Effective Date</u> : | May 25, 1912 |
| Incorporat <u>Municipal I</u> <u>Status</u> : <u>Authority</u> : | ion Histor Boundary Tow Proc | y <u>Document Search</u> (url to search n clamation Order in Council 488/ ² | results page of Annexation PDF's) <u>Effective Date</u> : | May 25, 1912 May 30, 1912 |
| Incorporat <u>Municipal I</u> <u>Status</u> : <u>Authority</u> : <u>Gazette</u> : | ion Histor Boundary Tow Proo Jun | y <u>Document Search</u> (url to search | results page of Annexation PDF's) <u>Effective Date</u> : | • |
| Incorporat <u>Municipal I</u> <u>Status</u> : | ion Histor Boundary Tow Proo Jun | Y Document Search (url to search n clamation Order in Council 488/1 15, 1912, p. 354 cted as the Town of Stavely. | results page of Annexation PDF's) <u>Effective Date</u> : | • |
| Incorporat <u>Municipal I</u> <u>Status</u> : <u>Authority</u> : <u>Gazette</u> : <u>Comments</u> | ion Histor Boundary Tow Proo Jun <u>s</u> : Erec Villa Orde | Y Document Search (url to search n clamation Order in Council 488/1 15, 1912, p. 354 cted as the Town of Stavely. | results page of Annexation PDF's) <u>Effective Date</u> : 2 <u>Authority Date</u> : | May 30, 1912 |

The Municipal Profiles are a compilation of statistical, financial, and other information about municipalities in the Province of Alberta. The information is based on reports submitted and data made available to Alberta Municipal Affairs as of today. The Ministry is not responsible for the accuracy of the information. Users are encouraged to verify the accuracy of the information contained in the Municipal Profiles before relving on it



Contacts Profile

Created on 6/27/2025 12:49:32PM

Town of Stavely

Municipal Code: 0297

Stavely, AB T0L 1Z0 Phone: 403-549-3761

PO Box 249

Fax:

Web Site: www.stavely.ca

Email: info@stavely.ca

Hours of Operation: 8:00am-4:00pm Mon-Fri

Mayor Gentry Hall Email:

Councillors

Janice Binmore Don Norby Dale Gugala Michael Varey Tim Martin Ramona Whittingham

Chief Administrative Officer

Dacia Sundquist Email: cao@stavely.ca

MLA & Constituency

Chelsae Petrovic, Livingstone-Macleod



Town of Stavely

Statistics Profile

Created on 6/27/2025 12:51:05PM

| Municipal Code:0297 |
|---------------------|

Membership in regional services commissions

Oldman River Regional Services Commission

Willow Creek Regional Waste Management Services Commission

| | <u>2021</u> | <u>2020</u> | <u>2019</u> | <u>2018</u> | <u>2017</u> |
|--|-------------|-------------|-------------|-------------|-------------|
| Population | | | 541 | 541 | 541 |
| Total Full-Time Municipal Positions | 4 | 4 | 4 | 4 | 4 |
| Total Area of Municipality (Hectares) | 177.0 | 177.0 | 177.0 | 177.4 | 177.4 |
| Number of Hamlets (Specialized Municipalities & Municipal Districts Only) | | | | | |
| Length of all Open Roads Maintained (Kilometers) | 41.62 | 41.62 | 41.62 | 41.62 | 41.62 |
| Water Mains Length (Kilometers) | 10.14 | 10.14 | 10.14 | 10.14 | 10.14 |
| Wastewater Mains Length (Kilometers) | 10.35 | 10.35 | 10.35 | 10.35 | 10.35 |
| Storm Drainage Mains Length (Kilometers) | | | | | |
| Number of Residences (Summer Villages Only) | | | | | |
| Number of Dwelling Units | 289 | 289 | 288 | 287 | 287 |



Municipal Code: 0297

Created on 6/27/2025 12:52:57PM

Town of Stavely

| Acceto | <u>2021</u> | <u>2020</u> | <u>2019</u> |
|---|-------------|-------------|-------------|
| Assets Cash and Temporary Investments | \$1,288,065 | \$1,335,517 | \$1,106,773 |
| Taxes & Grants in Place of Taxes Receivable | ψ1,200,000 | ψ1,000,017 | ψ1,100,770 |
| Current | 27,353 | 56,996 | 54,780 |
| Arrears | 4,964 | 10,483 | 22,353 |
| Allowance | 0 | 0 | 0 |
| Receivable From Other Governments | 606,610 | 366,731 | 196,532 |
| Loans Receivable | 0 | 0 | 0 |
| Trade and Other Receivables | 49,304 | 41,508 | 47,463 |
| Debt Charges Recoverable | 0 | 0 | 0 |
| Inventories Held for Resale | | | |
| Land | 435,112 | 264,972 | 264,972 |
| Other | 0 | 0 | 0 |
| Long Term Investments | 0 | 0 | 0 |
| Other Current Assets | 0 | 0 | 0 |
| Other Long Term Assets | 0 | 0 | 0 |
| Total Financial Assets | \$2,411,408 | \$2,076,207 | \$1,692,873 |
| Liabilities — | | | |
| Temporary Loans Payable | \$0 | \$0 | \$0 |
| Payable to Other Governments | 0 | 0 | 0 |
| Accounts Payable & Accrued Liabilities | 26,410 | 55,487 | 101,935 |
| Deposit Liabilities | 23,693 | 22,020 | 28,350 |
| Deferred Revenue | 983,548 | 895,576 | 594,930 |
| Long Term Debt | 279,415 | 153,116 | 180,816 |
| Other Current Liabilities | 0 | 0 | 0 |
| Other Long Term Liabilities | 0 | 0 | 0 |
| Total Liabilities | \$1,313,066 | \$1,126,199 | \$906,031 |
| Net Financial Assets (Net Debt) | \$1,098,342 | \$950,008 | \$786,842 |
| Non-Financial Assets | | | |
| Tangible Capital Assets | \$5,650,948 | \$5,793,003 | \$5,992,371 |
| Inventory for Consumption | 0 | 0 | 0 |
| Prepaid Expenses | 0 | 0 | 0 |
| Total Non-Financial Assets | \$5,650,948 | \$5,793,003 | \$5,992,371 |
| Accumulated Surplus | \$6,749,290 | \$6,743,011 | \$6,779,213 |



Created on 6/27/2025 12:52:57PM

| Town of Stavely | | Mu | nicipal Code: 0297 |
|-----------------------------------|-------------|-------------|--------------------|
| | <u>2021</u> | <u>2020</u> | <u>2019</u> |
| Accumulated Surplus | | | |
| Unrestricted Surplus | 770,563 | 704,873 | 569,407 |
| Restricted Surplus | 453,194 | 398,251 | 398,251 |
| Equity in Tangible Capital Assets | 5,525,533 | 5,639,887 | 5,811,555 |

| | <u>2021</u> | <u>2020</u> | <u>2019</u> |
|------------------------|-------------|-------------|-------------|
| Debt Limit Information | | | |
| Debt limit | 1,543,042 | 1,404,479 | 1,235,043 |
| Actual debt | 279,415 | 153,116 | 180,816 |
| Debt servicing limit | 257,174 | 234,080 | 205,841 |
| Actual servicing | 46,384 | 31,911 | 33,618 |
| | | | |
| Education Taxes | 175,922 | 157,178 | 154,376 |

lberta Government

Property Tax Rates Profile

Created on 6/27/2025 12:53:46PM

Municipal Code:

Property Tax Rates (expressed in mills)

1berta Government

Assessment Profile

Created on 6/27/2025 12:55:05PM

| Town of Stavely | | Ν | Aunicipal Code: 0297 |
|---|-----------------------------|----------------------------|----------------------|
| | <u>2024</u> | <u>2023</u> | <u>2022</u> |
| Equalized Assessment | | | |
| Residential | \$55,138,384 | \$52,012,692 | \$50,551,011 |
| Farmland | 29,120 | 29,120 | 29,120 |
| Non-residential | 10,865,528 | 10,843,321 | 10,234,936 |
| Non-residential linear | 1,071,200 | 899,610 | 888,110 |
| Non-residential railway | 0 | 0 | 0 |
| Non-res. co-generating M&E | 0 | 0 | 0 |
| Machinery and equipment | 868,640 | 839,560 | 842,410 |
| Total | \$67,972,872 | \$64,624,303 | \$62,545,587 |
| Equalized municipal tax rates* | 0 | 0 | 0.0069 |
| * The formula is to divide prior year's Municipal F | Property Taxes by current y | ear's Total Equalized Asse | essment |
| Assessment Statistics | | | |
| Total assessment services cost | \$0 | \$0 | \$0 |
| Number of Asst. Complaints Heard by Assessment Review Board | 0 | 0 | 0 |

| Gover | rnment | | Location and History Prof Created on 6/27/2025 12:47:37P | | |
|---|--|--|--|---|--------------------------------------|
| Town c | of Stettle | er | | | Municipal Code: 0 |
| Location [| Descriptio | ı | View Location Map (url to the pdf lo | cation map) | |
| Twp | Rge | Mer | | Longitude | Latitude |
| 39 | 19 | W4 | | 112°43' | 52°19' |
| Incorporat | tion Histor | у У | Stettler No. 6 | | |
| Incorporat | tion Histor | у У | Stettler No. 6 <u>nt Search</u> (url to search results page | of Annexation PDF's) | |
| Incorporat | tion Histor | y Docume | | of Annexation PDF's) <u>Effective Date</u> : | November 23, 190 |
| Incorporat Municipal | tion Histor Boundary Tow | y Docume | | | November 23, 190 November 23, 190 |
| Incorporat Municipal <u>Status</u> : | tion Histor Boundary Tow : Orde Dec | y Docume n er in Cou 15, 190 | <u>nt Search</u> (<i>url to search results page</i> uncil 631/06 6, p. 4 | Effective Date: | |
| Incorporat <u>Municipal</u> <u>Status</u> : <u>Authority</u> : <u>Gazette</u> : | tion Histor Boundary Tow : Orde Dec | y Docume n er in Cou 15, 190 | <u>nt Search</u> (url to search results page uncil 631/06 | Effective Date: | |
| Incorporat <u>Municipal</u> <u>Status</u> : <u>Authority</u> : | tion Histor Boundary Tow : Orde Dec | y Docume n er in Cou 15, 190 cted as t | <u>nt Search</u> (<i>url to search results page</i> uncil 631/06 6, p. 4 | Effective Date: | |
| Incorporat <u>Municipal</u> <u>Status</u> : <u>Authority</u> : <u>Gazette</u> : <u>Comment</u> | tion Histor Boundary Tow : Orde Dec <u>s</u> : Erec Villa | y Docume n er in Cou 15, 190 cted as t | <u>nt Search</u> (<i>url to search results page</i> uncil 631/06 6, p. 4 | Effective Date: Authority Date: | November 23, 190 |
| Incorporat Municipal Status: Authority: Gazette: Comment Status: | tion Histor Boundary Tow : Orde Dec ts: Erec Villa : Orde | y Docume n er in Cou 15, 190 cted as t | <u>nt Search</u> <i>(url to search results page</i> uncil 631/06 6, p. 4 he Town of Stettler. | Effective Date: Authority Date: Effective Date: | November 23, 190 June 30, 190 |



Contacts Profile

Created on 6/27/2025 12:49:33PM

Town of Stettler

Web Site: <u>www.stettler.net</u> Email: townoffice@stettler.net

Hours of Operation: 8:30am-4:30pm Mon-Fri

Mayor Sean Nolls Email: snolls@stettler.net

Councillors

Kurt Baker Scott Pfeiffer Cheryl Barros Travis Randell Gord Lawlor Wayne Smith

Chief Administrative Officer

Leann Graham Email: lgraham@stettler.net

MLA & Constituency

Honourable Nate Horner, Drumheller-Stettler

The Municipal Profiles are a compilation of statistical, financial, and other information about municipalities in the Province of Alberta. The information is based on reports submitted and data made available to Alberta Municipal Affairs as of today. The Ministry is not responsible for the accuracy of the information. Users are encouraged to verify the accuracy of the information contained in the Municipal Profiles before relying on it

Municipal Code: 0298

PO Box 280 Stettler, AB T0C 2L0 Phone: 403-742-8305 Fax: 403-742-1404



Statistics Profile Created on 6/27/2025 12:51:06PM

Town of Stettler

Municipal Code:0298

Membership in regional services commissions

(None)

| | <u>2021</u> | <u>2020</u> | <u>2019</u> | <u>2018</u> | <u>2017</u> |
|--|-------------|-------------|-------------|-------------|-------------|
| Population | | | 5,952 | 5,952 | 5,952 |
| Total Full-Time Municipal Positions | 53 | 53 | 53 | 51 | 49 |
| Total Area of Municipality (Hectares) | 1,379.0 | 1,379.0 | 1,379.0 | 1,369.0 | 1,369.0 |
| Number of Hamlets (Specialized Municipalities & Municipal Districts Only) | | | | | |
| Length of all Open Roads Maintained (Kilometers) | 93.73 | 90.68 | 90.68 | 90.68 | 91.03 |
| Water Mains Length (Kilometers) | 66.31 | 67.87 | 67.28 | 67.28 | 62.19 |
| Wastewater Mains Length (Kilometers) | 59.79 | 58.90 | 58.73 | 58.73 | 58.40 |
| Storm Drainage Mains Length (Kilometers) | 26.13 | 25.90 | 25.90 | 25.90 | 24.65 |
| Number of Residences (Summer Villages Only) | | | | | |
| Number of Dwelling Units | 2,384 | 2,440 | 2,436 | 2,433 | 2,423 |

nonta 1

Created on 6/27/2025 12:52:57PM

Town of Stettler

<u>2021</u> 2020 <u>2019</u> Assets \$10,840,417 \$10,379,895 \$12,165,640 Cash and Temporary Investments Taxes & Grants in Place of Taxes Receivable Current 186,599 227,513 155,837 Arrears 68,378 70,808 119,824 (12,511)(12,511)(12,511)Allowance **Receivable From Other Governments** 1,742,108 780,703 473,480 Loans Receivable 0 0 0 Trade and Other Receivables 1,383,512 1,939,990 1.872.379 **Debt Charges Recoverable** 0 0 0 Inventories Held for Resale Land 0 0 393,882 Other 0 0 0 40 40 40 Long Term Investments 11,899 4,529 0 Other Current Assets Other Long Term Assets 1,084,291 1,210,611 1,337,046 **Total Financial Assets** \$16,629,956 \$15,062,100 \$14,719,872 Liabilities \$0 \$0 **Temporary Loans Payable** \$0 Payable to Other Governments 477.647 106.042 172.784 2,382,446 1,700,508 Accounts Payable & Accrued Liabilities 1,424,058 **Deposit Liabilities** 27,200 22,500 22,275 **Deferred Revenue** 2,947,820 2,072,868 1,894,505 Long Term Debt 4.504.845 5,004,359 5,482,521 Other Current Liabilities 0 0 100,147 105,359 Other Long Term Liabilities 105,359 105,359 **Total Liabilities** \$9,486,929 \$9,693,574 \$9,478,099 \$7,143,027 \$5,368,526 \$5,241,773 Net Financial Assets (Net Debt) **Non-Financial Assets** \$89,622,586 \$91,955,272 \$95,362,814 **Tangible Capital Assets** Inventory for Consumption 0 0 0 8.888 Prepaid Expenses 15.311 15,459 **Total Non-Financial Assets** \$90,365,356 \$92,659,465 \$95,378,273 **Accumulated Surplus** <u>\$97,508,383</u> \$98,027,991 \$100,620,046

The Municipal Profiles are a compilation of statistical, financial, and other information about municipalities in the Province of Alberta. The information is based on reports submitted and data made available to Alberta Municipal Affairs as of today. The Ministry is not responsible for the accuracy of the information. Users are encouraged to verify the accuracy of the information contained in the Municipal Profiles before relving on it

Municipal Code: 0298



Created on 6/27/2025 12:52:57PM

| Town of Stettler | | Μι | unicipal Code: 0298 |
|-----------------------------------|-------------|-------------|---------------------|
| | <u>2021</u> | <u>2020</u> | <u>2019</u> |
| Accumulated Surplus | | | |
| Unrestricted Surplus | 2,636,118 | 2,529,995 | 2,524,885 |
| Restricted Surplus | 9,754,524 | 8,547,083 | 8,214,868 |
| Equity in Tangible Capital Assets | 85,117,741 | 86,950,913 | 89,880,293 |

| | <u>2021</u> | <u>2020</u> | <u>2019</u> |
|------------------------|-------------|-------------|-------------|
| Debt Limit Information | | | |
| Debt limit | 23,841,722 | 24,077,771 | 24,368,126 |
| Actual debt | 4,504,845 | 5,004,359 | 5,482,521 |
| Debt servicing limit | 3,973,620 | 4,012,962 | 4,061,354 |
| Actual servicing | 666,211 | 699,518 | 699,519 |
| | | | |
| Education Taxes | 2,315,601 | 2,326,436 | 2,314,983 |

lberta Government

Property Tax Rates Profile

Created on 6/27/2025 12:53:46PM

Municipal Code:

Property Tax Rates (expressed in mills)

1berta Government

Assessment Profile

Created on 6/27/2025 12:55:05PM

| Town of Stettler | | | Municipal Code: 0298 |
|---|-----------------------------|----------------------------|----------------------|
| | <u>2024</u> | <u>2023</u> | <u>2022</u> |
| Equalized Assessment | | | |
| Residential | \$568,365,870 | \$560,162,591 | \$539,706,203 |
| Farmland | 392,280 | 392,870 | 395,220 |
| Non-residential | 227,948,276 | 225,729,206 | 234,955,307 |
| Non-residential linear | 12,358,840 | 12,042,800 | 11,847,960 |
| Non-residential railway | 0 | 0 | 0 |
| Non-res. co-generating M&E | 0 | 0 | 0 |
| Machinery and equipment | 107,500 | 105,060 | 93,230 |
| Total = | \$809,172,766 | \$798,432,527 | \$786,997,920 |
| Equalized municipal tax rates* | 0 | 0 | 0.0076 |
| * The formula is to divide prior year's Municipal | Property Taxes by current y | vear's Total Equalized Ass | sessment |
| Assessment Statistics | | | |
| Total assessment services cost | \$0 | \$0 | \$0 |
| Number of Asst. Complaints Heard by Assessment Review Board | 0 | 0 | 0 |

| Abe | Ha ment | | ation and History Pr ated on 6/27/2025 12:47:3 | | |
|---|---|---|--|---|--|
| Town of | Stony | ' Plain | | | Municipal Code: 03 |
| Location De | escription | n <u>Vie</u> v | v Location Map (url to the pdf | location map) | |
| Twp 52 | Rge 1 | Mer W5 | | Longitude 114°0' | Latitude 53°32' |
| | | rkland Count | у | | |
| Incorporati | on Histor | У | y <u>arch</u> (url to search results pa | ge of Annexation PDF's) | |
| Incorporati Municipal B <u>Status</u> : | on Histor Coundary Tow | 'y Document Se | arch (url to search results pa | Effective Date: | December 10, 1908 |
| Incorporati <u>Municipal E</u> <u>Status</u> : <u>Authority</u> : | on Histor Coundary Tow Proc | y Document Se n clamation Orc | <u>arch</u> (<i>url to search results pa</i> er in Council 588/08 | - , | December 10, 1908 December 10, 1908 |
| Incorporati <u>Municipal B</u> <u>Status</u> : <u>Authority</u> : <u>Gazette</u> : | on Histor coundary Tow Proc Dec | y Document Se n clamation Orc 31, 1908, p. | <u>arch</u> (<i>url to search results pa</i> er in Council 588/08 7 | Effective Date: | |
| Incorporati <u>Municipal B</u> <u>Status</u> : <u>Authority</u> : <u>Gazette</u> : | on Histor coundary Tow Proc Dec | y Document Se n clamation Orc 31, 1908, p. | <u>arch</u> (<i>url to search results pa</i> er in Council 588/08 | Effective Date: | |
| Incorporati | on Histor coundary Tow Proc Dec | y Document Se n clamation Orc 31, 1908, p. cted as the To | <u>arch</u> (<i>url to search results pa</i> er in Council 588/08 7 | Effective Date: | |
| Incorporati <u>Municipal B</u> <u>Status</u> : <u>Authority</u> : <u>Gazette</u> : <u>Comments</u> | on Histor oundary Tow Proc Dec : Erec Villa | y Document Se n clamation Orc 31, 1908, p. cted as the To | <u>arch</u> (<i>url to search results pa</i> er in Council 588/08 7 wn of Stony Plain. | Effective Date: Authority Date: | December 10, 1908 |
| Incorporati Municipal E Status: Authority: Gazette: Comments Status: | on Histor Tow Proc Dec : Erec Villa Orde | y Document Se n clamation Orc 31, 1908, p. cted as the To ge | arch (url to search results pa er in Council 588/08 7 wn of Stony Plain. 147/07 | Effective Date: Authority Date: Effective Date: | December 10, 1908 March 14, 1907 |



Contacts Profile

Created on 6/27/2025 12:49:33PM

Town of Stony Plain

Web Site: <u>www.stonyplain.com</u> Email: info@stonyplain.com

Hours of Operation:

8:30am-4:30pm Mon-Fri

Mayor

William Choy Email: wchoy@stonyplain.com

Councillors

Justin Anderson Melanie Loyns Pat Hansard Eric Meyer Justin Laurie Harold Pawlechko

Town Manager

Tom Goulden Email: tgoulden@stonyplain.com

MLA & Constituency

Honourable Searle Turton, Spruce Grove-Stony Plain

The Municipal Profiles are a compilation of statistical, financial, and other information about municipalities in the Province of Alberta. The information is based on reports submitted and data made available to Alberta Municipal Affairs as of today. The Ministry is not responsible for the accuracy of the information. Users are encouraged to verify the accuracy of the information contained in the Municipal Profiles before relying on it

Municipal Code: 0301

4905 - 51 Avenue Stony Plain, AB T7Z 1Y1 **Phone:** 780-963-2151 **Fax:** 780-963-2197



Statistics Profile Created on 6/27/2025 12:51:06PM

Town of Stony Plain

Municipal Code:0301

Membership in regional services commissions

ARROW Utilities operating as ARROW Utilities

Capital Region Assessment Services Commission

Capital Region Parkland Water Services Commission

| | <u>2021</u> | <u>2020</u> | <u>2019</u> | <u>2018</u> | <u>2017</u> |
|--|-------------|-------------|-------------|-------------|-------------|
| Population | | | 17,842 | 17,189 | 17,189 |
| Total Full-Time Municipal Positions | 136 | 129 | 127 | 126 | 110 |
| Total Area of Municipality (Hectares) | 3,686.0 | 3,686.0 | 3,686.0 | 3,688.0 | 3,688.0 |
| Number of Hamlets (Specialized Municipalities & Municipal Districts Only) | | | | | |
| Length of all Open Roads Maintained (Kilometers) | 119.17 | 170.70 | 164.67 | 164.10 | 161.90 |
| Water Mains Length (Kilometers) | 106.20 | 105.60 | 105.30 | 102.90 | 98.40 |
| Wastewater Mains Length (Kilometers) | 105.90 | 105.90 | 105.60 | 102.60 | 100.40 |
| Storm Drainage Mains Length (Kilometers) | 72.70 | 68.70 | 67.90 | 67.90 | 61.00 |
| Number of Residences (Summer Villages Only) | | | | | |
| Number of Dwelling Units | 7,778 | 7,697 | 7,632 | 7,171 | 7,149 |



Created on 6/27/2025 12:52:58PM

Town of Stony Plain

Municipal Code: 0301

| Assets | <u>2021</u> | <u>2020</u> | <u>2019</u> |
|---|--------------------|---------------|----------------|
| Cash and Temporary Investments | \$9,940,543 | \$12,979,789 | \$16,351,615 |
| Taxes & Grants in Place of Taxes Receivable | \$0,040,040 | ψ12,010,100 | φ10,001,010 |
| Current | 715,056 | 1,455,812 | 703,726 |
| Arrears | 233,623 | 268,584 | 298,479 |
| Allowance | 0 | 0 | 200,110 |
| Receivable From Other Governments | 737,751 | 1,046,002 | 755,216 |
| Loans Receivable | 0 | 0 | 0 |
| Trade and Other Receivables | 6,676,676 | 7,727,450 | 5,518,464 |
| Debt Charges Recoverable | 0 | 0 | 0 |
| Inventories Held for Resale | | | |
| Land | 117,990 | 117,990 | 117,990 |
| Other | 0 | 0 | 0 |
| Long Term Investments | 29,003,153 | 15,693,754 | 16,163,664 |
| Other Current Assets | 0 | 0 | 0 |
| Other Long Term Assets | 0 | 0 | 0 |
| Total Financial Assets | \$47,424,792 | \$39,289,381 | \$39,909,154 |
| Liabilities | | | |
| Temporary Loans Payable | \$0 | \$0 | \$0 |
| Payable to Other Governments | 0 | 0 | 0 |
| Accounts Payable & Accrued Liabilities | 9,310,684 | 7,645,572 | 9,502,929 |
| Deposit Liabilities | 2,216,260 | 2,709,453 | 2,685,991 |
| Deferred Revenue | 7,782,291 | 13,533,464 | 15,294,125 |
| Long Term Debt | 31,449,538 | 21,321,648 | 22,755,003 |
| Other Current Liabilities | 0 | 0 | 0 |
| Other Long Term Liabilities | 0 | 0 | 0 |
| Total Liabilities | \$50,758,773 | \$45,210,137 | \$50,238,048 |
| Net Financial Assets (Net Debt) | \$(3,333,981) | \$(5,920,756) | \$(10,328,894) |
| Non-Financial Assets | | | |
| Tangible Capital Assets | \$244,676,873 | \$238,448,000 | \$232,194,703 |
| Inventory for Consumption | 103,813 | 101,757 | 118,563 |
| Prepaid Expenses | 173,349 | 150,010 | 120,087 |
| Total Non-Financial Assets | \$244,954,035 | \$238,699,767 | \$232,433,353 |
| Accumulated Surplus | \$241,620,054 | \$232,779,011 | \$222,104,459 |



Created on 6/27/2025 12:52:58PM

| Town of Stony Plain | | Μ | lunicipal Code: 0301 |
|-----------------------------------|-------------|-------------|----------------------|
| | <u>2021</u> | <u>2020</u> | <u>2019</u> |
| Accumulated Surplus | | | |
| Unrestricted Surplus | 1,343,228 | 387,036 | 827,867 |
| Restricted Surplus | 13,956,077 | 13,692,267 | 11,606,135 |
| Equity in Tangible Capital Assets | 226,320,749 | 218,699,708 | 209,670,457 |

| | <u>2021</u> | <u>2020</u> | <u>2019</u> |
|------------------------|-------------|-------------|-------------|
| Debt Limit Information | | | |
| Debt limit | 64,410,897 | 64,065,363 | 59,377,073 |
| Actual debt | 31,449,538 | 21,321,648 | 22,755,003 |
| Debt servicing limit | 10,735,150 | 10,677,561 | 9,896,179 |
| Actual servicing | 2,508,311 | 2,159,322 | 2,159,322 |
| | | | |
| Education Taxes | 7,548,532 | 7,494,367 | 7,444,313 |

lberta Government

Property Tax Rates Profile

Created on 6/27/2025 12:53:46PM

Municipal Code:

Property Tax Rates (expressed in mills)

Assessment Profile

1berta

Government

Created on 6/27/2025 12:55:05PM

| Town of Stony Plain | | | Municipal Code: 0301 |
|---|---------------------------|---------------------------|----------------------|
| | <u>2024</u> | <u>2023</u> | <u>2022</u> |
| Equalized Assessment | | | |
| Residential | \$2,489,412,751 | \$2,309,290,485 | \$2,231,649,183 |
| Farmland | 980,320 | 982,360 | 962,610 |
| Non-residential | 485,288,029 | 440,230,098 | 441,852,373 |
| Non-residential linear | 30,810,890 | 29,160,610 | 28,232,300 |
| Non-residential railway | 0 | 0 | 0 |
| Non-res. co-generating M&E | 0 | 0 | 0 |
| Machinery and equipment | 725,520 | 639,360 | 532,930 |
| Total = | \$3,007,217,510 | \$2,780,302,913 | \$2,703,229,396 |
| Equalized municipal tax rates* | 0 | 0 | 0.0066 |
| * The formula is to divide prior year's Municipal | Property Taxes by current | year's Total Equalized As | sessment |
| Assessment Statistics | | | |
| Total assessment services cost | \$0 | \$0 | \$0 |
| Number of Asst. Complaints Heard by Assessment Review Board | 0 | 0 | 0 |

| Albe Govern | nment | | Location and History P Created on 6/27/2025 12:47:3 | | |
|---|--|---|---|---|---------------------------------|
| Town o | f Strath | nmore | | | Municipal Code: 03 |
| Location D | escriptio | n <u>y</u> | View Location Map (url to the po | lf location map) | |
| Twp 24 | Rge 25 | Mer W4 | | Longitude 113°23' | Latitude 51°3' |
| | | | County | | |
| Incorporat | ion Histor | у | County <u>t Search</u> (url to search results pa | age of Annexation PDF's) | |
| Rural neig Incorporati <u>Municipal E</u> <u>Status</u> : | ion Histor | 'y Document | | age of Annexation PDF's) <u>Effective Date</u> : | July 06, 1911 |
| Incorporati Municipal E | i on Histor Boundary Tow | 'y Document | t <u>Search</u> (url to search results pa | - | July 06, 1911 July 21, 1911 |
| Incorporati Municipal E <u>Status</u> : | i on Histor Boundary Tow Orde | 'y Document n | <u>t Search</u> (url to search results pancil 543/11 | Effective Date: | • |
| Incorporati <u>Municipal E</u> <u>Status</u> : <u>Authority</u> : | i on Histor Boundary Tow Orde Jul 3 | 'y Document n er in Coun 31, 1911, β | <u>t Search</u> (url to search results pancil 543/11 | Effective Date: | • |
| Incorporati Municipal E <u>Status</u> : <u>Authority</u> : <u>Gazette</u> : | i on Histor Boundary Tow Orde Jul 3 | 'y Document n er in Coun 31, 1911, β cted as the | <u>t Search</u> (url to search results pa ncil 543/11 p. 452 | Effective Date: | • |
| Incorporati <u>Municipal E</u> <u>Status</u> : <u>Authority</u> : <u>Gazette</u> : <u>Comments</u> | ion Histor Boundary Tow Orde Jul 3 2: Erec Villa | y Document n er in Coun 31, 1911, p cted as the ge | <u>t Search</u> (url to search results pa ncil 543/11 p. 452 | Effective Date: Authority Date: | July 21, 1911 |
| Incorporati Municipal E Status: Authority: Gazette: Comments Status: | ion Histor Boundary Tow Orde Jul 3 <u>s</u> : Erec Villa Orde | y Document n er in Coun 31, 1911, p cted as the ge | t <u>Search</u> (url to search results pa ncil 543/11 p. 452 e Town of Strathmore. | Effective Date: Authority Date: <u>Effective Date</u> : | July 21, 1911 March 20, 1908 |



Contacts Profile

Created on 6/27/2025 12:49:33PM

Town of Strathmore

Web Site: <u>www.strathmore.ca</u> Email: webadmin@strathmore.ca

Hours of Operation:

8:30am-4:30pm Mon-Fri

Mayor

Patrick Fule Email: pat.fule@strathmore.ca

Councillors

Melissa Langmaid Denise Peterson Debbie Mitzner Richard Wegener Jason Montgomery Brent Wiley

Chief Administrative Officer

Kevin Scoble Email: CAO@strathmore.ca

MLA & Constituency

Chantelle de Jonge, Chestermere-Strathmore

The Municipal Profiles are a compilation of statistical, financial, and other information about municipalities in the Province of Alberta. The information is based on reports submitted and data made available to Alberta Municipal Affairs as of today. The Ministry is not responsible for the accuracy of the information. Users are encouraged to verify the accuracy of the information contained in the Municipal Profiles before relying on it

Municipal Code: 0303

Fax: 403-934-4713

Strathmore, AB T1P 1K2 Phone: 403-934-3133

1 Parklane Drive, P.O. Box 2280



Statistics Profile Created on 6/27/2025 12:51:06PM

Town of Strathmore

Municipal Code:0303

Membership in regional services commissions

(None)

| | <u>2021</u> | <u>2020</u> | <u>2019</u> | <u>2018</u> | <u>2017</u> |
|--|-------------|-------------|-------------|-------------|-------------|
| Population | | | 13,528 | 13,528 | 13,756 |
| Total Full-Time Municipal Positions | 94 | 94 | 109 | 109 | 84 |
| Total Area of Municipality (Hectares) | 2,800.0 | 2,800.0 | 2,800.0 | 2,567.3 | 2,567.3 |
| Number of Hamlets (Specialized Municipalities & Municipal Districts Only) | | | | | |
| Length of all Open Roads Maintained (Kilometers) | 118.89 | 115.60 | 115.60 | 110.60 | 110.60 |
| Water Mains Length (Kilometers) | 135.40 | 135.40 | 135.40 | 135.40 | 135.40 |
| Wastewater Mains Length (Kilometers) | 99.89 | 108.60 | 108.60 | 108.60 | 108.60 |
| Storm Drainage Mains Length (Kilometers) | 56.40 | 56.40 | 56.40 | 56.40 | 56.40 |
| Number of Residences (Summer Villages Only) | | | | | |
| Number of Dwelling Units | 5,989 | 5,989 | 5,989 | 5,989 | 5,931 |



Created on 6/27/2025 12:52:58PM

Town of Strathmore

<u>2021</u> 2020 <u>2019</u> Assets \$4,965,688 \$1,868,305 \$3,541,954 Cash and Temporary Investments Taxes & Grants in Place of Taxes Receivable Current 391,156 393,768 457,470 133,204 Arrears 153,799 206,878 0 0 0 Allowance 901,266 0 **Receivable From Other Governments** 381,977 0 Loans Receivable 0 0 Trade and Other Receivables 1,194,587 1,703,082 2,081,763 **Debt Charges Recoverable** 0 0 0 Inventories Held for Resale Land 0 0 0 Other 0 0 0 13,747,585 15,272,441 16,090,781 Long Term Investments 0 0 0 Other Current Assets 0 0 0 Other Long Term Assets **Total Financial Assets** \$21,354,081 \$19,826,451 \$22,305,172 Liabilities \$0 \$0 \$0 **Temporary Loans Payable** Payable to Other Governments 0 0 0 3,851,821 4,569,072 5,000,383 Accounts Payable & Accrued Liabilities **Deposit Liabilities** 823,659 785,031 706,412 **Deferred Revenue** 1,934,614 1,782,672 1,630,094 Long Term Debt 18,950,159 22,581,693 24,414,007 Other Current Liabilities 0 0 0 0 Other Long Term Liabilities 0 0 **Total Liabilities** \$29,191,787 \$31,550,782 \$26,287,048 \$(7,837,706) \$(11,724,331) \$(3,981,876) Net Financial Assets (Net Debt) **Non-Financial Assets Tangible Capital Assets** \$218,228,452 \$218,149,741 \$206,535,961 Inventory for Consumption 0 0 0 271,432 Prepaid Expenses 161.073 257,206 **Total Non-Financial Assets** \$218,499,884 \$218,310,814 \$206,793,167 **Accumulated Surplus** \$210,662,178 \$206,586,483 \$202,811,291

The Municipal Profiles are a compilation of statistical, financial, and other information about municipalities in the Province of Alberta. The information is based on reports submitted and data made available to Alberta Municipal Affairs as of today. The Ministry is not responsible for the accuracy of the information. Users are encouraged to verify the accuracy of the information contained in the Municipal Profiles before relving on it

Municipal Code: 0303



Created on 6/27/2025 12:52:58PM

| Town of Strathmore | | Ν | Iunicipal Code: 0303 |
|-----------------------------------|-------------|-------------|----------------------|
| | <u>2021</u> | <u>2020</u> | <u>2019</u> |
| Accumulated Surplus | | | |
| Unrestricted Surplus | 3,642,751 | 253,618 | 68,015 |
| Restricted Surplus | 8,960,081 | 9,394,961 | 9,291,019 |
| Equity in Tangible Capital Assets | 198,059,346 | 196,937,904 | 193,452,257 |

| | <u>2021</u> | <u>2020</u> | <u>2019</u> |
|------------------------|-------------|-------------|-------------|
| Debt Limit Information | | | |
| Debt limit | 47,694,728 | 47,459,034 | 42,881,718 |
| Actual debt | 22,581,693 | 24,414,007 | 18,950,160 |
| Debt servicing limit | 7,949,121 | 7,909,839 | 7,146,953 |
| Actual servicing | 3,700,245 | 3,644,454 | 1,967,955 |
| | | | |
| Education Taxes | 5,436,377 | 5,552,663 | 5,511,584 |


lberta Government

Property Tax Rates Profile

Created on 6/27/2025 12:53:46PM

Municipal Code:

Property Tax Rates (expressed in mills)



Government

Created on 6/27/2025 12:55:05PM

| Town of Strathmore | | | Municipal Code: 0303 |
|---|---------------------------|---------------------------|----------------------|
| | <u>2024</u> | <u>2023</u> | <u>2022</u> |
| Equalized Assessment | | | |
| Residential | \$1,858,132,356 | \$1,713,450,454 | \$1,614,920,482 |
| Farmland | 404,780 | 404,540 | 404,540 |
| Non-residential | 296,099,854 | 299,986,775 | 304,092,725 |
| Non-residential linear | 56,676,460 | 19,989,310 | 19,643,590 |
| Non-residential railway | 0 | 0 | 0 |
| Non-res. co-generating M&E | 0 | 0 | 0 |
| Machinery and equipment | 620,390 | 383,760 | 379,730 |
| Total = | \$2,211,933,840 | \$2,034,214,839 | \$1,939,441,067 |
| Equalized municipal tax rates* | 0 | 0 | 0.0067 |
| * The formula is to divide prior year's Municipal | Property Taxes by current | year's Total Equalized As | sessment |
| Assessment Statistics | | | |
| Total assessment services cost | \$0 | \$0 | \$0 |
| Number of Asst. Complaints Heard by Assessment Review Board | 0 | 0 | 0 |

| Gov | vernment | | Created on 6/27/2025 12:47:38PM | |
|---|--|---|--|--|
| Town | of Sund | re | | Municipal Code: 03 |
| Location | n Descriptio | n | View Location Map (url to the pdf location map) | |
| Twp | Rge | Mer | Longitude | Latitude |
| 33 | 5 | W5 | 114°38' | 51°48' |
| ncorpor | ration Histor | ſy | | |
| ncorpor | ration Histor | ſy | /iew County nt Search (url to search results page of Annexation PDF's) | |
| Incorpor Municipa | ration Histor | r y Docume | | 2 |
| Incorpor <u>Municipa</u> <u>Status</u> : | ration Histor al Boundary Tow t <u>y</u> : Orde | r y Docume n er in Cou | nt Search (url to search results page of Annexation PDF's) Effective Date: uncil 180/56 Authority Date: | January 01, 1956 February 13, 1956 |
| Incorpor <u>Municipa</u> <u>Status</u> : <u>Authorif</u> <u>Gazette</u> : | ration Histor al Boundary Tow <u>ty</u> : Ordo | r y Docume n er in Cou 15, 1956 | nt Search (url to search results page of Annexation PDF's) Effective Date: uncil 180/56 Authority Date: 6, p. 406 | 2 |
| Incorpor <u>Municipa</u> <u>Status</u> : <u>Authorif</u> <u>Gazette</u> : | ration Histor al Boundary Tow <u>ty</u> : Ordo | r y Docume n er in Cou 15, 1956 | nt Search (url to search results page of Annexation PDF's) Effective Date: uncil 180/56 Authority Date: | 2 |
| Incorpor <u>Municipa</u> <u>Status</u> : <u>Authorit</u> <u>Gazette</u> : <u>Comme</u> | ration Histor al Boundary Tow <u>ty</u> : Ordo | r y Docume n er in Cou 15, 1956 ned as th | nt Search (url to search results page of Annexation PDF's) Effective Date: uncil 180/56 Authority Date: 6, p. 406 | February 13, 1956 |
| Incorpor | ration Histor al Boundary Tow ty: Orde : Mar ents: Forr Villa | r y Docume n er in Cou 15, 1956 ned as th | nt Search (url to search results page of Annexation PDF's) uncil 180/56 6, p. 406 he Town of Sundre. Effective Date: <u>Effective Date</u> : <u>Effective Date</u> : | 1 |
| Incorpor Municipa Status: Authorif Gazette: Comme Status: | ration Histor al Boundary Tow ty: Orde :: Mar ents: Forr Villa ty: Mini | r y Docume n er in Cou 15, 1956 ned as th | nt Search (url to search results page of Annexation PDF's) uncil 180/56 6, p. 406 he Town of Sundre. Effective Date: Authority Date: brder Effective Date: Authority Date: | February 13, 1956 December 31, 1949 |



Contacts Profile

Created on 6/27/2025 12:49:34PM

Town of Sundre

Web Site: <u>www.sundre.com</u> Email: townmail@sundre.com

Hours of Operation:

8:00am-4:00pm Mon-Fri

Mayor

Richard Warnock Email: richard.w@sundre.com

Councillors

Connie Anderson Jaime Marr Todd Dalke Owen Petersen Paul Isaac Chris Vardas

Interim Chief Administrative Officer

Chris Albert Email: chris.a@sundre.com

MLA & Constituency

Honourable Jason Nixon, Rimbey-Rocky Mountain House-Sundre

The Municipal Profiles are a compilation of statistical, financial, and other information about municipalities in the Province of Alberta. The information is based on reports submitted and data made available to Alberta Municipal Affairs as of today. The Ministry is not responsible for the accuracy of the information. Users are encouraged to verify the accuracy of the information contained in the Municipal Profiles before relying on it

Municipal Code: 0307

PO Box 420 Sundre, AB TOM 1X0 Phone: 403-638-3551 Fax: 403-638-2100



Statistics Profile Created on 6/27/2025 12:51:06PM

Town of Sundre

Municipal Code:0307

Membership in regional services commissions

Mountain View Regional Waste Management Commission

| | <u>2021</u> | <u>2020</u> | <u>2019</u> | <u>2018</u> | <u>2017</u> |
|--|-------------|-------------|-------------|-------------|-------------|
| Population | | | 2,729 | 2,729 | 2,729 |
| Total Full-Time Municipal Positions | 31 | 31 | 31 | 28 | 28 |
| Total Area of Municipality (Hectares) | 1,273.0 | 1,273.0 | 1,273.0 | 1,278.7 | 1,278.7 |
| Number of Hamlets (Specialized Municipalities & Municipal Districts Only) | | | | | |
| Length of all Open Roads Maintained (Kilometers) | 24.43 | 24.43 | 24.43 | 24.43 | 24.43 |
| Water Mains Length (Kilometers) | 23.73 | 23.73 | 23.73 | 23.73 | 23.73 |
| Wastewater Mains Length (Kilometers) | 23.73 | 23.73 | 23.73 | 23.73 | 23.73 |
| Storm Drainage Mains Length (Kilometers) | 4.70 | 4.70 | 4.70 | 4.70 | 4.70 |
| Number of Residences (Summer Villages Only) | | | | | |
| Number of Dwelling Units | 1,402 | 1,397 | 1,392 | 1,392 | 1,381 |

hosta

Created on 6/27/2025 12:52:58PM

Town of Sundre

<u>2021</u> 2020 <u>2019</u> Assets \$9,501,738 \$8,896,006 \$9,750,272 Cash and Temporary Investments Taxes & Grants in Place of Taxes Receivable Current 450,106 379,855 269,577 Arrears 250,494 142,240 70,716 0 0 0 Allowance 0 0 0 **Receivable From Other Governments** 0 0 0 Loans Receivable Trade and Other Receivables 1,108,343 1,033,898 793,905 **Debt Charges Recoverable** 0 0 0 Inventories Held for Resale Land 0 0 0 Other 0 0 0 27,754 27,754 27,700 Long Term Investments 0 0 0 Other Current Assets 0 0 0 Other Long Term Assets **Total Financial Assets** \$11,338,435 \$10,912,170 \$10,479,753 Liabilities \$0 \$0 \$0 **Temporary Loans Payable** Payable to Other Governments 0 0 0 960,884 662,894 995,310 Accounts Payable & Accrued Liabilities **Deposit Liabilities** 261,610 113,982 61,703 **Deferred Revenue** 821,287 1,408,678 1,194,524 Long Term Debt 5,371,629 5,836,620 6,310,401 Other Current Liabilities 0 0 0 0 0 0 Other Long Term Liabilities **Total Liabilities** \$7,415,410 \$8,022,174 \$8,561,938 \$3,923,025 \$2,457,579 \$2,350,232 Net Financial Assets (Net Debt) **Non-Financial Assets Tangible Capital Assets** \$42,830,159 \$43,933,185 \$42,872,155 Inventory for Consumption 47,821 80,842 80,842 Prepaid Expenses 45,508 40,914 25,807 **Total Non-Financial Assets** \$42,923,488 \$44,054,941 \$42,978,804 **Accumulated Surplus** \$46,846,513 \$46,512,520 \$45,329,036

The Municipal Profiles are a compilation of statistical, financial, and other information about municipalities in the Province of Alberta. The information is based on reports submitted and data made available to Alberta Municipal Affairs as of today. The Ministry is not responsible for the accuracy of the information. Users are encouraged to verify the accuracy of the information contained in the Municipal Profiles before relving on it

Municipal Code: 0307



Created on 6/27/2025 12:52:58PM

| Town of Sundre | | М | unicipal Code: 0307 |
|-----------------------------------|-------------|-------------|---------------------|
| | <u>2021</u> | <u>2020</u> | <u>2019</u> |
| Accumulated Surplus | | | |
| Unrestricted Surplus | 4,210,531 | 5,338,004 | 2,465,895 |
| Restricted Surplus | 5,177,452 | 3,077,951 | 6,301,387 |
| Equity in Tangible Capital Assets | 37,458,530 | 38,096,565 | 36,561,754 |

| | <u>2021</u> | <u>2020</u> | <u>2019</u> |
|------------------------|-------------|-------------|-------------|
| Debt Limit Information | | | |
| Debt limit | 14,824,041 | 14,044,352 | 13,855,371 |
| Actual debt | 5,371,629 | 5,836,620 | 6,310,401 |
| Debt servicing limit | 2,470,674 | 2,340,725 | 2,309,229 |
| Actual servicing | 667,572 | 694,429 | 694,429 |
| | | | |
| Education Taxes | 1,098,362 | 1,073,455 | 1,031,576 |

lberta Government

Property Tax Rates Profile

Created on 6/27/2025 12:53:46PM

Municipal Code:

Property Tax Rates (expressed in mills)

1berta Government

Assessment Profile

Created on 6/27/2025 12:55:06PM

| Town of Sundre | | | Municipal Code: 0307 |
|---|-----------------------------|----------------------------|----------------------|
| | <u>2024</u> | <u>2023</u> | <u>2022</u> |
| Equalized Assessment | | | |
| Residential | \$327,124,939 | \$300,701,746 | \$294,611,070 |
| Farmland | 154,000 | 154,700 | 154,300 |
| Non-residential | 85,272,459 | 80,712,321 | 75,065,052 |
| Non-residential linear | 13,238,790 | 12,844,210 | 12,813,450 |
| Non-residential railway | 0 | 0 | 0 |
| Non-res. co-generating M&E | 0 | 0 | 0 |
| Machinery and equipment | 76,870 | 72,160 | 73,940 |
| Total = | \$425,867,058 | \$394,485,137 | \$382,717,812 |
| Equalized municipal tax rates* | 0 | 0 | 0.0127 |
| * The formula is to divide prior year's Municipal | Property Taxes by current y | year's Total Equalized Ass | essment |
| Assessment Statistics | | | |
| Total assessment services cost | \$0 | \$0 | \$0 |
| Number of Asst. Complaints Heard by Assessment Review Board | 0 | 0 | 0 |

| Albe | nta | | Location and History Profile Created on 6/27/2025 12:47:38PM | | |
|---|--|---|---|---|---|
| Govern | | | | | |
| Town of | f Swan | Hills | | | Municipal Code: 03 |
| Location D | escriptio | n | View Location Map (url to the pdf location map) | | |
| Twp | Rge | Mer | Long | qitude | Latitude |
| 66 | 10 | W5 | 1 | 15°24' | 54°43' |
| | | - | County | | |
| Incorporati | ion Histo | ry | County Int Search (url to search results page of Annexation PL | DF's) | |
| Incorporati Municipal E | ion Histo | r y Docume | | | January 01, 1967 |
| Incorporati <u>Municipal E</u> <u>Status</u> : | i on Histo Boundary Tow | r y Docume n | nt <u>Search</u> (url to search results page of Annexation PL | Date: | January 01, 1967 November 15, 1966 |
| Rural neigl Incorporati <u>Municipal E</u> <u>Status</u> : <u>Authority</u> : <u>Gazette</u> : | ion Histor Boundary Tow Ord Nov | r y Docume n er in Cou 30, 196 | nt Search (url to search results page of Annexation PL Effective uncil 2145/66 <u>Authority</u> 6, p. 2150 | Date: | • |
| Incorporati <u>Municipal E</u> <u>Status</u> : <u>Authority</u> : <u>Gazette</u> : | ion Histor Boundary Tow Ord Nov | r y Docume n er in Cou 30, 196 | nt Search (url to search results page of Annexation PL <u>Effective</u> uncil 2145/66 <u>Authority</u> | Date: | • |
| Incorporati <u>Municipal E</u> <u>Status</u> : <u>Authority</u> : | ion Histor Boundary Tow Ord Nov | r y Docume n er in Cou 30, 196 ablished | nt Search (url to search results page of Annexation PL Effective uncil 2145/66 <u>Authority</u> 6, p. 2150 | <u>Date</u> : <u>/ Date</u> : | • |
| Incorporati <u>Municipal E</u> <u>Status</u> : <u>Authority</u> : <u>Gazette</u> : <u>Comments</u> | ion Histor Boundary Tow Ord Nov a: Esta | ry Docume n er in Cou 30, 196 ablished n | Int Search (url to search results page of Annexation PL Effective uncil 2145/66 <u>Authority</u> 6, p. 2150 as the Town of Swan Hills. | <u>Date</u> : <u>/ Date</u> : <u>Date</u> : | November 15, 1966 |
| Incorporati Municipal E Status: Authority: Gazette: Comments Status: | ion Histor Boundary Tow Ord Nov <u>s</u> : Esta Tow Ord | ry Docume n er in Cou 30, 196 ablished n er in Cou | Int Search (url to search results page of Annexation PL uncil 2145/66 <u>Authority</u> 6, p. 2150 as the Town of Swan Hills. <u>Effective</u> | <u>Date</u> : <u>/ Date</u> : <u>Date</u> : | November 15, 1966 September 01, 1959 |

The Municipal Profiles are a compilation of statistical, financial, and other information about municipalities in the Province of Alberta. The information is based on reports submitted and data made available to Alberta Municipal Affairs as of today. The Ministry is not responsible for the accuracy of the information. Users are encouraged to verify the accuracy of the information contained in the Municipal Profiles before relving on it



Contacts Profile

Created on 6/27/2025 12:49:34PM

Town of Swan Hills

Web Site: www.townofswanhills.com Email: info@townofswanhills.com

Hours of Operation:

8:00am-4:30pm Mon-Fri

Mavor

Craig Wilson Email: info@townofswanhills.com

Councillors

Bob Clermont Terry Kuyek

Jeffery David Goebel Dean LaBerge

Elizabeth Krawiec Daryn Wade Watson

Chief Administrative Officer

Bill Lewis Email: cao@townofswanhills.com

MLA & Constituency

Glenn van Dijken, Athabasca-Barrhead-Westlock

The Municipal Profiles are a compilation of statistical, financial, and other information about municipalities in the Province of Alberta . The information is based on reports submitted and data made available to Alberta Municipal Affairs as of today. The Ministry is not responsible for the accuracy of the information. Users are encouraged to verify the accuracy of the information contained in the Municipal Profiles before relvina on it 1

Municipal Code: 0309

PO Box 149 Swan Hills, AB T0G 2C0 Phone: 780-333-4477 Fax: 780-333-4547



Statistics Profile

Created on 6/27/2025 12:51:06PM

Town of Swan Hills

Municipal Code:0309

Membership in regional services commissions

Capital Region Assessment Services Commission

| | <u>2021</u> | <u>2020</u> | <u>2019</u> | <u>2018</u> | <u>2017</u> |
|--|-------------|-------------|-------------|-------------|-------------|
| Population | | | 1,301 | 1,301 | 1,301 |
| Total Full-Time Municipal Positions | 22 | 40 | 40 | 45 | 45 |
| Total Area of Municipality (Hectares) | 2,601.0 | 2,601.0 | 2,601.0 | 2,566.0 | 2,566.0 |
| Number of Hamlets (Specialized Municipalities & Municipal Districts Only) | | | | | |
| Length of all Open Roads Maintained (Kilometers) | 27.00 | 27.00 | 27.00 | 27.00 | 27.00 |
| Water Mains Length (Kilometers) | 29.00 | 29.00 | 29.00 | 29.00 | 29.00 |
| Wastewater Mains Length (Kilometers) | 21.50 | 21.50 | 21.50 | 21.50 | 21.50 |
| Storm Drainage Mains Length (Kilometers) | 3.00 | 3.00 | 3.00 | 3.00 | 3.00 |
| Number of Residences (Summer Villages Only) | | | | | |
| Number of Dwelling Units | 773 | 773 | 773 | 773 | 773 |

herta

Created on 6/27/2025 12:52:58PM

Town of Swan Hills

<u>2021</u> 2020 <u>2019</u> Assets \$3,951,491 \$3,939,779 \$3,765,748 Cash and Temporary Investments Taxes & Grants in Place of Taxes Receivable Current 196,086 236,237 248,844 Arrears 172,906 222,888 163,546 (18, 397)(13, 308)(13, 308)Allowance **Receivable From Other Governments** 0 0 0 0 0 0 Loans Receivable Trade and Other Receivables 234,830 152,659 184,844 **Debt Charges Recoverable** 0 0 0 Inventories Held for Resale Land 0 0 0 Other 0 0 0 0 0 0 Long Term Investments 0 0 0 Other Current Assets 0 0 0 Other Long Term Assets **Total Financial Assets** \$4,525,204 \$4,364,224 \$4,535,417 Liabilities \$0 \$0 \$0 **Temporary Loans Payable** Payable to Other Governments 0 0 0 262,875 107,277 378,239 Accounts Payable & Accrued Liabilities **Deposit Liabilities** 501,024 476,024 451,024 **Deferred Revenue** 636,624 748,275 865,541 Long Term Debt 784.544 616,396 949.281 Other Current Liabilities 0 0 0 0 0 0 Other Long Term Liabilities **Total Liabilities** \$2,016,919 \$2,116,120 \$2,644,085 \$2,508,285 \$2,248,104 \$1,891,332 Net Financial Assets (Net Debt) **Non-Financial Assets Tangible Capital Assets** \$20,340,829 \$20,542,754 \$20,784,417 Inventory for Consumption 214,500 214,500 214,500 Prepaid Expenses 0 0 0 **Total Non-Financial Assets** \$20,757,254 \$20,998,917 \$20,555,329 **Accumulated Surplus** \$23,063,614 \$23,005,358 \$22,890,249

The Municipal Profiles are a compilation of statistical, financial, and other information about municipalities in the Province of Alberta. The information is based on reports submitted and data made available to Alberta Municipal Affairs as of today. The Ministry is not responsible for the accuracy of the information. Users are encouraged to verify the accuracy of the information contained in the Municipal Profiles before relving on it

Municipal Code: 0309



Created on 6/27/2025 12:52:58PM

| Town of Swan Hills | | Μι | inicipal Code: 0309 |
|-----------------------------------|-------------|-------------|---------------------|
| | <u>2021</u> | <u>2020</u> | <u>2019</u> |
| Accumulated Surplus | | | |
| Unrestricted Surplus | 153,645 | 151,612 | 139,577 |
| Restricted Surplus | 3,185,536 | 3,095,536 | 2,915,536 |
| Equity in Tangible Capital Assets | 19,724,433 | 19,758,210 | 19,835,136 |

| | <u>2021</u> | <u>2020</u> | <u>2019</u> |
|------------------------|-------------|-------------|-------------|
| Debt Limit Information | | | |
| Debt limit | 5,958,990 | 6,193,664 | 6,052,643 |
| Actual debt | 616,396 | 784,544 | 949,281 |
| Debt servicing limit | 993,165 | 1,032,277 | 1,008,774 |
| Actual servicing | 183,440 | 183,440 | 183,440 |
| | | | |
| Education Taxes | 285,433 | 321,506 | 356,103 |

lberta Government

Property Tax Rates Profile

Created on 6/27/2025 12:53:46PM

Municipal Code:

Property Tax Rates (expressed in mills)

Assessment Profile

1berta

Government

Created on 6/27/2025 12:55:06PM

| Town of Swan Hills | | Λ | /unicipal Code: 0309 |
|--|-----------------------------|----------------------------|----------------------|
| | <u>2024</u> | <u>2023</u> | <u>2022</u> |
| Equalized Assessment | | | |
| Residential | \$47,865,758 | \$54,814,037 | \$52,930,370 |
| Farmland | 0 | 0 | 0 |
| Non-residential | 21,181,487 | 24,305,720 | 23,467,557 |
| Non-residential linear | 8,351,680 | 7,768,020 | 7,340,250 |
| Non-residential railway | 0 | 0 | 0 |
| Non-res. co-generating M&E | 0 | 0 | 0 |
| Machinery and equipment | 864,680 | 812,180 | 793,220 |
| Total = | \$78,263,605 | \$87,699,957 | \$84,531,397 |
| Equalized municipal tax rates* | 0 | 0 | 0.0213 |
| * The formula is to divide prior year's Municipal | Property Taxes by current y | ear's Total Equalized Asse | essment |
| Assessment Statistics | | | |
| Total assessment services cost | \$0 | \$0 | \$0 |
| Number of Asst. Complaints Heard by Assessment Review Board | 0 | 0 | 0 |

| Govern | nment | | Location and History Pro Created on 6/27/2025 12:47:38 | | |
|---|---|--|---|---|-----------------------------------|
| Town o | f Sylva | n Lake | 9 | | Municipal Code: 03 |
| Location D | escriptio | n | View Location Map (url to the pdf | location map) | |
| Twp 38 | Rge 1 | Mer W5 | | Longitude 114°5' | Latitude 52°19' |
| - | | | County | | |
| Incorporat Municipal I | ion Histor Boundary | 'y Docume | County nt Search (url to search results pag | | |
| Incorporat <u>Municipal I</u> <u>Status</u> : | ion Histor Boundary Tow | 'y Documer n | nt Search (url to search results pag | Effective Date: | May 20, 1946 |
| <u>Status</u> : <u>Authority</u> : | ion Histor Boundary Tow Proc | 'y Docume n clamatior | nt <u>Search</u> (<i>url to search results pag</i> n Order in Council 888/46 | | May 20, 1946 May 20, 1946 |
| Incorporat <u>Municipal I</u> <u>Status</u> : | ion Histor Boundary Tow Proc May | 'y Documer n clamatior ^y 31, 194 | nt Search (url to search results pag | Effective Date: | • |
| Incorporat <u>Municipal I</u> <u>Status</u> : <u>Authority</u> : <u>Gazette</u> : | ion Histor Boundary Tow Proc May | y Documer n clamatior [,] 31, 194 ned as th | n <u>t Search</u> (<i>url to search results pag</i> n Order in Council 888/46 6, p. 516 | Effective Date: | • |
| Incorporat <u>Municipal I</u> <u>Status</u> : <u>Authority</u> : <u>Gazette</u> : <u>Comments</u> | ion Histor Boundary Tow Proc May S: Forr Villa | 'y Docume n Clamatior ⁷ 31, 194 ned as th ge | n <u>t Search</u> (<i>url to search results pag</i> n Order in Council 888/46 6, p. 516 | Effective Date: Authority Date: | May 20, 1946 |
| Incorporat <u>Municipal I</u> <u>Status</u> : <u>Authority</u> : <u>Gazette</u> : <u>Comments</u> <u>Status</u> : | ion Histor Boundary Tow Proo May s: Forr Silla Ord | 'y Docume n Clamatior ⁷ 31, 194 ned as th ge | nt <u>Search</u> (url to search results page n Order in Council 888/46 6, p. 516 ne Town of Sylvan Lake. | Effective Date: Authority Date: Effective Date: | May 20, 1946 December 30, 1912 |

The Municipal Profiles are a compilation of statistical, financial, and other information about municipalities in the Province of Alberta. The information is based on reports submitted and data made available to Alberta Municipal Affairs as of today. The Ministry is not responsible for the accuracy of the information. Users are encouraged to verify the accuracy of the information contained in the Municipal Profiles before relving on it



Contacts Profile

Created on 6/27/2025 12:49:34PM

Town of Sylvan Lake

Municipal Code: 0310

5012 - 48 Avenue

Fax: 403-887-3660

Sylvan Lake, AB T4S 1G6 Phone: 403-887-2141

Web Site: <u>www.sylvanlake.ca</u> Email: reception@sylvanlake.ca

Hours of Operation:

8:00am-4:30pm Mon-Fri

Mayor

Megan Hanson Email: mhanson@sylvanlake.ca

Councillors

Kjeryn Dakin Graham Parsons Tim Mearns Jas (David) Payne Ian Oostindie Teresa Rilling

Chief Administrative Officer

Dawn Phillips Email: dphillips@sylvanlake.ca

MLA & Constituency

Honourable Devin Dreeshen, Innisfail-Sylvan Lake



Statistics Profile Created on 6/27/2025 12:51:07PM

Town of Sylvan Lake

Municipal Code:0310

Membership in regional services commissions

Sylvan Lake Regional Water Wastewater Commission

| | <u>2021</u> | <u>2020</u> | <u>2019</u> | <u>2018</u> | <u>2017</u> |
|--|-------------|-------------|-------------|-------------|-------------|
| Population | | | 14,816 | 14,816 | 14,816 |
| Total Full-Time Municipal Positions | 124 | 124 | 118 | 106 | 105 |
| Total Area of Municipality (Hectares) | 2,257.0 | 2,257.0 | 2,257.0 | 2,264.0 | 2,264.0 |
| Number of Hamlets (Specialized Municipalities & Municipal Districts Only) | | | | | |
| Length of all Open Roads Maintained (Kilometers) | 97.83 | 98.45 | 98.45 | 98.45 | 97.00 |
| Water Mains Length (Kilometers) | 101.52 | 99.77 | 99.77 | 99.77 | 98.30 |
| Wastewater Mains Length (Kilometers) | 98.22 | 93.48 | 93.48 | 93.48 | 92.10 |
| Storm Drainage Mains Length (Kilometers) | 57.93 | 53.14 | 53.14 | 53.99 | 53.20 |
| Number of Residences (Summer Villages Only) | | | | | |
| Number of Dwelling Units | 6,979 | 6,979 | 6,968 | 6,858 | 6,795 |



Created on 6/27/2025 12:52:59PM

Town of Sylvan Lake

<u>2021</u> 2020 <u>2019</u> Assets \$11,629,600 \$10,901,453 \$29,010,845 Cash and Temporary Investments Taxes & Grants in Place of Taxes Receivable 971,756 Current 906,890 653,132 189,255 Arrears 202,803 254,577 0 0 0 Allowance 0 0 0 **Receivable From Other Governments** 0 0 0 Loans Receivable Trade and Other Receivables 2,473,638 4,726,803 3,872,669 **Debt Charges Recoverable** 0 0 0 Inventories Held for Resale Land 0 0 0 Other 0 0 0 0 0 0 Long Term Investments 0 0 0 Other Current Assets 0 0 0 Other Long Term Assets **Total Financial Assets** \$16,789,723 \$33,725,901 \$15,277,797 Liabilities \$0 \$0 \$0 **Temporary Loans Payable** Payable to Other Governments 0 0 0 5,705,262 6,346,054 6,379,469 Accounts Payable & Accrued Liabilities **Deposit Liabilities** 458,191 641,661 809,215 **Deferred Revenue** 1,439,828 1,210,146 478,236 Long Term Debt 28,951,982 30,334,420 31,938,021 Other Current Liabilities 0 0 0 4,298,000 Other Long Term Liabilities 0 4,098,353 **Total Liabilities** \$41,505,055 \$42,630,634 \$43,902,941 \$(26,227,258) \$(25,840,911) \$(10,177,040) Net Financial Assets (Net Debt) **Non-Financial Assets** \$230,565,004 \$223,404,494 \$208,910,957 **Tangible Capital Assets** Inventory for Consumption 662,926 468,801 510,815 Prepaid Expenses 357,610 314,687 1,368,448 **Total Non-Financial Assets** \$231,585,540 \$224,187,982 \$210,790,220 Accumulated Surplus \$205,358,282 \$198,347,071 \$200,613,180

The Municipal Profiles are a compilation of statistical, financial, and other information about municipalities in the Province of Alberta. The information is based on reports submitted and data made available to Alberta Municipal Affairs as of today. The Ministry is not responsible for the accuracy of the information. Users are encouraged to verify the accuracy of the information contained in the Municipal Profiles before relving on it

Municipal Code: 0310



Created on 6/27/2025 12:52:59PM

| Town of Sylvan Lake | | Ν | lunicipal Code: 0310 |
|-----------------------------------|-------------|-------------|----------------------|
| | <u>2021</u> | <u>2020</u> | <u>2019</u> |
| Accumulated Surplus | | | |
| Unrestricted Surplus | 3,737,153 | 5,960,338 | 12,506,416 |
| Restricted Surplus | 8,107 | 1,321,798 | 12,395,473 |
| Equity in Tangible Capital Assets | 201,613,022 | 191,064,935 | 175,711,291 |

| | <u>2021</u> | <u>2020</u> | <u>2019</u> |
|------------------------|-------------|-------------|-------------|
| Debt Limit Information | | | |
| Debt limit | 57,002,435 | 55,903,698 | 57,958,989 |
| Actual debt | 28,951,982 | 30,334,420 | 31,938,021 |
| Debt servicing limit | 9,500,406 | 9,317,283 | 9,659,832 |
| Actual servicing | 2,341,286 | 2,341,286 | 2,611,286 |
| | | | |
| Education Taxes | 6,736,797 | 6,765,361 | 6,656,259 |

lberta Government

Property Tax Rates Profile

Created on 6/27/2025 12:53:47PM

Municipal Code:

Property Tax Rates (expressed in mills)

Assessment Profile

1berta

Government

Created on 6/27/2025 12:55:06PM

| Town of Sylvan Lake | | | Municipal Code: 0310 |
|---|---------------------------|---------------------------|----------------------|
| | <u>2024</u> | <u>2023</u> | <u>2022</u> |
| Equalized Assessment | | | |
| Residential | \$2,408,356,673 | \$2,209,620,059 | \$2,144,543,489 |
| Farmland | 364,200 | 357,770 | 357,770 |
| Non-residential | 318,035,600 | 307,338,797 | 305,690,510 |
| Non-residential linear | 23,100,350 | 22,056,330 | 21,395,500 |
| Non-residential railway | 0 | 0 | 0 |
| Non-res. co-generating M&E | 0 | 0 | 0 |
| Machinery and equipment | 1,154,120 | 1,399,050 | 1,649,470 |
| Total = | \$2,751,010,943 | \$2,540,772,006 | \$2,473,636,739 |
| Equalized municipal tax rates* | 0 | 0 | 0.0068 |
| * The formula is to divide prior year's Municipal | Property Taxes by current | year's Total Equalized As | sessment |
| Assessment Statistics | | | |
| Total assessment services cost | \$0 | \$0 | \$0 |
| Number of Asst. Complaints Heard by Assessment Review Board | 0 | 0 | 0 |

| Gove | erta | | Location and History Profile Created on 6/27/2025 12:47:39PM | | |
|--|---|--|--|---|---------------------------------|
| Town | of Taber | | | | Municipal Code: 03 |
| Location | Description | n | View Location Map (url to the pdf locat | ion map) | |
| Twp | Rge | Mer | | Longitude | Latitude |
| 10 | 16 | W4 | | 112°9' | 49°49' |
| Incorpora | ation Histor | у У | District of Taber | | |
| Incorpora Municipa | ation Histor | 'y Docume | District of Taber nt Search (url to search results page of | | |
| Incorpora <u>Municipa</u> <u>Status</u> : | ation Histor Il Boundary Tow | 'y Docume n | nt Search (url to search results page of | Effective Date: | • |
| Incorpora <u>Municipa</u> <u>Status</u> : <u>Authority</u> | ation Histor Il Boundary Tow y : Prod | 'y <u>Docume</u> n clamatior | nt Search (url to search results page of n Order in Council 391/07 | | July 01, 1907 June 14, 1907 |
| Incorpora <u>Municipa</u> <u>Status</u> : <u>Authority</u> <u>Gazette</u> : | ation Histor Il Boundary Tow <u>y</u> : Proc Jul 3 | y Docume n clamatior 31, 1907 | <u>nt Search</u> (<i>url to search results page of</i> n Order in Council 391/07 , p. 4 | Effective Date: | • |
| Incorpora <u>Municipa</u> <u>Status</u> : <u>Authority</u> <u>Gazette</u> : | ation Histor Il Boundary Tow <u>y</u> : Proc Jul 3 | y Docume n clamatior 31, 1907 | nt Search (url to search results page of n Order in Council 391/07 | Effective Date: | • |
| Incorpora <u>Municipa</u> <u>Status</u> : <u>Authority</u> | ation Histor Il Boundary Tow <u>y</u> : Proc Jul 3 | y Docume n clamatior 31, 1907 cted as th | <u>nt Search</u> (<i>url to search results page of</i> n Order in Council 391/07 , p. 4 | Effective Date: | • |
| Incorpora <u>Municipa</u> <u>Status</u> : <u>Authority</u> <u>Gazette</u> : <u>Commer</u> | ation Histor I Boundary Tow Y: Proo Jul 3 Its: Erec Villa | y Docume n clamatior 31, 1907 cted as th ge | <u>nt Search</u> (<i>url to search results page of</i> n Order in Council 391/07 , p. 4 | Effective Date: Authority Date: | June 14, 1907 |
| Incorpora Municipa Status: Authority Gazette: Commen Status: | ation Histor Il Boundary Tow y: Proo Jul 3 <u>Jul 3</u> <u>its</u> : Erec Villa y: Ord Mar | b Docume n clamatior 31, 1907 cted as th ge er in Cou 31, 1908 | nt <u>Search</u> <i>(url to search results page of</i> n Order in Council 391/07 , p. 4 ne Town of Taber. | Effective Date: Authority Date: Effective Date: | June 14, 1907 March 15, 1905 |



Contacts Profile

Created on 6/27/2025 12:49:35PM

Town of Taber

Municipal Code: 0311

A-4900 - 50 Street

Taber, AB T1G 1T1 Phone: 403-223-5500

Fax: 403-223-5530

Web Site: www.taber.ca

Email: town@taber.ca

Hours of Operation:

8:30am-4:30pm Mon-Fri

Mayor

Andrew Prokop Email: andrew.prokop@taber.ca

Councillors

Garth Bekkering Monica McLean Frederick John Brewin Daniel Remfert Carolyn Elizabeth Firth Joanne Margaret Sorensen

Chief Administrative Officer

Derrin Thibault Email: cao@taber.ca

MLA & Constituency

Honourable Grant Hunter, Taber-Warner



Statistics Profile Created on 6/27/2025 12:51:07PM

Town of Taber

Municipal Code:0311

Membership in regional services commissions

(None)

| | <u>2021</u> | <u>2020</u> | <u>2019</u> | <u>2018</u> | <u>2017</u> |
|--|-------------|-------------|-------------|-------------|-------------|
| Population | | | 8,428 | 8,428 | 8,428 |
| Total Full-Time Municipal Positions | 93 | 99 | 98 | 93 | 70 |
| Total Area of Municipality (Hectares) | 1,949.0 | 1,949.0 | 1,947.0 | 1,566.0 | 1,566.0 |
| Number of Hamlets (Specialized Municipalities & Municipal Districts Only) | | | | | |
| Length of all Open Roads Maintained (Kilometers) | 89.15 | 88.78 | 84.88 | 84.65 | 84.50 |
| Water Mains Length (Kilometers) | 81.55 | 81.55 | 80.16 | 79.77 | 79.77 |
| Wastewater Mains Length (Kilometers) | 84.45 | 84.45 | 84.02 | 83.62 | 83.62 |
| Storm Drainage Mains Length (Kilometers) | 28.50 | 28.50 | 27.92 | 27.45 | 27.45 |
| Number of Residences (Summer Villages Only) | | | | | |
| Number of Dwelling Units | 3,421 | 3,390 | 3,371 | 3,365 | 3,207 |

berta Government

Municipal Code: 0311

Created on 6/27/2025 12:52:59PM

Town of Taber

| Acceto | <u>2021</u> | <u>2020</u> | <u>2019</u> |
|---|---------------|---------------|---------------|
| Assets | \$15,411,617 | \$16,605,787 | \$16,960,030 |
| Cash and Temporary Investments Taxes & Grants in Place of Taxes Receivable | φ15,411,017 | φ10,005,767 | \$10,900,030 |
| | 569,030 | 517,084 | 514,114 |
| Current Arrears | 236,200 | 171,093 | 162,880 |
| Allowance | 230,200 | 0 | 102,000 |
| Receivable From Other Governments | 1,741,278 | 251,555 | 757,862 |
| Loans Receivable | 15,529 | 20,171 | 2,753 |
| Trade and Other Receivables | 3,664,528 | 1,389,443 | 1,574,983 |
| Debt Charges Recoverable | 1,327,088 | 1,351,614 | 364,844 |
| Inventories Held for Resale | 1,027,000 | 1,001,014 | 004,044 |
| Land | 0 | 0 | 0 |
| Other | 0 | 0 | 0 |
| Long Term Investments | 760,484 | 859,034 | 842,601 |
| Other Current Assets | 1,489 | 121 | 66 |
| Other Long Term Assets | 0 | 0 | 0 |
| Total Financial Assets | \$23,727,243 | \$21,165,902 | \$21,180,133 |
| Liabilities - | | | |
| Temporary Loans Payable | \$0 | \$0 | \$0 |
| Payable to Other Governments | 89,293 | 130,753 | 123,975 |
| Accounts Payable & Accrued Liabilities | 2,160,070 | 2,270,441 | 2,601,125 |
| Deposit Liabilities | 345,512 | 211,469 | 358,200 |
| Deferred Revenue | 5,166,582 | 4,911,190 | 4,608,975 |
| Long Term Debt | 13,844,331 | 9,312,468 | 8,381,369 |
| Other Current Liabilities | 0 | 0 | 0 |
| Other Long Term Liabilities | 296,044 | 280,539 | 255,603 |
| Total Liabilities | \$21,901,832 | \$17,116,860 | \$16,329,247 |
| Net Financial Assets (Net Debt) | \$1,825,411 | \$4,049,042 | \$4,850,886 |
| Non-Financial Assets | | | |
| Tangible Capital Assets | \$138,397,547 | \$137,548,034 | \$133,575,382 |
| Inventory for Consumption | 206,821 | 191,816 | 241,703 |
| Prepaid Expenses | 62,928 | 66,223 | 947,367 |
| Total Non-Financial Assets | \$145,655,698 | \$140,359,284 | \$137,233,342 |
| Accumulated Surplus | \$147,481,109 | \$144,408,326 | \$142,084,228 |



Created on 6/27/2025 12:52:59PM

| Town of Taber | | | Municipal Code: 0311 |
|-----------------------------------|-------------|-------------|----------------------|
| Accumulated Surplus | <u>2021</u> | <u>2020</u> | <u>2019</u> |
| Unrestricted Surplus | 623,955 | 392,852 | 550,453 |
| Restricted Surplus | 14,885,382 | 11,853,616 | 14,150,022 |
| Equity in Tangible Capital Assets | 131,971,772 | 132,161,858 | 127,383,753 |

| | <u>2021</u> | <u>2020</u> | <u>2019</u> |
|------------------------|-------------|-------------|-------------|
| Debt Limit Information | | | |
| Debt limit | 36,854,699 | 37,955,334 | 36,126,971 |
| Actual debt | 13,844,331 | 9,312,468 | 8,381,369 |
| Debt servicing limit | 6,142,445 | 6,325,889 | 6,021,162 |
| Actual servicing | 1,671,844 | 1,320,219 | 1,216,526 |
| | | | |
| Education Taxes | 2,825,720 | 2,694,657 | 2,720,261 |

lberta Government

Property Tax Rates Profile

Created on 6/27/2025 12:53:47PM

Municipal Code:

Property Tax Rates (expressed in mills)

1berta Government

Assessment Profile

Created on 6/27/2025 12:55:07PM

| Town of Taber | | | Municipal Code: 0311 |
|---|-----------------------------|---------------------------|----------------------|
| | <u>2024</u> | <u>2023</u> | <u>2022</u> |
| Equalized Assessment | | | |
| Residential | \$851,212,944 | \$783,236,821 | \$750,978,240 |
| Farmland | 229,400 | 225,380 | 226,770 |
| Non-residential | 250,335,002 | 245,754,094 | 235,049,737 |
| Non-residential linear | 18,943,920 | 18,092,920 | 17,381,310 |
| Non-residential railway | 0 | 0 | 0 |
| Non-res. co-generating M&E | 502,360 | 471,530 | 460,170 |
| Machinery and equipment | 72,190,860 | 68,254,010 | 67,973,470 |
| Total = | \$1,193,414,486 | \$1,116,034,755 | \$1,072,069,697 |
| Equalized municipal tax rates* | 0 | 0 | 0.0090 |
| * The formula is to divide prior year's Municipal | I Property Taxes by current | year's Total Equalized As | sessment |
| Assessment Statistics | | | |
| Total assessment services cost | \$0 | \$0 | \$0 |
| Number of Asst. Complaints Heard by Assessment Review Board | 0 | 0 | 0 |

| Ab | ernment | | Location and History Profile Created on 6/27/2025 12:47:39PM | |
|--|--|--|--|---|
| Town | of Thors | by | | Municipal Code: 03 |
| Location | Description | 1 | View Location Map (url to the pdf location map) | |
| Twp 49 | Rge 1 | Mer W5 | Longitude 114°3' | Latitude 53°14' |
| | ighbour: Lee | | inty | |
| Incorpor Municipa | ation Histor | y Docume | nt <u>Search</u> (url to search results page of Annexation PDF's) | |
| Incorpor <u>Municipa</u> <u>Status</u> : | ation Histor | y Docume | nt <u>Search</u> (url to search results page of Annexation PDF's) | January 01, 2017 |
| Incorpor <u>Municipa</u> <u>Status</u> : <u>Authorit</u> | ation Histor al Boundary [Towr y: O.C. | y Docume | nt <u>Search</u> (url to search results page of Annexation PDF's) | • |
| Incorpor <u>Municipa</u> <u>Status</u> : <u>Authorit</u> <u>Gazette</u> : | ation Histor al Boundary I Towr y : O.C. | y Docume 1 344/20 ctive Jar | nt <u>Search</u> (url to search results page of Annexation PDF's) | December 13, 2016 |
| Incorpor <u>Municipa</u> <u>Status</u> : <u>Authorit</u> <u>Gazette</u> : <u>Commer</u> | ation Histor al Boundary I Towr y: O.C. <u>nts</u> : Effect | y Docume 344/20 ctive Jar sby. | nt Search (url to search results page of Annexation PDF's) <u>Effective Date</u> : 16 <u>Authority Date</u> : | December 13, 2016 he Town of |
| Incorpor Municipa | ation Histor al Boundary I Towr y: O.C. <u>nts</u> : Effect Thor Villag | y Docume 344/20 ctive Jar sby. | nt Search (url to search results page of Annexation PDF's) <u>Effective Date</u> : 16 <u>Authority Date</u> : nuary 1, 2017, the status of the Village of Thorsby changes to th <u>Effective Date</u> : | December 13, 2016 |
| Incorpor Municipa Status: Authorit Gazette: Commer Status: | ration Histor al Boundary I Towr y: O.C. nts: Effec Thor Villag y: Minis Jan | y Docume 344/20 ctive Jar sby. ge sterial O 14 1950 | nt Search (url to search results page of Annexation PDF's) Effective Date: 16 Authority Date: nuary 1, 2017, the status of the Village of Thorsby changes to the prder Effective Date: Authority Date: | December 13, 2016 he Town of December 31, 1949 December 29, 1949 |

The Municipal Profiles are a compilation of statistical, financial, and other information about municipalities in the Province of Alberta. The information is based on reports submitted and data made available to Alberta Municipal Affairs as of today. The Ministry is not responsible for the accuracy of the information. Users are encouraged to verify the accuracy of the information contained in the Municipal Profiles before relving on it



Contacts Profile

Created on 6/27/2025 12:49:35PM

Town of Thorsby

Web Site: <u>www.thorsby.ca</u>

Email:

Hours of Operation: 8:30am-4:30pm Mon-Fri

Mayor

Darryl Hostyn Email: DHostyn@thorsby.ca

Councillors

Cory Gilbert Shelley Rasch

Johnathan Miller

Tracy Musson

Chief Administrative Officer

Donna Tona Email: dtona@thorsby.ca

MLA & Constituency

Andrew Boitchenko, Drayton Valley-Devon

The Municipal Profiles are a compilation of statistical, financial, and other information about municipalities in the Province of Alberta. The information is based on reports submitted and data made available to Alberta Municipal Affairs as of today. The Ministry is not responsible for the accuracy of the information. Users are encouraged to verify the accuracy of the information contained in the Municipal Profiles before relying on it

Municipal Code: 0315

PO Box 297 Thorsby, AB TOC 2P0 Phone: 780-789-3935 Fax: 780-789-3779



Statistics Profile Created on 6/27/2025 12:51:07PM

Town of Thorsby

Municipal Code:0315

Membership in regional services commissions

(None)

| | <u>2021</u> | <u>2020</u> | <u>2019</u> | <u>2018</u> | <u>2017</u> |
|--|-------------|-------------|-------------|-------------|-------------|
| Population | | | 1,015 | 1,015 | 1,015 |
| Total Full-Time Municipal Positions | 12 | 12 | 9 | 8 | 9 |
| Total Area of Municipality (Hectares) | 369.0 | 369.0 | 369.0 | 371.0 | 371.0 |
| Number of Hamlets (Specialized Municipalities & Municipal Districts Only) | | | | | |
| Length of all Open Roads Maintained (Kilometers) | 32.00 | 32.00 | 32.00 | 32.00 | 32.00 |
| Water Mains Length (Kilometers) | 30.00 | 30.00 | 30.00 | 30.00 | 30.00 |
| Wastewater Mains Length (Kilometers) | 28.10 | 28.10 | 28.10 | 28.10 | 28.10 |
| Storm Drainage Mains Length (Kilometers) | 6.20 | 6.20 | 6.20 | 6.20 | 6.20 |
| Number of Residences (Summer Villages Only) | | | | | |
| Number of Dwelling Units | 470 | 470 | 443 | 443 | 443 |

lberta Government

Created on 6/27/2025 12:52:59PM

Town of Thorsby

| Accesta | <u>2021</u> | <u>2020</u> | <u>2019</u> |
|---|------------------|--|---------------------|
| Assets | ¢1 EE0 170 | ¢1 645 420 | ¢1 701 042 |
| Cash and Temporary Investments Taxes & Grants in Place of Taxes Receivable | \$1,558,178 | \$1,645,430 | \$1,791,943 |
| | 95 015 | E2 920 | 75 005 |
| Current | 85,015 70,223 | 53,839 | 75,885 |
| Arrears | 0 | 56,116 (11,135) | 65,009 |
| Allowance Receivable From Other Governments | 701,782 | 1,187,956 | (21,039) 518,668 |
| Loans Receivable | 01,782 | 1,107,950 | 0 |
| Trade and Other Receivables | 346,704 | 99,411 | 76,952 |
| | 0 | 99,411 | 10,952 |
| Debt Charges Recoverable Inventories Held for Resale | 0 | 0 | 0 |
| Land | 0 | 0 | 0 |
| Other | 0 | 0 | 0 |
| | 0 | 0 | 0 |
| Long Term Investments Other Current Assets | 0 | 0 | 0 |
| Other Long Term Assets | 0 | 0 | 0 |
| | \$2,761,902 | \$3,031,617 | \$2,507,418 |
| Liabilities — | <i>\\</i> | <i>\(\\\\\\\\\\\\\\\\\\\\\\\\\\\\\\\\\\\</i> | \$2,007,410 |
| Temporary Loans Payable | \$0 | \$0 | \$0 |
| Payable to Other Governments | 0 | 0 | 0 |
| Accounts Payable & Accrued Liabilities | 444,205 | 176,671 | 231,270 |
| Deposit Liabilities | 0 | 0 | 1,466 |
| Deferred Revenue | 799,530 | 901,810 | 643,862 |
| Long Term Debt | 2,839,211 | 3,086,838 | 3,358,049 |
| Other Current Liabilities | 0 | 0 | 0 |
| Other Long Term Liabilities | 0 | 0 | 0 |
| Total Liabilities | \$4,082,946 | \$4,165,319 | \$4,234,647 |
| Net Financial Assets (Net Debt) | \$(1,321,044) | \$(1,133,702) | \$(1,727,229) |
| Non-Financial Assets | | | |
| Tangible Capital Assets | \$16,301,583 | \$16,598,412 | \$17,207,858 |
| Inventory for Consumption | 0 | 0 | 0 |
| Prepaid Expenses | 36,539 | 8,636 | 6,454 |
| Total Non-Financial Assets | \$16,338,122 | \$16,607,048 | \$17,214,312 |
| Accumulated Surplus | \$15,017,078 | \$15,473,346 | \$15,487,083 |

The Municipal Profiles are a compilation of statistical, financial, and other information about municipalities in the Province of Alberta. The information is based on reports submitted and data made available to Alberta Municipal Affairs as of today. The Ministry is not responsible for the accuracy of the information. Users are encouraged to verify the accuracy of the information contained in the Municipal Profiles before reliving on it

Municipal Code: 0315



Created on 6/27/2025 12:52:59PM

| Town of Thorsby | | Μι | unicipal Code: 0315 |
|-----------------------------------|-------------|-------------|---------------------|
| | <u>2021</u> | <u>2020</u> | <u>2019</u> |
| Accumulated Surplus | | | |
| Unrestricted Surplus | 501,887 | 1,064,105 | 736,203 |
| Restricted Surplus | 1,052,819 | 897,630 | 901,071 |
| Equity in Tangible Capital Assets | 13,462,372 | 13,511,611 | 13,849,809 |

| | <u>2021</u> | <u>2020</u> | <u>2019</u> |
|------------------------|-------------|-------------|-------------|
| Debt Limit Information | | | |
| Debt limit | 4,071,999 | 4,477,203 | 4,695,060 |
| Actual debt | 2,839,211 | 3,086,838 | 3,358,049 |
| Debt servicing limit | 678,667 | 746,201 | 782,510 |
| Actual servicing | 341,504 | 341,504 | 375,431 |
| | | | |
| Education Taxes | 277,813 | 265,418 | 272,133 |

lberta Government

Property Tax Rates Profile

Created on 6/27/2025 12:53:47PM

Municipal Code:

Property Tax Rates (expressed in mills)

1berta Government

Assessment Profile

Created on 6/27/2025 12:55:07PM

| Town of Thorsby | | Λ | /unicipal Code: 0315 |
|---|-----------------------------|----------------------------|----------------------|
| | <u>2024</u> | <u>2023</u> | <u>2022</u> |
| Equalized Assessment | | | |
| Residential | \$81,232,745 | \$79,569,293 | \$76,015,477 |
| Farmland | 0 | 0 | 0 |
| Non-residential | 18,312,006 | 15,632,724 | 18,957,136 |
| Non-residential linear | 3,188,070 | 2,679,660 | 2,638,840 |
| Non-residential railway | 0 | 0 | 0 |
| Non-res. co-generating M&E | 0 | 0 | 0 |
| Machinery and equipment | 968,860 | 909,400 | 887,500 |
| Total = | \$103,701,681 | \$98,791,077 | \$98,498,953 |
| Equalized municipal tax rates* | 0 | 0 | 0.0123 |
| * The formula is to divide prior year's Municipal | Property Taxes by current y | ear's Total Equalized Asse | essment |
| Assessment Statistics | | | |
| Total assessment services cost | \$0 | \$0 | \$0 |
| Number of Asst. Complaints Heard by Assessment Review Board | 0 | 0 | 0 |

| Gover | rnment | | Created on 6/27/2025 12:47:39PM | |
|---|--|--|--|---------------------------------------|
| Town c | of Three | Hills | | Municipal Code: 03 |
| Location D | Descriptio | n | View Location Map (url to the pdf location map) | |
| Twp 31 | Rge 24 | Mer W4 | Longitude 113°16' | Latitude 51°42' |
| ncorporat | tion Histor | у | | |
| Incorporat Municipal | tion Histor Boundary | 'y Docume | nt Search (url to search results page of Annexation PDF's) | January 01, 1020 |
| Incorporat Municipal <u>Status</u> : | tion Histor Boundary Tow | 'y Docume n | nt <u>Search</u> (url to search results page of Annexation PDF's) <u>Effective Date</u> : | January 01, 1929 November 30, 1928 |
| Incorporat <u>Municipal</u> <u>Status</u> : <u>Authority</u> : | tion Histor Boundary Tow : Proc | 'y <u>Docume</u> n clamatior | nt Search (url to search results page of Annexation PDF's) <u>Effective Date</u> : n Order in Council 1517/28 <u>Authority Date</u> : | • |
| Incorporat Municipal Status: Authority: Gazette: | tion Histor Boundary Tow : Proc Dec | 'y Docume n clamatior 15, 1928 | nt <u>Search</u> (url to search results page of Annexation PDF's) <u>Effective Date</u> : | • |
| Incorporat Municipal <u>Status</u> : | tion Histor Boundary Tow : Proc Dec | 'y <u>Docume</u> n clamatior 15, 1928 cted as tl | nt Search (url to search results page of Annexation PDF's) Effective Date: n Order in Council 1517/28 Authority Date: 3, Vol.24, No.23 | • |
| Incorporat <u>Municipal</u> <u>Status</u> : <u>Authority</u> : <u>Gazette</u> : <u>Comment</u> | tion Histor Boundary Tow : Proc Dec <u>s</u> : Erec Villa | y Docume n clamatior 15, 1928 cted as th ge | nt Search (url to search results page of Annexation PDF's) Effective Date: n Order in Council 1517/28 Authority Date: 3, Vol.24, No.23 he Town of Three Hills. | November 30, 1928 June 14, 1912 |
| Incorporat Municipal Status: Authority: Gazette: Comment Status: | tion Histor Boundary Tow : Proc Dec <u>ts</u> : Erec Villa : Orde | Ty Docume n clamatior 15, 1928 cted as th ge ge er in Cou | nt Search (url to search results page of Annexation PDF's) Effective Date: n Order in Council 1517/28 Authority Date: 3, Vol.24, No.23 he Town of Three Hills. Effective Date: | November 30, 192 June 14, 191 |

The Municipal Profiles are a compilation of statistical, financial, and other information about municipalities in the Province of Alberta. The information is based on reports submitted and data made available to Alberta Municipal Affairs as of today. The Ministry is not responsible for the accuracy of the information. Users are encouraged to verify the accuracy of the information contained in the Municipal Profiles before relving on it



Contacts Profile

Created on 6/27/2025 12:49:36PM

Town of Three Hills

Web Site: www.threehills.ca Email: info@threehills.ca

Hours of Operation:

8:30am-4:00pm Mon-Fri

Mayor

Raymond Wildeman Email: rwildeman@threehills.ca

Councillors

Dennis Hazelton Marilyn Sept

Miriam Kirk

Byrne Lammle

Chief Administrative Officer

Ryan Leuzinger Email: cao@threehills.ca

MLA & Constituency

Honourable Nathan Cooper, Olds-Didsbury-Three Hills

The Municipal Profiles are a compilation of statistical, financial, and other information about municipalities in the Province of Alberta . The information is based on reports submitted and data made available to Alberta Municipal Affairs as of today. The Ministry is not responsible for the accuracy of the information. Users are encouraged to verify the accuracy of the information contained in the Municipal Profiles before relvina on it 1

Municipal Code: 0316

PO Box 610 Three Hills, AB T0M 2A0 Phone: 403-443-5822 Fax:



Statistics Profile Created on 6/27/2025 12:51:07PM

Town of Three Hills

Municipal Code:0316

Membership in regional services commissions

(None)

| | <u>2021</u> | <u>2020</u> | <u>2019</u> | <u>2018</u> | <u>2017</u> |
|--|-------------|-------------|-------------|-------------|-------------|
| Population | | | 3,212 | 3,212 | 3,212 |
| Total Full-Time Municipal Positions | 29 | 26 | 26 | 32 | 30 |
| Total Area of Municipality (Hectares) | 673.0 | 673.0 | 673.0 | 687.0 | 687.0 |
| Number of Hamlets (Specialized Municipalities & Municipal Districts Only) | | | | | |
| Length of all Open Roads Maintained (Kilometers) | 42.62 | 42.62 | 42.62 | 42.62 | 31.37 |
| Water Mains Length (Kilometers) | 64.38 | 64.38 | 64.38 | 64.38 | 54.57 |
| Wastewater Mains Length (Kilometers) | 26.43 | 26.43 | 26.43 | 26.43 | 26.43 |
| Storm Drainage Mains Length (Kilometers) | 5.26 | 5.26 | 5.26 | 5.26 | 5.26 |
| Number of Residences (Summer Villages Only) | | | | | |
| Number of Dwelling Units | 1,380 | 1,377 | 1,377 | 1,377 | 1,377 |

hosta

Created on 6/27/2025 12:52:59PM

Town of Three Hills

<u>2021</u> 2020 <u>2019</u> Assets \$10,382,220 \$11,564,648 \$18,351,277 Cash and Temporary Investments Taxes & Grants in Place of Taxes Receivable Current 138,849 238,418 96,312 Arrears 76,194 81,747 55,725 0 0 0 Allowance 1,146,769 2,606,932 6,744,270 **Receivable From Other Governments** 323,891 111,448 117,673 Loans Receivable Trade and Other Receivables 373,494 1,355,095 519,555 **Debt Charges Recoverable** 0 0 0 Inventories Held for Resale Land 806.675 738,240 839,413 Other 22,816 5,136 26,026 50 50 70 Long Term Investments 0 0 0 Other Current Assets 0 0 0 Other Long Term Assets **Total Financial Assets** \$13,270,958 \$16,701,714 \$26,750,321 Liabilities \$0 \$0 \$0 **Temporary Loans Payable** Payable to Other Governments 0 0 0 929,331 1,788,356 1,203,714 Accounts Payable & Accrued Liabilities **Deposit Liabilities** 93,915 98,075 168,756 **Deferred Revenue** 2,610,870 2,664,876 10,285,090 Long Term Debt 6,834,800 7,287,347 7,797,364 Other Current Liabilities 0 0 0 451,404 367,404 Other Long Term Liabilities 0 **Total Liabilities** \$10,920,320 \$12,290,058 \$19,822,328 \$2,350,638 \$4,411,656 \$6,927,993 Net Financial Assets (Net Debt) **Non-Financial Assets** \$56,804,468 \$53,373,878 \$41,447,679 **Tangible Capital Assets** Inventory for Consumption 130,191 117,087 171,789 Prepaid Expenses 300 6.359 50,717 **Total Non-Financial Assets** \$56,934,959 \$53,497,324 \$41,670,185 **Accumulated Surplus** <u>\$59,285,597</u> \$57,908,980 \$48,598,178

The Municipal Profiles are a compilation of statistical, financial, and other information about municipalities in the Province of Alberta. The information is based on reports submitted and data made available to Alberta Municipal Affairs as of today. The Ministry is not responsible for the accuracy of the information. Users are encouraged to verify the accuracy of the information contained in the Municipal Profiles before relving on it

Municipal Code: 0316



Created on 6/27/2025 12:52:59PM

| Town of Three Hills | | Μι | inicipal Code: 0316 |
|-----------------------------------|-------------|-------------|---------------------|
| | <u>2021</u> | <u>2020</u> | <u>2019</u> |
| Accumulated Surplus | | | |
| Unrestricted Surplus | 716,367 | 3,378,352 | 7,529,279 |
| Restricted Surplus | 8,599,562 | 8,444,097 | 7,418,584 |
| Equity in Tangible Capital Assets | 49,969,668 | 46,086,531 | 33,650,315 |

| | <u>2021</u> | <u>2020</u> | <u>2019</u> |
|------------------------|-------------|-------------|-------------|
| Debt Limit Information | | | |
| Debt limit | 12,715,338 | 12,852,755 | 13,239,822 |
| Actual debt | 6,834,800 | 7,287,347 | 7,797,364 |
| Debt servicing limit | 2,119,223 | 2,142,126 | 2,206,637 |
| Actual servicing | 625,986 | 657,137 | 729,579 |
| | | | |
| Education Taxes | 884,315 | 896,066 | 856,742 |

lberta Government

Property Tax Rates Profile

Created on 6/27/2025 12:53:47PM

Municipal Code:

Property Tax Rates (expressed in mills)

Assessment Profile

1berta

Government

Created on 6/27/2025 12:55:07PM

| Town of Three Hills | | | | |
|---|-----------------------------|----------------------------|---------------|--|
| | <u>2024</u> | <u>2023</u> | <u>2022</u> | |
| Equalized Assessment | | | | |
| Residential | \$278,903,157 | \$266,264,420 | \$256,247,563 | |
| Farmland | 211,000 | 210,560 | 210,560 | |
| Non-residential | 56,481,970 | 57,093,103 | 54,469,979 | |
| Non-residential linear | 5,259,450 | 4,918,150 | 4,841,860 | |
| Non-residential railway | 0 | 0 | 0 | |
| Non-res. co-generating M&E | 0 | 0 | 0 | |
| Machinery and equipment | 1,656,090 | 1,569,890 | 1,329,330 | |
| Total = | \$342,511,667 | \$330,056,123 | \$317,099,292 | |
| Equalized municipal tax rates* | 0 | 0 | 0.0104 | |
| * The formula is to divide prior year's Municipal | Property Taxes by current y | year's Total Equalized Ass | sessment | |
| Assessment Statistics | | | | |
| Total assessment services cost | \$0 | \$0 | \$0 | |
| Number of Asst. Complaints Heard by Assessment Review Board | 0 | 0 | 0 | |

| Gover | nment | | Location and History Profil Created on 6/27/2025 12:47:40PM | | |
|---|---|---|--|---|--|
| Town o | of Tofield | d | | | Municipal Code: 03 |
| Location D |)escriptio | ı | View Location Map (url to the pdf loca | tion map) | |
| Twp | Rge | Mer | | Longitude | Latitude |
| 51 | 19 | W4 | | 112°40' | 53°22' |
| Incorporat | ion Histor | у | | | |
| Incorporat | ion Histor | у | unty <u>nt Search</u> (url to search results page of | f Annexation PDF's) | |
| Incorporat | ion Histor | 'y Docume | | f Annexation PDF's) Effective Date: | September 10, 1909 |
| | t ion Histor Boundary Tow | 'y Docume n | | | September 10, 1909 September 10, 1909 |
| Incorporat Municipal <u>Status</u> : | tion Histor Boundary Tow Orde Sep | y Docume n er in Cou 30, 190 | <u>nt Search</u> (url to search results page of uncil 570/09 9, p. 2 | Effective Date: | • |
| Incorporat Municipal Status: Authority: Gazette: | tion Histor Boundary Tow Orde Sep | y Docume n er in Cou 30, 190 | nt Search (url to search results page of uncil 570/09 | Effective Date: | • |
| Incorporat <u>Municipal</u> <u>Status</u> : <u>Authority</u> : | tion Histor Boundary Tow Orde Sep | y Docume n er in Cou 30, 190 cted as ti | <u>nt Search</u> (url to search results page of uncil 570/09 9, p. 2 | Effective Date: | • |
| Incorporat <u>Municipal</u> <u>Status</u> : <u>Authority</u> : <u>Gazette</u> : <u>Comment</u> | tion Histor Boundary Tow Orde Sep <u>s</u> : Erec Villa | y Docume n er in Cou 30, 190 cted as ti | <u>nt Search</u> (url to search results page of uncil 570/09 9, p. 2 | Effective Date: Authority Date: | September 10, 1909 |
| Incorporat Municipal Status: Authority: Gazette: Comment Status: | tion Histor Boundary Tow Orde Sep <u>s</u> : Erec Villa Orde | y Docume n er in Cou 30, 190 cted as ti | nt Search (url to search results page of uncil 570/09 9, p. 2 he Town of Tofield. uncil 528/07 | Effective Date: Authority Date: Effective Date: | September 10, 1909 September 09, 1907 |



Contacts Profile

Created on 6/27/2025 12:49:36PM

Town of Tofield

Municipal Code: 0318

Tofield, AB T0B 4J0 Phone: 780-662-3269

Fax: 780-662-3929

PO Box 30

Web Site: <u>www.tofieldalberta.ca</u> Email: adminclerk@tofieldalberta.ca

Hours of Operation:

8:30am-4:30pm Mon-Fri

Mayor

Debora Lynn Dueck Email: mayor@tofieldalberta.ca

Councillors

Brenda Lee Yvette Chehade Larry Tiedemann

Harold Neale Conquest

Norman Leanard Martineau

Chief Administrative Officer

Jeff Edwards Email: jedwards@tofieldalberta.ca

MLA & Constituency

Jackie Lovely, Camrose



Statistics Profile Created on 6/27/2025 12:51:08PM

Town of Tofield

Municipal Code:0318

Membership in regional services commissions

Beaver Emergency Services Commission

Highway 14 Regional Water Services Commission

| | <u>2021</u> | <u>2020</u> | <u>2019</u> | <u>2018</u> | <u>2017</u> |
|--|-------------|-------------|-------------|-------------|-------------|
| Population | | | 2,081 | 2,081 | 2,081 |
| Total Full-Time Municipal Positions | 15 | 15 | 15 | 16 | 16 |
| Total Area of Municipality (Hectares) | 861.0 | 861.0 | 861.0 | 903.8 | 903.8 |
| Number of Hamlets (Specialized Municipalities & Municipal Districts Only) | | | | | |
| Length of all Open Roads Maintained (Kilometers) | 25.20 | 25.20 | 25.20 | 25.20 | 25.20 |
| Water Mains Length (Kilometers) | 16.00 | 16.00 | 16.00 | 16.00 | 16.00 |
| Wastewater Mains Length (Kilometers) | 15.00 | 15.00 | 15.00 | 15.00 | 15.00 |
| Storm Drainage Mains Length (Kilometers) | 1.00 | 1.00 | 1.00 | 1.00 | 1.00 |
| Number of Residences (Summer Villages Only) | | | | | |
| Number of Dwelling Units | 1,062 | 1,062 | 1,062 | 1,061 | 1,060 |

nontra 1

Created on 6/27/2025 12:53:00PM

Town of Tofield

<u>2021</u> 2020 <u>2019</u> Assets \$2,286,074 \$1,040,795 \$3,296,118 Cash and Temporary Investments Taxes & Grants in Place of Taxes Receivable Current 317,740 367,133 370,037 Arrears 256,414 277,381 109,615 0 0 0 Allowance 224,076 218,273 375,331 **Receivable From Other Governments** 0 Loans Receivable 0 0 Trade and Other Receivables 226,191 181.095 209.099 **Debt Charges Recoverable** 0 0 0 Inventories Held for Resale Land 255,000 255,000 255,000 Other 0 0 0 711.861 659.085 0 Long Term Investments 1,641,907 1,622,178 1,594,203 Other Current Assets Other Long Term Assets 0 0 0 **Total Financial Assets** \$6,876,263 \$3,954,080 \$5,919,263 Liabilities \$0 \$0 \$0 **Temporary Loans Payable** Payable to Other Governments 0 0 0 348,854 337,408 363,230 Accounts Payable & Accrued Liabilities **Deposit Liabilities** 2,100 3,000 2,700 **Deferred Revenue** 154,336 1,460,270 1,173,997 Long Term Debt 4,674,566 5,021,143 4,004,814 Other Current Liabilities 0 0 0 0 0 Other Long Term Liabilities 0 **Total Liabilities** \$5,179,856 \$6,821,821 \$5,544,741 \$739,407 \$54,442 \$(1,590,661) Net Financial Assets (Net Debt) **Non-Financial Assets Tangible Capital Assets** \$21,779,672 \$21,107,494 \$21,391,547 Inventory for Consumption 0 0 0 5.453 13.215 Prepaid Expenses 7,031 **Total Non-Financial Assets** \$21,785,125 \$21,120,709 \$21,398,578 Accumulated Surplus <u>\$21,175,151</u> \$19,807,917 <u>\$22,524,532</u>

The Municipal Profiles are a compilation of statistical, financial, and other information about municipalities in the Province of Alberta. The information is based on reports submitted and data made available to Alberta Municipal Affairs as of today. The Ministry is not responsible for the accuracy of the information. Users are encouraged to verify the accuracy of the information contained in the Municipal Profiles before relving on it

Municipal Code: 0318



Created on 6/27/2025 12:53:00PM

| Town of Tofield | | М | unicipal Code: 0318 |
|-----------------------------------|-------------|-------------|---------------------|
| | <u>2021</u> | <u>2020</u> | <u>2019</u> |
| Accumulated Surplus | | | |
| Unrestricted Surplus | 98,277 | 6,754 | (1,786,696) |
| Restricted Surplus | 5,321,149 | 5,082,046 | 4,207,880 |
| Equity in Tangible Capital Assets | 17,105,106 | 16,086,351 | 17,386,733 |

| | <u>2021</u> | <u>2020</u> | <u>2019</u> |
|------------------------|-------------|-------------|-------------|
| Debt Limit Information | | | |
| Debt limit | 8,254,551 | 8,371,214 | 6,946,619 |
| Actual debt | 4,674,566 | 5,021,143 | 4,004,814 |
| Debt servicing limit | 1,375,758 | 1,395,202 | 1,157,770 |
| Actual servicing | 498,657 | 498,658 | 418,840 |
| | | | |
| Education Taxes | 667,891 | 699,470 | 712,447 |

lberta Government

Property Tax Rates Profile

Created on 6/27/2025 12:53:47PM

Municipal Code:

Property Tax Rates (expressed in mills)

1berta Government

Assessment Profile

Created on 6/27/2025 12:55:08PM

| Town of Tofield | | | Municipal Code: 0318 |
|---|-----------------------------|----------------------------|----------------------|
| | <u>2024</u> | <u>2023</u> | <u>2022</u> |
| Equalized Assessment | | | |
| Residential | \$197,278,401 | \$183,034,816 | \$182,876,825 |
| Farmland | 263,900 | 264,100 | 264,100 |
| Non-residential | 48,247,796 | 45,444,408 | 46,469,222 |
| Non-residential linear | 5,436,070 | 5,298,420 | 5,121,590 |
| Non-residential railway | 0 | 0 | 0 |
| Non-res. co-generating M&E | 0 | 0 | 0 |
| Machinery and equipment | 1,782,330 | 260,920 | 265,830 |
| Total = | \$253,008,497 | \$234,302,664 | \$234,997,567 |
| Equalized municipal tax rates* | 0 | 0 | 0.0095 |
| • * The formula is to divide prior year's Municipal | Property Taxes by current y | year's Total Equalized Ass | essment |
| Assessment Statistics | | | |
| Total assessment services cost | \$0 | \$0 | \$0 |
| Number of Asst. Complaints Heard by Assessment Review Board | 0 | 0 | 0 |

| Gove | ertoj rnment | | n and History Profile | |
|--|---|---|--|--|
| Town o | of Troch | u | | Municipal Code: 03 |
| Location | Descriptio | n <u>View Loca</u> | tion Map (url to the pdf location map) | |
| Twp | Rge | Mer | Longitude | Latitude |
| 33 | 23 | W4 | 113°13' | 51°50' |
| ncorpora | tion Histor | - | url to search results page of Appendium PDF's) | |
| Incorpora Municipal | ition Histor | ץ Document Search (נ | url to search results page of Annexation PDF's) | August 01, 1060 |
| Incorpora <u>Municipal</u> <u>Status</u> : | tion Histor Boundary Tow | y <u>Document Search</u> (ι n | Effective Date: | • |
| Incorpora <u>Municipal</u> <u>Status</u> : <u>Authority</u> | tion Histor Boundary Tow : Orde | y <u>Document Search</u> (ג n er in Council 1124/62 | Effective Date: | • |
| Incorpora <u>Municipal</u> <u>Status</u> : <u>Authority</u> <u>Gazette</u> : | tion Histor Boundary Tow : Orde Aug | y <u>Document Search</u> (ι n | 2 <u>Effective Date</u> : Authority Date: | • |
| Incorpora <u>Municipal</u> <u>Status</u> : | tion Histor Boundary Tow : Orde Aug | y Document Search (a n er in Council 1124/62 15, 1962 p. 1385 ned as the Town of ⊺ | 2 <u>Effective Date</u> : Authority Date: | July 24, 1962 |
| Incorpora <u>Municipal</u> <u>Status</u> : <u>Authority</u> <u>Gazette</u> : <u>Commen</u> | tion Histor Boundary Tow r: Ord Aug ts: Forr Villa | y Document Search (a n er in Council 1124/62 15, 1962 p. 1385 ned as the Town of ⊺ | 2 <u>Effective Date</u> : <u>Authority Date</u> : Trochu. | August 01, 1962 July 24, 1962 May 05, 1911 May 05, 1911 |
| Incorpora <u>Municipal</u> <u>Status</u> : <u>Authority</u> <u>Gazette</u> : <u>Commen</u> <u>Status</u> : | tion Histor Boundary Tow : Ord Aug ts: Forr ts: Forr Villa : Ord May | y Document Search (<i>u</i> n er in Council 1124/6 15, 1962 p. 1385 ned as the Town of ⊺ ge | 2 Effective Date: Authority Date: Trochu. <u>Effective Date:</u> Authority Date: | July 24, 1962 May 05, 1911 |

The Municipal Profiles are a compilation of statistical, financial, and other information about municipalities in the Province of Alberta. The information is based on reports submitted and data made available to Alberta Municipal Affairs as of today. The Ministry is not responsible for the accuracy of the information. Users are encouraged to verify the accuracy of the information contained in the Municipal Profiles before relving on it



Contacts Profile

Created on 6/27/2025 12:49:36PM

Town of Trochu

Web Site: www.town.trochu.ab.ca

Email: toni.nelson@townoftrochu.ca

Hours of Operation:

8:30am-12:00pm, 1:00pm-4:00pm Mon-Fri

Mayor

Barry Kletke Email: barry.kletke@townoftrochu.ca

Councillors

Chris Armstrong Jennifer (Jenny) Lyver William (Bill) Cunningham Jaime Martel Cerilo De La Cruz Chris Reeds

Chief Administrative Officer

Carl Peterson Email: carl.peterson@townoftrochu.ca

MLA & Constituency

Honourable Nathan Cooper, Olds-Didsbury-Three Hills

The Municipal Profiles are a compilation of statistical, financial, and other information about municipalities in the Province of Alberta. The information is based on reports submitted and data made available to Alberta Municipal Affairs as of today. The Ministry is not responsible for the accuracy of the information. Users are encouraged to verify the accuracy of the information contained in the Municipal Profiles before relying on it

Municipal Code: 0320

PO Box 340 Trochu, AB T0M 2C0 Phone: 403-442-3085 Fax: 403-442-2528



Statistics Profile Created on 6/27/2025 12:51:08PM

Town of Trochu

Municipal Code:0320

Membership in regional services commissions

(None)

| | <u>2021</u> | <u>2020</u> | <u>2019</u> | <u>2018</u> | <u>2017</u> |
|--|-------------|-------------|-------------|-------------|-------------|
| Population | | | 1,058 | 1,058 | 1,058 |
| Total Full-Time Municipal Positions | 12 | 12 | 12 | 12 | 12 |
| Total Area of Municipality (Hectares) | 276.0 | 276.0 | 276.0 | 202.0 | 202.0 |
| Number of Hamlets (Specialized Municipalities & Municipal Districts Only) | | | | | |
| Length of all Open Roads Maintained (Kilometers) | 14.50 | 14.50 | 14.50 | 14.50 | 14.50 |
| Water Mains Length (Kilometers) | 14.00 | 14.00 | 14.00 | 14.00 | 14.00 |
| Wastewater Mains Length (Kilometers) | 11.25 | 7.01 | 7.01 | 7.01 | 7.01 |
| Storm Drainage Mains Length (Kilometers) | 5.27 | 5.27 | 5.27 | 5.27 | 5.27 |
| Number of Residences (Summer Villages Only) | | | | | |
| Number of Dwelling Units | 462 | 460 | 460 | 450 | 450 |

hosta

Created on 6/27/2025 12:53:00PM

Town of Trochu

<u>2021</u> 2020 <u>2019</u> Assets \$1,306,694 \$1,123,252 \$0 Cash and Temporary Investments Taxes & Grants in Place of Taxes Receivable Current 79,284 50,376 117,266 Arrears 25,740 79,685 63,891 0 0 0 Allowance 89,423 **Receivable From Other Governments** 145,406 1,392,258 Loans Receivable 0 0 0 Trade and Other Receivables 165,545 215,143 183,084 **Debt Charges Recoverable** 0 0 0 Inventories Held for Resale Land 0 0 1,460,666 Other 0 0 0 0 0 10 Long Term Investments 0 0 0 Other Current Assets 0 0 0 Other Long Term Assets **Total Financial Assets** \$1,722,669 \$1,737,462 \$3,037,592 Liabilities \$0 \$0 **Temporary Loans Payable** \$263,697 Payable to Other Governments 18,430 25,229 20,396 256,418 505,115 200,408 Accounts Payable & Accrued Liabilities **Deposit Liabilities** 537,801 89,642 71,384 **Deferred Revenue** 531,133 621,904 1,355,485 Long Term Debt 674.857 752.214 835,824 Other Current Liabilities 0 0 0 0 0 Other Long Term Liabilities 0 **Total Liabilities** \$2,257,801 \$2,483,497 \$2,018,639 \$(295,970) \$(520,339) \$554,095 Net Financial Assets (Net Debt) **Non-Financial Assets Tangible Capital Assets** \$11,036,203 \$11,251,394 \$8,898,211 Inventory for Consumption 38,931 0 0 0 Prepaid Expenses 17,625 50,458 **Total Non-Financial Assets** \$8,898,211 \$12,528,163 \$12,761,322 Accumulated Surplus \$12,232,193 \$12,240,983 \$9,452,306

The Municipal Profiles are a compilation of statistical, financial, and other information about municipalities in the Province of Alberta. The information is based on reports submitted and data made available to Alberta Municipal Affairs as of today. The Ministry is not responsible for the accuracy of the information. Users are encouraged to verify the accuracy of the information contained in the Municipal Profiles before relving on it

Municipal Code: 0320



Created on 6/27/2025 12:53:00PM

| Town of Trochu | | Mu | nicipal Code: 0320 |
|-----------------------------------|-------------|-------------|--------------------|
| Accumulated Surplus | <u>2021</u> | <u>2020</u> | <u>2019</u> |
| Unrestricted Surplus | 477,971 | 369,571 | 27,961 |
| Restricted Surplus | 901,493 | 866,862 | 843,028 |
| Equity in Tangible Capital Assets | 10,852,729 | 11,004,550 | 8,581,317 |

| | <u>2021</u> | <u>2020</u> | <u>2019</u> |
|------------------------|-------------|-------------|-------------|
| Debt Limit Information | | | |
| Debt limit | 4,654,258 | 4,766,612 | 4,993,904 |
| Actual debt | 674,857 | 752,214 | 835,824 |
| Debt servicing limit | 775,709 | 794,435 | 832,317 |
| Actual servicing | 62,480 | 99,777 | 116,657 |
| | | | |
| Education Taxes | 237,772 | 244,731 | 251,799 |

lberta Government

Property Tax Rates Profile

Created on 6/27/2025 12:53:47PM

Municipal Code:

Property Tax Rates (expressed in mills)

1berta Government

Assessment Profile

Created on 6/27/2025 12:55:08PM

| Town of Trochu | | Ν | /unicipal Code: 0320 |
|---|-----------------------------|----------------------------|----------------------|
| | <u>2024</u> | <u>2023</u> | <u>2022</u> |
| Equalized Assessment | | | |
| Residential | \$73,119,704 | \$71,500,606 | \$70,865,037 |
| Farmland | 25,000 | 24,780 | 24,780 |
| Non-residential | 14,957,629 | 14,667,222 | 14,964,351 |
| Non-residential linear | 1,975,550 | 1,845,160 | 1,807,120 |
| Non-residential railway | 0 | 0 | 0 |
| Non-res. co-generating M&E | 0 | 0 | 0 |
| Machinery and equipment | 261,890 | 245,920 | 240,130 |
| Total | \$90,339,773 | \$88,283,688 | \$87,901,418 |
| Equalized municipal tax rates* | 0 | 0 | 0.0133 |
| * The formula is to divide prior year's Municipal F | Property Taxes by current y | ear's Total Equalized Asse | essment |
| Assessment Statistics | | | |
| Total assessment services cost | \$0 | \$0 | \$0 |
| Number of Asst. Complaints Heard by Assessment Review Board | 0 | 0 | 0 |

| Gover | rnment | | Created on 6/27/2025 12:47:4 | 0PM | |
|--|---|--|---|---|---------------------------------------|
| Town c | of Two H | Hills | | | Municipal Code: 0 |
| Location [| Descriptio | n | View Location Map (url to the pd | f location map) | |
| Twp 54 | Rge 12 | Mer W4 | | Longitude 111°45' | Latitude 53°43' |
| ncorpora | tion Histor | ry | Two Hills No. 21 | | |
| Incorpora Municipal | tion Histor | ry | rwo Hills No. 21 <u>nt Search</u> (url to search results pa | - , | |
| Incorpora Municipal <u>Status</u> : | tion Histor Boundary Tow | r y Documer | nt Search (url to search results pa | Effective Date: | January 01, 1955 |
| Incorpora <u>Municipal</u> <u>Status</u> : <u>Authority</u> | tion Histor Boundary Tow : Ord | r y Documer n er in Cou | n <u>t Search</u> (url to search results pa Incil 1784/54 | - , | January 01, 1955 December 29, 1954 |
| Incorpora <u>Municipal</u> <u>Status</u> : <u>Authority</u> <u>Gazette</u> : | tion Histor Boundary Tow : Ord Jan | r y Documer n er in Cou 15, 1955 | <u>nt Search</u> <i>(url to search results pa</i> incil 1784/54 5, p. 25 | Effective Date: | • |
| Incorpora <u>Municipal</u> <u>Status</u> : <u>Authority</u> <u>Gazette</u> : | tion Histor Boundary Tow : Ord Jan | r y Documer n er in Cou 15, 1955 | n <u>t Search</u> (url to search results pa Incil 1784/54 | Effective Date: | • |
| Incorpora <u>Municipal</u> <u>Status</u> : <u>Authority</u> <u>Gazette</u> : <u>Comment</u> | tion Histor Boundary Tow : Ord Jan | r y Documer n er in Cou 15, 1955 med as th | <u>nt Search</u> <i>(url to search results pa</i> incil 1784/54 5, p. 25 | Effective Date: | • |
| Incorpora | tion Histor Boundary Tow : Ord Jan ts: Forr Villa | r y Documer n er in Cou 15, 1955 med as th | n <u>t Search</u> <i>(url to search results pa</i> Incil 1784/54 5, p. 25 ne Town of Two Hills. | Effective Date: Authority Date: | December 29, 1954 |
| Incorpora Municipal Status: Authority Gazette: Comment Status: | tion Histor Boundary Tow : Ord Jan t <u>s</u> : Forr Villa : Mini Jun | ry Documer n er in Cou 15, 1955 med as th nge isterial Or 15, 1929 | nt <u>Search</u> <i>(url to search results pa</i> uncil 1784/54 5, p. 25 ne Town of Two Hills. rder | Effective Date: Authority Date: Effective Date: | December 29, 1954 June 04, 1929 |



Contacts Profile

Created on 6/27/2025 12:49:37PM

Town of Two Hills

Web Site: www.townoftwohills.com Email: info@townoftwohills.com

Hours of Operation:

8:30am-4:30pm Mon-Fri

Mayor

Leonard L. Ewanishan Email:

Councillors

Sonny Rajoo Michael Tarkowski Arnold Romaniuk

Joyce Elaine Sorochan

Chief Administrative Officer

Adam Kozakiewicz Email: cao@townoftwohills.com

MLA & Constituency

Honourable Jackie Armstrong-Homeniuk, Fort Saskatchewan-Vegreville

The Municipal Profiles are a compilation of statistical, financial, and other information about municipalities in the Province of Alberta . The information is based on reports submitted and data made available to Alberta Municipal Affairs as of today. The Ministry is not responsible for the accuracy of the information. Users are encouraged to verify the accuracy of the information contained in the Municipal Profiles before relvina on it 1

Municipal Code: 0322

PO Box 630 Two Hills, AB T0B 4K0 Phone: 780-657-3395 Fax: 780-657-2158



Statistics Profile

Created on 6/27/2025 12:51:08PM

Town of Two Hills

Municipal Code:0322

Membership in regional services commissions

Two Hills Regional Waste Management Commission

| | <u>2021</u> | <u>2020</u> | <u>2019</u> | <u>2018</u> | <u>2017</u> |
|--|-------------|-------------|-------------|-------------|-------------|
| Population | | | 1,443 | 1,443 | 1,443 |
| Total Full-Time Municipal Positions | 9 | 9 | 9 | 7 | 7 |
| Total Area of Municipality (Hectares) | 312.0 | 312.0 | 312.0 | 349.0 | 349.0 |
| Number of Hamlets (Specialized Municipalities & Municipal Districts Only) | | | | | |
| Length of all Open Roads Maintained (Kilometers) | 17.23 | 17.23 | 17.23 | 17.23 | 17.23 |
| Water Mains Length (Kilometers) | 17.07 | 17.07 | 17.07 | 17.07 | 17.07 |
| Wastewater Mains Length (Kilometers) | 16.96 | 16.96 | 16.96 | 16.96 | 16.96 |
| Storm Drainage Mains Length (Kilometers) | 3.32 | 3.32 | 3.32 | 3.32 | 3.32 |
| Number of Residences (Summer Villages Only) | | | | | |
| Number of Dwelling Units | 548 | 548 | 548 | 548 | 548 |

ronta I

Created on 6/27/2025 12:53:00PM

Town of Two Hills

<u>2021</u> 2020 <u>2019</u> Assets \$951,448 \$1,017,186 \$1,231,440 Cash and Temporary Investments Taxes & Grants in Place of Taxes Receivable Current 378,776 237,219 211,174 Arrears 284,087 280,425 269,967 0 0 0 Allowance 361,378 **Receivable From Other Governments** 150,060 469,441 Loans Receivable 0 0 0 Trade and Other Receivables 115,730 83,996 119,785 **Debt Charges Recoverable** 0 0 0 Inventories Held for Resale Land 64,377 64,377 64,377 Other 0 0 0 5,556 5.556 5,556 Long Term Investments 0 0 0 Other Current Assets 0 0 0 Other Long Term Assets **Total Financial Assets** \$1,950,034 \$2,050,137 \$2,371,740 Liabilities \$0 \$0 \$0 **Temporary Loans Payable** Payable to Other Governments 0 0 0 179,417 304,512 246,554 Accounts Payable & Accrued Liabilities **Deposit Liabilities** 40,059 55,293 81,390 **Deferred Revenue** 293,762 448,324 653,413 Long Term Debt 3,693,657 3,574,972 3,102,713 Other Current Liabilities 110,694 110,694 110,694 Other Long Term Liabilities 0 0 0 **Total Liabilities** \$4,317,589 \$4,493,795 \$4,194,764 \$(2,367,555) \$(2,443,658) \$(1,823,024) Net Financial Assets (Net Debt) **Non-Financial Assets Tangible Capital Assets** \$16,395,458 \$16,254,149 \$15,341,121 Inventory for Consumption 65,600 39,525 42,289 Prepaid Expenses 0 0 0 **Total Non-Financial Assets** \$17,749,050 \$16,325,189 \$17,235,453 **Accumulated Surplus** \$15,381,495 <u>\$14,791,795</u> \$14,502,165

The Municipal Profiles are a compilation of statistical, financial, and other information about municipalities in the Province of Alberta. The information is based on reports submitted and data made available to Alberta Municipal Affairs as of today. The Ministry is not responsible for the accuracy of the information. Users are encouraged to verify the accuracy of the information contained in the Municipal Profiles before relving on it

Municipal Code: 0322



Created on 6/27/2025 12:53:00PM

| Town of Two Hills | | М | unicipal Code: 0322 |
|-----------------------------------|-------------|-------------|---------------------|
| Accumulated Surplus | <u>2021</u> | <u>2020</u> | <u>2019</u> |
| Unrestricted Surplus | 1,067,522 | 762,911 | 860,299 |
| Restricted Surplus | 712,097 | 828,046 | 922,448 |
| Equity in Tangible Capital Assets | 13,601,876 | 13,200,838 | 12,719,418 |

| | <u>2021</u> | <u>2020</u> | <u>2019</u> |
|------------------------|-------------|-------------|-------------|
| Debt Limit Information | | | |
| Debt limit | 4,799,019 | 5,025,518 | 4,094,562 |
| Actual debt | 3,693,658 | 3,574,972 | 3,102,713 |
| Debt servicing limit | 799,837 | 837,586 | 682,427 |
| Actual servicing | 357,991 | 346,603 | 362,680 |
| | | | |
| Education Taxes | 214,717 | 225,577 | 236,299 |

lberta Government

Property Tax Rates Profile

Created on 6/27/2025 12:53:47PM

Municipal Code:

Property Tax Rates (expressed in mills)

Assessment Profile 1berta

Government

Created on 6/27/2025 12:55:08PM

| Town of Two Hills | | | Municipal Code: 0322 |
|---|---------------------------|--------------------------|----------------------|
| | <u>2024</u> | <u>2023</u> | <u>2022</u> |
| Equalized Assessment | | | |
| Residential | \$62,393,204 | \$61,348,489 | \$60,412,160 |
| Farmland | 7,160 | 7,160 | 7,160 |
| Non-residential | 11,441,384 | 10,976,184 | 10,887,783 |
| Non-residential linear | 2,518,800 | 2,358,880 | 2,321,710 |
| Non-residential railway | 0 | 0 | 0 |
| Non-res. co-generating M&E | 0 | 0 | 0 |
| Machinery and equipment | 26,980 | 25,320 | 24,710 |
| Total = | \$76,387,528 | \$74,716,033 | \$73,653,523 |
| Equalized municipal tax rates* | 0 | 0 | 0.0142 |
| * The formula is to divide prior year's Municipal | Property Taxes by current | year's Total Equalized A | Assessment |
| Assessment Statistics | | | |
| Total assessment services cost | \$0 | \$0 | \$0 |
| Number of Asst. Complaints Heard by Assessment Review Board | 0 | 0 | 0 |

| Govern | nment | | Created on 6/27/2025 12:47:41PM | |
|---|---|--|---|--|
| Town o | f Valley | /view | | Municipal Code: 03 |
| Location D | escriptio | n | View Location Map (url to the pdf location map) | |
| Twp | Rge | Mer | Longitude | Latitude |
| 70 | 22 | W4 | 117°17' | 55°4' |
| Incorporati | ion Histo | ry | District of Greenview No. 16 | |
| Incorporati Municipal E | ion Histo Boundary | r y Documer | nt <u>Search</u> (url to search results page of Annexation PDF's) | February 05, 4057 |
| Incorporati <u>Municipal E</u> <u>Status</u> : | ion Histo Boundary Tow | r y Documer | nt <u>Search</u> (url to search results page of Annexation PDF's) <u>Effective Date</u> : | February 05, 1957 |
| Incorporati <u>Municipal E</u> <u>Status</u> : <u>Authority</u> : | ion Histor Boundary Tow Ord | r y Documer n er in Cou | nt Search (url to search results page of Annexation PDF's) Effective Date: ncil 215/57 <u>Authority Date</u> : | February 05, 1957 February 05, 1957 |
| Incorporati <u>Municipal E</u> <u>Status</u> : <u>Authority</u> : <u>Gazette</u> : | ion Histor Boundary Tow Ord Feb | r y Documer n er in Cou 15, 1957 | nt Search (url to search results page of Annexation PDF's) Effective Date: Authority Date: 7, p. 227 | - |
| Incorporati <u>Municipal E</u> <u>Status</u> : <u>Authority</u> : <u>Gazette</u> : | ion Histor Boundary Tow Ord Feb | r y Documer n er in Cou 15, 1957 | nt Search (url to search results page of Annexation PDF's) Effective Date: ncil 215/57 <u>Authority Date</u> : | - |
| Incorporati <u>Municipal E</u> <u>Status</u> : <u>Authority</u> : <u>Gazette</u> : <u>Comments</u> | ion Histor Boundary Tow Ord Feb | r y Documer n er in Cou 15, 1957 med as th | nt Search (url to search results page of Annexation PDF's) Effective Date: Authority Date: 7, p. 227 | February 05, 1957 January 01, 1955 |
| Incorporati <u>Municipal E</u> <u>Status</u> : <u>Authority</u> : | ion Histor Boundary Tow Ord Feb a: Forr Villa | r y Documer n er in Cou 15, 1957 med as th | nt Search (url to search results page of Annexation PDF's) Effective Date: Authority Date: 7, p. 227 ne Town of Valleyview. Effective Date: Effective Date: | February 05, 1957 |
| Incorporati Municipal E Status: <u>Authority</u> : <u>Gazette</u> : Comments Status: | ion Histor Boundary Tow Ord Feb <u>s</u> : Forr Villa Mini | ry Documer n er in Cou 15, 1957 med as th nge isterial Or | nt Search (url to search results page of Annexation PDF's) Effective Date: Authority Date: 7, p. 227 ne Town of Valleyview. Effective Date: Effective Date: | February 05, 19 January 01, 19 |

The Municipal Profiles are a compilation of statistical, financial, and other information about municipalities in the Province of Alberta. The information is based on reports submitted and data made available to Alberta Municipal Affairs as of today. The Ministry is not responsible for the accuracy of the information. Users are encouraged to verify the accuracy of the information contained in the Municipal Profiles before relving on it



Contacts Profile

Created on 6/27/2025 12:49:37PM

Town of Valleyview

Web Site: <u>www.valleyview.ca</u>

Email: info@valleyview.ca

Hours of Operation:

8:00am-4:30pm Mon-Thur; 8:00am-12:00pm Fri

Mayor

Vern Lymburner Email: mayor@valleyview.ca

Councillors

Tanya Boman Delwin Slemp Glenn Burke Samantha Steinke Danny McCallum Ken Wittig

Chief Administrative Officer

Jim Fedyk Email: jfedyk@valleyview.ca

MLA & Constituency

Honourable Todd Loewen, Central Peace-Notley

The Municipal Profiles are a compilation of statistical, financial, and other information about municipalities in the Province of Alberta. The information is based on reports submitted and data made available to Alberta Municipal Affairs as of today. The Ministry is not responsible for the accuracy of the information. Users are encouraged to verify the accuracy of the information contained in the Municipal Profiles before relying on it

Municipal Code: 0325

PO Box 270 Valleyview, AB T0H 3N0 **Phone:** 780-524-5150 **Fax:** 780-524-2727



Statistics Profile Created on 6/27/2025 12:51:08PM

Town of Valleyview

Municipal Code:0325

Membership in regional services commissions

Greenview Regional Waste Management Commission

| | <u>2021</u> | <u>2020</u> | <u>2019</u> | <u>2018</u> | <u>2017</u> |
|--|-------------|-------------|-------------|-------------|-------------|
| Population | | | 1,863 | 1,863 | 1,863 |
| Total Full-Time Municipal Positions | 35 | 35 | 43 | 44 | 38 |
| Total Area of Municipality (Hectares) | 878.0 | 878.0 | 878.0 | 738.7 | 738.7 |
| Number of Hamlets (Specialized Municipalities & Municipal Districts Only) | | | | | |
| Length of all Open Roads Maintained (Kilometers) | 33.80 | 33.80 | 33.80 | 33.80 | 33.80 |
| Water Mains Length (Kilometers) | 28.39 | 28.39 | 28.39 | 28.39 | 28.39 |
| Wastewater Mains Length (Kilometers) | 23.71 | 23.71 | 23.71 | 23.71 | 23.71 |
| Storm Drainage Mains Length (Kilometers) | 2.91 | 2.91 | 2.91 | 2.91 | 2.91 |
| Number of Residences (Summer Villages Only) | | | | | |
| Number of Dwelling Units | 739 | 741 | 741 | 742 | 735 |



Created on 6/27/2025 12:53:00PM

Town of Valleyview

Municipal Code: 0325

| Accesto | <u>2021</u> | <u>2020</u> | <u>2019</u> |
|---|--------------|--------------|--------------|
| Assets | ¢c 700 000 | | ¢0.000.704 |
| Cash and Temporary Investments | \$6,723,900 | \$5,275,072 | \$2,292,734 |
| Taxes & Grants in Place of Taxes Receivable | 00.000 | 47 705 | 4 47 000 |
| Current | 89,682 | 47,705 | 147,392 |
| Arrears | 64,157 | 98,841 | 48,646 |
| Allowance | 0 | 0 | 0 |
| Receivable From Other Governments | 43,883 | 276,069 | 1,217,948 |
| Loans Receivable | 0 | 0 | 0 |
| Trade and Other Receivables | 1,356,915 | 1,221,083 | 1,428,483 |
| Debt Charges Recoverable | 0 | 0 | 0 |
| Inventories Held for Resale | | | |
| Land | 1,033,448 | 1,032,562 | 1,050,753 |
| Other | 0 | 0 | 0 |
| Long Term Investments | 0 | 0 | 0 |
| Other Current Assets | 0 | 0 | 21,371 |
| Other Long Term Assets | 0 | 0 | 0 |
| Total Financial Assets Liabilities | \$9,311,985 | \$7,951,332 | \$6,207,327 |
| Temporary Loans Payable | \$0 | \$0 | \$0 |
| Payable to Other Governments | 0 | 0 | 79,191 |
| Accounts Payable & Accrued Liabilities | 624,369 | 565,325 | 687,467 |
| Deposit Liabilities | 35,095 | 33,095 | 29,145 |
| Deferred Revenue | 259,135 | 475,969 | 41,054 |
| Long Term Debt | 586,673 | 828,151 | 1,315,076 |
| Other Current Liabilities | 220,815 | 199,057 | 0 |
| Other Long Term Liabilities | 0 | 0 | 0 |
| Total Liabilities | \$1,726,087 | \$2,101,597 | \$2,151,933 |
| Net Financial Assets (Net Debt) | \$7,585,898 | \$5,849,735 | \$4,055,394 |
| Non-Financial Assets | | | |
| Tangible Capital Assets | \$36,653,829 | \$37,498,238 | \$38,868,686 |
| Inventory for Consumption | 190,136 | 203,393 | 220,909 |
| Prepaid Expenses | 124,774 | 129,681 | 59,664 |
| Total Non-Financial Assets | \$36,968,739 | \$37,831,312 | \$39,149,259 |
| Accumulated Surplus | \$44,554,637 | \$43,681,047 | \$43,204,653 |



Created on 6/27/2025 12:53:00PM

| Town of Valleyview | N Municipal Code: 0325 | | |
|-----------------------------------|------------------------|-------------|-------------|
| | <u>2021</u> | <u>2020</u> | <u>2019</u> |
| Accumulated Surplus | | | |
| Unrestricted Surplus | 5,664,348 | 3,546,397 | 2,109,562 |
| Restricted Surplus | 2,823,133 | 2,753,161 | 2,708,249 |
| Equity in Tangible Capital Assets | 36,067,156 | 37,381,489 | 38,386,842 |

| | <u>2021</u> | <u>2020</u> | <u>2019</u> |
|------------------------|-------------|-------------|-------------|
| Debt Limit Information | | | |
| Debt limit | 14,557,596 | 13,885,827 | 21,965,474 |
| Actual debt | 586,673 | 828,151 | 1,315,076 |
| Debt servicing limit | 2,426,266 | 2,314,305 | 3,660,912 |
| Actual servicing | 141,699 | 78,184 | 529,592 |
| | | | |
| Education Taxes | 570,088 | 581,751 | 664,156 |


lberta Government

Property Tax Rates Profile

Created on 6/27/2025 12:53:47PM

Municipal Code:

Property Tax Rates (expressed in mills)



Government

Created on 6/27/2025 12:55:09PM

| Town of Valleyview | | | Municipal Code: 0325 |
|---|---------------------------|----------------------------|----------------------|
| | <u>2024</u> | <u>2023</u> | <u>2022</u> |
| Equalized Assessment | | | |
| Residential | \$136,033,065 | \$135,690,405 | \$137,254,355 |
| Farmland | 65,900 | 67,800 | 67,800 |
| Non-residential | 72,295,890 | 69,933,591 | 70,051,651 |
| Non-residential linear | 5,739,270 | 5,410,830 | 5,327,650 |
| Non-residential railway | 0 | 0 | 0 |
| Non-res. co-generating M&E | 0 | 0 | 0 |
| Machinery and equipment | 521,000 | 495,600 | 84,600 |
| Total = | \$214,655,125 | \$211,598,226 | \$212,786,056 |
| Equalized municipal tax rates* | 0 | 0 | 0.0145 |
| * The formula is to divide prior year's Municipal | Property Taxes by current | year's Total Equalized Ass | essment |
| Assessment Statistics | | | |
| Total assessment services cost | \$0 | \$0 | \$0 |
| Number of Asst. Complaints Heard by Assessment Review Board | 0 | 0 | 0 |

| Town of V | Vauxhall | | Municipal Code: 0 |
|---|---|--|--|
| Location Des | cription | View Location Map (url to the pdf location map) | |
| Twp R | ge Me | er Longitude | Latitude |
| 13 | 16 W | 4 112°7' | 50°4' |
| - | - | nent Search (url to search results page of Annexation PDF's) | |
| Municipal Bo | undary Docun | nent Search (url to search results page of Annexation PDF's) | January 01, 1061 |
| Municipal Bo <u>Status</u> : | undary Docun Town | Effective Date: | January 01, 1961 |
| <u>Status</u> : <u>Authority</u> : | undary Docun Town Order in C | council 1928/60 <u>Effective Date</u> : <u>Authority Date</u> | • |
| Municipal Bo Status: | undary Docum Town Order in C Jan 14, 19 | council 1928/60 <u>Effective Date</u> : <u>Authority Date</u> | • |
| Municipal Bo Status: Authority: Gazette: | undary Docum Town Order in C Jan 14, 19 | Council 1928/60 <u>Effective Date</u> Mol 24 <u>Effective Date</u> | • |
| Municipal Bor Status: Authority: Gazette: Comments: | undary Docum Town Order in C Jan 14, 19 | Council 1928/60 <u>Effective Date</u> Mol 24 <u>Effective Date</u> | December 22, 1960 |
| Municipal Bo Status: Authority: Gazette: | Town Order in C Jan 14, 19 Formed as Village Ministerial | Council 1928/60 <u>Effective Date</u> : Authority Date 961, p. 24 Is the Town of Vauxhall. <u>Effective Date</u> : | December 22, 1960 December 31, 1949 |



Contacts Profile

Created on 6/27/2025 12:49:37PM

Town of Vauxhall

Web Site: www.town.vauxhall.ab.ca Email: cao@town.vauxhall.ab.ca

Hours of Operation:

8:00am-4:30pm Mon-Fri

Mavor

Kimberley Cawley Email: kcawley@town.vauxhall.ab.ca

Councillors

Shelley Deleeuw **Russell Colin Norris** Kimberly Egeland Vacant

Marilyn Forchuk Henry Zacharias

Chief Administrative Officer

Cris Burns Email: cburns@town.vauxhall.ab.ca

MLA & Constituency

Honourable Joseph Schow, Cardston-Siksika

The Municipal Profiles are a compilation of statistical, financial, and other information about municipalities in the Province of Alberta . The information is based on reports submitted and data made available to Alberta Municipal Affairs as of today. The Ministry is not responsible for the accuracy of the information. Users are encouraged to verify the accuracy of the information contained in the Municipal Profiles before relvina on it 1

Municipal Code: 0326

PO Box 509 Vauxhall, AB T0K 2K0 Phone: 403-654-2174 Fax: 403-654-4110



Statistics Profile

Created on 6/27/2025 12:51:09PM

| Town of Vauxhall Municipal Code:0326 | | | | | | |
|--|-------------|-------------|-------------|-------------|-------------|--|
| Membership in regional services commissions Oldman River Regional Services Commission Vauxhall and District Regional Water Services Commission | | | | | | |
| | <u>2021</u> | <u>2020</u> | <u>2019</u> | <u>2018</u> | <u>2017</u> | |
| Population | | | 1,222 | 1,222 | 1,222 | |
| Total Full-Time Municipal Positions | 8 | 8 | 8 | 8 | 8 | |
| Total Area of Municipality (Hectares) | 259.0 | 259.0 | 259.0 | 259.0 | 259.0 | |
| Number of Hamlets (Specialized Municipalities & Municipal Districts Only) | | | | | | |
| Length of all Open Roads Maintained (Kilometers) | 14.32 | 14.32 | 14.32 | 14.32 | 14.32 | |
| Water Mains Length (Kilometers) | 10.82 | 10.82 | 10.82 | 10.82 | 10.82 | |
| Wastewater Mains Length (Kilometers) | 10.22 | 10.22 | 10.22 | 10.22 | 10.22 | |
| Storm Drainage Mains Length (Kilometers) | 2.41 | 2.41 | 2.41 | 2.41 | 2.41 | |
| Number of Residences (Summer Villages Only) | | | | | | |
| Number of Dwelling Units | 437 | 438 | 438 | 446 | 446 | |

lberta Government

Created on 6/27/2025 12:53:01PM

Town of Vauxhall

Municipal Code: 0326

| Accesto | <u>2021</u> | <u>2020</u> | <u>2019</u> |
|---|-------------|-------------|-------------|
| Assets | ¢0 504 500 | ¢0.404.444 | ¢4 007 005 |
| Cash and Temporary Investments Taxes & Grants in Place of Taxes Receivable | \$2,521,562 | \$2,434,411 | \$1,287,385 |
| | 22.040 | 400 | 40 700 |
| Current | 23,049 | 426 | 12,786 |
| Arrears | 11,257 | 0 | 0 |
| Allowance Receivable From Other Governments | 0 | 0 | 0 |
| | 1,313,233 | 799,953 | 1,247,655 |
| Loans Receivable | 0 | 0 | 0 |
| Trade and Other Receivables | 73,915 | 62,184 | 145,136 |
| Debt Charges Recoverable | 0 | 0 | 0 |
| Inventories Held for Resale | 204 420 | 201 420 | 201 420 |
| Land | 201,430 | 201,430 | 201,430 |
| Other | 0 | 0 | 0 |
| Long Term Investments | 0 | 27,708 | 20,653 |
| Other Current Assets | 0 | 0 | 0 |
| Other Long Term Assets | 28,398 | 0 | 0 |
| Total Financial Assets — | \$4,172,844 | \$3,526,112 | \$2,915,045 |
| Temporary Loans Payable | \$167,949 | \$117,035 | \$112,825 |
| Payable to Other Governments | 0 | 0 | 320 |
| Accounts Payable & Accrued Liabilities | 1,202 | 1,774 | 998 |
| Deposit Liabilities | 320 | 570 | 0 |
| Deferred Revenue | 1,831,774 | 1,649,580 | 1,349,454 |
| Long Term Debt | 414,515 | 466,875 | 517,776 |
| Other Current Liabilities | 0 | 0 | 0 |
| Other Long Term Liabilities | 0 | 0 | 0 |
| Total Liabilities | \$2,415,760 | \$2,235,834 | \$1,981,373 |
| Net Financial Assets (Net Debt) | \$1,757,084 | \$1,290,278 | \$933,672 |
| Non-Financial Assets | | | |
| Tangible Capital Assets | \$6,962,474 | \$7,084,271 | \$7,103,672 |
| Inventory for Consumption | 34,622 | 46,550 | 50,844 |
| Prepaid Expenses | 22,397 | 21,367 | 19,893 |
| Total Non-Financial Assets | \$7,019,493 | \$7,152,188 | \$7,174,409 |
| Accumulated Surplus | \$8,776,577 | \$8,442,466 | \$8,108,081 |



Created on 6/27/2025 12:53:01PM

| Town of Vauxhall | | Mu | nicipal Code: 0326 |
|-----------------------------------|-------------|-------------|--------------------|
| Accumulated Surplus | <u>2021</u> | <u>2020</u> | <u>2019</u> |
| Accumulated Surplus | | | |
| Unrestricted Surplus | 870,422 | 552,000 | 300,261 |
| Restricted Surplus | 1,358,194 | 1,273,070 | 1,221,924 |
| Equity in Tangible Capital Assets | 6,547,961 | 6,617,396 | 6,585,896 |

| | <u>2021</u> | <u>2020</u> | <u>2019</u> |
|------------------------|-------------|-------------|-------------|
| Debt Limit Information | | | |
| Debt limit | 4,196,421 | 3,888,928 | 3,679,077 |
| Actual debt | 414,515 | 466,875 | 517,776 |
| Debt servicing limit | 699,403 | 648,154 | 613,180 |
| Actual servicing | 65,667 | 65,667 | 65,667 |
| | | | |
| Education Taxes | 233,938 | 236,483 | 228,787 |

lberta Government

Property Tax Rates Profile

Created on 6/27/2025 12:53:47PM

Municipal Code:

Property Tax Rates (expressed in mills)

1berta Government

Assessment Profile

Created on 6/27/2025 12:55:09PM

| Town of Vauxhall | | Ν | /unicipal Code: 0326 |
|---|-----------------------------|----------------------------|----------------------|
| | <u>2024</u> | <u>2023</u> | <u>2022</u> |
| Equalized Assessment | | | |
| Residential | \$79,869,470 | \$71,293,573 | \$69,107,150 |
| Farmland | 66,850 | 60,380 | 60,380 |
| Non-residential | 15,784,152 | 15,605,135 | 15,342,842 |
| Non-residential linear | 1,948,240 | 1,831,280 | 1,790,430 |
| Non-residential railway | 0 | 0 | 0 |
| Non-res. co-generating M&E | 0 | 0 | 0 |
| Machinery and equipment | 453,460 | 458,770 | 457,910 |
| Total = | \$98,122,172 | \$89,249,138 | \$86,758,712 |
| Equalized municipal tax rates* | 0 | 0 | 0.0098 |
| * The formula is to divide prior year's Municipal i | Property Taxes by current y | ear's Total Equalized Asse | essment |
| Assessment Statistics | | | |
| Total assessment services cost | \$0 | \$0 | \$0 |
| Number of Asst. Complaints Heard by Assessment Review Board | 0 | 0 | 0 |

| Gover | nment | | Location and History Profile Created on 6/27/2025 12:47:41PM | | |
|--|---|---|---|---|----------------------------------|
| Town o | of Vegre | eville | | | Municipal Code: 03 |
| Location D |)escriptio | n | View Location Map (url to the pdf location map) | | |
| Twp 52 | Rge 15 | Mer W4 | Longitud 112° | | titude 53°30' |
| ncorporat | ion Histo | ry | Minburn No. 27 | 1 | |
| Incorporat Municipal | ion Histo | r y Documer | Minburn No. 27 <u>nt Search</u> (url to search results page of Annexation PDF's, <u>Effective Dat</u> | | ugust 15, 1906. |
| Incorporat <u>Municipal</u> <u>Status</u> : <u>Authority</u> : | tion Histor Boundary Tow Ord | r y Documer n er in Cou | nt Search (url to search results page of Annexation PDF's, <u>Effective Dat</u> uncil 437/06 <u>Authority Dat</u> | <u>e</u> : A | ugust 15, 1906 ugust 15, 1906 |
| Incorporat Municipal Status: Authority: Gazette: | tion Histor Boundary Tow Ord Aug | r y Documer n er in Cou 31, 1906 | nt Search (url to search results page of Annexation PDF's, <u>Effective Dat</u> uncil 437/06 6, p. 3 | <u>e</u> : A | • |
| Incorporat Municipal Status: Authority: Gazette: | tion Histor Boundary Tow Ord Aug | r y Documer n er in Cou 31, 1906 | nt Search (url to search results page of Annexation PDF's, <u>Effective Dat</u> uncil 437/06 <u>Authority Dat</u> | <u>e</u> : A | • |
| Incorporat <u>Municipal</u> <u>Status</u> : <u>Authority</u> : | tion Histor Boundary Tow Ord Aug | r y Documen n er in Cou 31, 1906 cted as th | nt Search (url to search results page of Annexation PDF's, <u>Effective Dat</u> uncil 437/06 6, p. 3 | <u>е</u> : А <u>te</u> : А | ugust 15, 1906 |
| Incorporat <u>Municipal</u> <u>Status</u> : <u>Authority</u> : <u>Gazette</u> : Comment | tion Histor Boundary Tow Ord Aug s: Erec Villa Ord | ry Documen n er in Cou 31, 1906 cted as th nge er in Cou | nt Search (url to search results page of Annexation PDF's) Incil 437/06 6, p. 3 ne Town of Vegreville. Incil 223/06 <u>Effective Date</u> Authority Date <u>Effective Date</u> Authority Date | <u>e</u> : A <u>te</u> : A <u>e</u> : | • |
| Incorporat Municipal Status: Authority: Gazette: Comment Status: | tion Histor Boundary Tow Ord Aug s: Ere Villa Ord Apr | ry Documen n er in Cou 31, 1906 cted as th oge er in Cou 14, 1906 | nt Search (url to search results page of Annexation PDF's) Incil 437/06 6, p. 3 ne Town of Vegreville. Incil 223/06 <u>Effective Date</u> Authority Date <u>Effective Date</u> Authority Date | <u>e</u> : A <u>te</u> : A <u>e</u> : | April 04, 1906 |

The Municipal Profiles are a compilation of statistical, financial, and other information about municipalities in the Province of Alberta. The information is based on reports submitted and data made available to Alberta Municipal Affairs as of today. The Ministry is not responsible for the accuracy of the information. Users are encouraged to verify the accuracy of the information contained in the Municipal Profiles before relving on it



Contacts Profile

Created on 6/27/2025 12:49:38PM

Town of Vegreville

Web Site: <u>www.vegreville.com</u> Email: vegtown@vegreville.com

Hours of Operation:

9:00am-4:30pm Mon-Fri

Mayor

Timothy Paul MacPhee Email: tmacphee@vegreville.com

Councillors

David Keith Berry Jerrold John Lemko Len Bullock Taneen Jeanette Rudyk Justin Curtis Tina Warawa

Chief Administrative Officer

Sandra Ling Email: sling@vegreville.com

MLA & Constituency

Honourable Jackie Armstrong-Homeniuk, Fort Saskatchewan-Vegreville

The Municipal Profiles are a compilation of statistical, financial, and other information about municipalities in the Province of Alberta. The information is based on reports submitted and data made available to Alberta Municipal Affairs as of today. The Ministry is not responsible for the accuracy of the information. Users are encouraged to verify the accuracy of the information contained in the Municipal Profiles before relying on it

Municipal Code: 0327

PO Box 640 Vegreville, AB T9C 1R7 Phone: 780-632-2606 Fax: 780-632-3088



Statistics Profile

Created on 6/27/2025 12:51:09PM

Town of Vegreville

Municipal Code:0327

Membership in regional services commissions

John S.Batiuk Regional Water Commission

| | <u>2021</u> | <u>2020</u> | <u>2019</u> | <u>2018</u> | <u>2017</u> |
|--|-------------|-------------|-------------|-------------|-------------|
| Population | | | 5,708 | 5,708 | 5,708 |
| Total Full-Time Municipal Positions | 86 | 86 | 86 | 86 | 86 |
| Total Area of Municipality (Hectares) | 1,423.0 | 1,423.0 | 1,423.0 | 1,429.6 | 1,429.6 |
| Number of Hamlets (Specialized Municipalities & Municipal Districts Only) | | | | | |
| Length of all Open Roads Maintained (Kilometers) | 107.90 | 107.90 | 107.90 | 107.90 | 107.90 |
| Water Mains Length (Kilometers) | 54.50 | 54.50 | 54.50 | 54.50 | 54.50 |
| Wastewater Mains Length (Kilometers) | 46.50 | 46.50 | 46.50 | 46.50 | 46.50 |
| Storm Drainage Mains Length (Kilometers) | 25.50 | 25.50 | 25.50 | 25.50 | 25.50 |
| Number of Residences (Summer Villages Only) | | | | | |
| Number of Dwelling Units | 2,595 | 2,595 | 2,595 | 2,595 | 2,592 |

berta 1

Created on 6/27/2025 12:53:01PM

Town of Vegreville

2021 2020 <u>2019</u> Assets \$9,282,877 \$8,493,896 \$8,556,123 Cash and Temporary Investments Taxes & Grants in Place of Taxes Receivable Current 185,689 1,509,673 572,060 400,384 Arrears 801,169 489,904 (3.987)(23.363)(23.363)Allowance **Receivable From Other Governments** 1,074,797 381,303 100,807 Loans Receivable 0 0 0 Trade and Other Receivables 565,653 614,872 569.377 **Debt Charges Recoverable** 0 0 0 Inventories Held for Resale Land 1,384,152 530,709 600,355 Other 0 0 0 0 0 750,770 Long Term Investments 0 0 0 Other Current Assets 0 0 0 Other Long Term Assets **Total Financial Assets** \$12,889,565 \$11,616,033 \$12,308,259 Liabilities \$0 \$0 \$0 **Temporary Loans Payable** Payable to Other Governments 95.454 281,311 0 2,317,890 1,490,217 2,337,341 Accounts Payable & Accrued Liabilities **Deposit Liabilities** 0 90,000 97,500 **Deferred Revenue** 2,617,563 1,409,553 575,166 Long Term Debt 11,399,521 12,007,551 12,606,314 Other Current Liabilities 0 0 0 1,200,195 Other Long Term Liabilities 1,284,393 1,241,581 **Total Liabilities** \$17,714,821 \$16,520,213 \$16,816,516 \$(4,825,256) \$(4,211,954) \$(5,200,483) Net Financial Assets (Net Debt) **Non-Financial Assets** \$58,236,865 \$57,578,165 \$58,988,003 **Tangible Capital Assets** Inventory for Consumption 106.698 83.812 157,000 Prepaid Expenses 47,379 50,837 89,606 **Total Non-Financial Assets** \$58,580,096 \$58,711,339 \$60,233,134 **Accumulated Surplus** \$53,754,840 \$54,499,385 \$55,032,651

The Municipal Profiles are a compilation of statistical, financial, and other information about municipalities in the Province of Alberta. The information is based on reports submitted and data made available to Alberta Municipal Affairs as of today. The Ministry is not responsible for the accuracy of the information. Users are encouraged to verify the accuracy of the information contained in the Municipal Profiles before relving on it

Municipal Code: 0327



Created on 6/27/2025 12:53:01PM

| Town of Vegreville | | Municipal Code: 0327 | | |
|-----------------------------------|-------------|----------------------|-------------|--|
| Accumulated Surplus | <u>2021</u> | <u>2020</u> | <u>2019</u> | |
| Unrestricted Surplus | 732,253 | 1,563,268 | 3,945,054 | |
| Restricted Surplus | 6,185,243 | 7,365,503 | 4,705,908 | |
| Equity in Tangible Capital Assets | 46,837,344 | 45,570,614 | 46,381,689 | |

| | <u>2021</u> | <u>2020</u> | <u>2019</u> |
|------------------------|-------------|-------------|-------------|
| Debt Limit Information | | | |
| Debt limit | 26,266,257 | 26,037,368 | 27,727,440 |
| Actual debt | 11,399,521 | 12,007,551 | 12,606,314 |
| Debt servicing limit | 4,377,710 | 4,339,562 | 4,621,240 |
| Actual servicing | 980,763 | 980,096 | 887,921 |
| | | | |
| Education Taxes | 2,048,530 | 2,163,457 | 2,109,292 |

lberta Government

Property Tax Rates Profile

Created on 6/27/2025 12:53:48PM

Municipal Code:

Property Tax Rates (expressed in mills)

1berta Government

Assessment Profile

Created on 6/27/2025 12:55:09PM

| Town of Vegreville | | | Municipal Code: 0327 |
|---|---------------------------|----------------------------|----------------------|
| | <u>2024</u> | <u>2023</u> | <u>2022</u> |
| Equalized Assessment | | | |
| Residential | \$495,983,786 | \$467,618,983 | \$482,707,355 |
| Farmland | 197,060 | 197,060 | 202,230 |
| Non-residential | 164,750,416 | 166,720,382 | 164,496,967 |
| Non-residential linear | 25,198,750 | 24,988,760 | 25,570,400 |
| Non-residential railway | 0 | 0 | 0 |
| Non-res. co-generating M&E | 0 | 0 | 0 |
| Machinery and equipment | 1,580,940 | 2,382,720 | 2,280,400 |
| Total = | \$687,710,952 | \$661,907,905 | \$675,257,352 |
| Equalized municipal tax rates* | 0 | 0 | 0.0134 |
| * The formula is to divide prior year's Municipal | Property Taxes by current | vear's Total Equalized Ass | essment |
| Assessment Statistics | | | |
| Total assessment services cost | \$0 | \$0 | \$0 |
| Number of Asst. Complaints Heard by Assessment Review Board | 0 | 0 | 0 |

| Govern | ment | | | |
|---|---|--|---|------------------------------------|
| Town of | Vermi | lion | | Municipal Code: 03 |
| Location De | escriptio | า | View Location Map (url to the pdf location map) | |
| Twp | Rge | Mer | Longitude | Latitude |
| 50 | 6 | W4 | 110°51' | 53°22' |
| ncorporatio | on Histor | у У | /ermilion River | |
| Incorporation | on Histor oundary | y Documer | nt <u>Search</u> (url to search results page of Annexation PDF's) | August 27, 1006 |
| Incorporation Municipal B <u>Status</u> : | on Histor oundary Tow | y Documer | nt <u>Search</u> (url to search results page of Annexation PDF's) <u>Effective Date</u> : | August 27, 1906 |
| Incorporation Municipal B <u>Status</u> : Authority: | on Histor oundary Tow Orde | y Documer n er in Cou | nt Search (url to search results page of Annexation PDF's) Effective Date: uncil 495/06 <u>Authority Date</u> : | August 27, 1906 August 27, 1906 |
| Incorporation Municipal B Status: Authority: Gazette: | on Histor oundary Tow Orde Sep | y Documer n er in Cou 15, 1906 | nt Search (url to search results page of Annexation PDF's) Effective Date: uncil 495/06 <u>Authority Date</u> : | • |
| Incorporation Municipal B <u>Status</u> : | on Histor oundary Tow Orde Sep | y Documer n er in Cou 15, 1906 cted as th | nt <u>Search</u> (url to search results page of Annexation PDF's) <u>Effective Date</u> : Authority Date: 5, p. 5 | • |
| Incorporation Municipal B Status: Authority: Gazette: Comments | on Histor oundary Tow Orde Sep : Erec Villa Orde | y Documer n er in Cou 15, 1906 ted as th ge | Int Search (url to search results page of Annexation PDF's) Incil 495/06 Effective Date: S, p. 5 Authority Date: Incil 112/06 Effective Date: Authority Date: Authority Date: | August 27, 1906 |

The Municipal Profiles are a compilation of statistical, financial, and other information about municipalities in the Province of Alberta. The information is based on reports submitted and data made available to Alberta Municipal Affairs as of today. The Ministry is not responsible for the accuracy of the information. Users are encouraged to verify the accuracy of the information contained in the Municipal Profiles before relving on it



Contacts Profile

Created on 6/27/2025 12:49:38PM

Town of Vermilion

Web Site: <u>www.vermilion.ca</u> Email: info@vermilion.ca

Hours of Operation:

8:30am-4:30pm Mon-Fri

CEO

Vacant Email:

Councillors

Paul Conlon Joshua Rayment Kevin Martin Robert Snow Robert Pulyk Kirby Whitlock

Chief Administrative Officer

Mike van der Torre Email: mvandertorre@vermilion.ca

MLA & Constituency

Garth Rowswell, Vermilion-Lloydminster-Wainwright

The Municipal Profiles are a compilation of statistical, financial, and other information about municipalities in the Province of Alberta. The information is based on reports submitted and data made available to Alberta Municipal Affairs as of today. The Ministry is not responsible for the accuracy of the information. Users are encouraged to verify the accuracy of the information contained in the Municipal Profiles before relying on it

Municipal Code: 0328

5021 - 49 Avenue Vermilion, AB T9X 1X1 Phone: 780-853-5358 Fax: 780-853-4910



Statistics Profile Created on 6/27/2025 12:51:09PM

Town of Vermilion

Municipal Code:0328

Membership in regional services commissions

Vermilion River Regional Waste Mgmt. Services Commission

| | <u>2021</u> | <u>2020</u> | <u>2019</u> | <u>2018</u> | <u>2017</u> |
|--|-------------|-------------|-------------|-------------|-------------|
| Population | | | 4,150 | 4,150 | 4,150 |
| Total Full-Time Municipal Positions | 32 | 31 | 31 | 32 | 32 |
| Total Area of Municipality (Hectares) | 1,329.0 | 1,329.0 | 1,329.0 | 1,328.0 | 1,328.0 |
| Number of Hamlets (Specialized Municipalities & Municipal Districts Only) | | | | | |
| Length of all Open Roads Maintained (Kilometers) | 67.58 | 67.58 | 67.58 | 67.58 | 67.58 |
| Water Mains Length (Kilometers) | 47.56 | 47.56 | 47.56 | 46.94 | 46.94 |
| Wastewater Mains Length (Kilometers) | 39.50 | 39.50 | 39.50 | 39.50 | 39.50 |
| Storm Drainage Mains Length (Kilometers) | 17.09 | 17.09 | 17.09 | 17.09 | 17.09 |
| Number of Residences (Summer Villages Only) | | | | | |
| Number of Dwelling Units | 1,988 | 2,038 | 2,038 | 2,038 | 2,035 |

lberta Government

Created on 6/27/2025 12:53:01PM

Town of Vermilion

| A | <u>2021</u> | <u>2020</u> | <u>2019</u> |
|---|----------------------------|--------------------|-------------------|
| Assets | * 0 7 04 004 | # 4,000,050 | #0 400 044 |
| Cash and Temporary Investments | \$3,761,664 | \$4,889,953 | \$8,102,941 |
| Taxes & Grants in Place of Taxes Receivable | 000 440 | 044 540 | 400.045 |
| Current | 229,149 | 214,543 | 123,245 |
| Arrears | 60,384 | 60,585 | 23,423 |
| Allowance | (5,000) | (5,000) | (5,000) |
| Receivable From Other Governments | 1,078,217 | 1,214,006 | 3,069,365 |
| Loans Receivable | 1,003,836 | 1,055,325 | 1,105,446 |
| Trade and Other Receivables | 1,157,205 | 1,269,453 | 3,578,270 |
| Debt Charges Recoverable | 0 | 0 | 0 |
| Inventories Held for Resale | | | |
| Land | 4,730,145 | 5,182,316 | 5,475,046 |
| Other | 0 | 0 | 0 |
| Long Term Investments | 0 | 0 | 50,000 |
| Other Current Assets | 0 | 0 | 0 |
| Other Long Term Assets | 0 | 0 | 400 |
| Total Financial Assets — | \$12,015,600 | \$13,881,181 | \$21,523,136 |
| Temporary Loans Payable | \$0 | \$0 | \$0 |
| Payable to Other Governments | 117,643 | 176,739 | 298,588 |
| Accounts Payable & Accrued Liabilities | 473,331 | 2,089,824 | 2,840,561 |
| Deposit Liabilities | 16,290 | 11,935 | 10,565 |
| Deferred Revenue | 1,908,567 | 1,160,087 | 1,723,766 |
| Long Term Debt | 10,751,252 | 11,500,721 | 12,524,821 |
| Other Current Liabilities | 277,448 | 268,783 | 0 |
| Other Long Term Liabilities | 0 | 0 | 0 |
| | | | \$17,398,301 |
| - | | | |
| Net Financial Assets (Net Debt) | \$(1,528,931) | \$(1,326,908) | \$4,124,835 |
| Non-Financial Assets | | | |
| Tangible Capital Assets | \$73,794,636 | \$71,101,797 | \$60,896,666 |
| Inventory for Consumption | 117,888 | 110,645 | 174,428 |
| Prepaid Expenses | 1,081,719 | 1,287,196 | 92,533 |
| Total Non-Financial Assets | \$74,994,243 | \$72,499,638 | \$61,163,627 |
| Accumulated Surplus | \$73,465,312 | \$71,172,730 | \$65,288,462 |

The Municipal Profiles are a compilation of statistical, financial, and other information about municipalities in the Province of Alberta. The information is based on reports submitted and data made available to Alberta Municipal Affairs as of today. The Ministry is not responsible for the accuracy of the information. Users are encouraged to verify the accuracy of the information contained in the Municipal Profiles before reliving on it

Municipal Code: 0328



Created on 6/27/2025 12:53:01PM

| Town of Vermilion | | М | unicipal Code: 0328 |
|-----------------------------------|-------------|-------------|---------------------|
| | <u>2021</u> | <u>2020</u> | <u>2019</u> |
| Accumulated Surplus | | | |
| Unrestricted Surplus | 2,466,230 | 1,944,550 | 2,041,372 |
| Restricted Surplus | 5,335,617 | 6,660,691 | 11,572,370 |
| Equity in Tangible Capital Assets | 65,663,465 | 62,567,489 | 51,674,720 |

| | <u>2021</u> | <u>2020</u> | <u>2019</u> |
|------------------------|-------------|-------------|-------------|
| Debt Limit Information | | | |
| Debt limit | 19,819,628 | 17,205,075 | 18,191,109 |
| Actual debt | 10,897,722 | 11,666,706 | 12,524,821 |
| Debt servicing limit | 3,303,271 | 2,867,513 | 3,031,852 |
| Actual servicing | 1,359,275 | 1,577,734 | 1,519,779 |
| | | | |
| Education Taxes | 1,658,382 | 1,695,194 | 1,698,004 |

lberta Government

Property Tax Rates Profile

Created on 6/27/2025 12:53:48PM

Municipal Code:

Property Tax Rates (expressed in mills)

1berta Government

Assessment Profile

Created on 6/27/2025 12:55:10PM

| Town of Vermilion | | | Municipal Code: 0328 |
|---|-----------------------------|----------------------------|----------------------|
| | <u>2024</u> | <u>2023</u> | <u>2022</u> |
| Equalized Assessment | | | |
| Residential | \$409,355,370 | \$390,246,049 | \$374,484,107 |
| Farmland | 65,590 | 65,590 | 65,590 |
| Non-residential | 155,322,954 | 151,708,728 | 144,271,293 |
| Non-residential linear | 19,668,350 | 18,743,200 | 19,228,670 |
| Non-residential railway | 0 | 0 | 0 |
| Non-res. co-generating M&E | 0 | 0 | 0 |
| Machinery and equipment | 1,683,900 | 1,620,520 | 1,473,880 |
| Total = | \$586,096,164 | \$562,384,087 | \$539,523,540 |
| Equalized municipal tax rates* | 0 | 0 | 0.0100 |
| * The formula is to divide prior year's Municipal | Property Taxes by current y | vear's Total Equalized Ass | sessment |
| Assessment Statistics | | | |
| Total assessment services cost | \$0 | \$0 | \$0 |
| Number of Asst. Complaints Heard by Assessment Review Board | 0 | 0 | 0 |

| Gove | erta rnment | | Location and History Prof Created on 6/27/2025 12:47:42P | | |
|--|--|---|--|---|--|
| Town o | of Viking |] | | | Municipal Code: 0 |
| Location | Descriptio | ו | View Location Map (url to the pdf loc | cation map) | |
| Twp | Rge | Mer | | Longitude | Latitude |
| 47 | 13 | W4 | | 111°46' | 53°6' |
| Incorpora | ghbour: Be | у | | of Approvation PDE(s) | |
| Incorpora Municipal | ation Histor | ' y Docume | unty <u>nt Search</u> (url to search results page | | |
| Incorpora <u>Municipal</u> <u>Status</u> : | ntion Histor Boundary Tow | 'y Docume n | nt Search (url to search results page | Effective Date: | November 10, 1952 |
| Incorpora <u>Municipal</u> <u>Status</u> : <u>Authority</u> | tion Histor Boundary Tow <u>:</u> Proc | y Docume n clamatior | nt <u>Search</u> (<i>url to search results page</i> n Order in Council 1626/52 | | November 10, 1952 November 10, 1952 |
| Incorpora <u>Municipal</u> <u>Status</u> : <u>Authority</u> <u>Gazette</u> : | tion Histor Boundary Tow <u>:</u> Proc | y Docume n clamatior 29, 1952 | nt <u>Search</u> (<i>url to search results page</i> n Order in Council 1626/52 2, p. 1628 | Effective Date: | |
| Incorpora <u>Municipal</u> <u>Status</u> : <u>Authority</u> <u>Gazette</u> : | tion Histor Boundary Tow <u>:</u> Proc | y Docume n clamatior 29, 1952 | nt <u>Search</u> (<i>url to search results page</i> n Order in Council 1626/52 | Effective Date: | |
| Incorpora <u>Municipal</u> <u>Status</u> : <u>Authority</u> | tion Histor Boundary Tow <u>:</u> Proc | y Docume n clamatior 29, 1952 ned as th | nt <u>Search</u> (<i>url to search results page</i> n Order in Council 1626/52 2, p. 1628 | Effective Date: | |
| Incorpora <u>Municipal</u> <u>Status</u> : <u>Authority</u> <u>Gazette</u> : <u>Commen</u> | tion Histor Boundary Tow <u>c</u> : Proc Nov <u>ts</u> : Forr Villa | y Docume n clamatior 29, 1952 ned as th ge | nt <u>Search</u> (<i>url to search results page</i> n Order in Council 1626/52 2, p. 1628 | Effective Date: Authority Date: | November 10, 1952 |
| Incorpora <u>Municipal</u> <u>Status</u> : <u>Authority</u> <u>Gazette</u> : <u>Commen</u> <u>Status</u> : | tion Histor Boundary Tow <u>c</u> : Proc Nov <u>ts</u> : Forr <u>Villa</u> <u>c</u> : Ord | y Docume n clamatior 29, 1952 ned as th ge | nt <u>Search</u> (<i>url to search results page</i> n Order in Council 1626/52 2, p. 1628 ne Town of Viking. | Effective Date: Authority Date: Effective Date: | November 10, 1952 February 05, 1909 |



Contacts Profile

Created on 6/27/2025 12:49:38PM

Town of Viking

Web Site: <u>www.viking.ca</u> Email: info.account@viking.ca

Hours of Operation:

9:00am-4:00pm Mon-Fri

Mayor

James Michael Buttner Email: james.buttner@viking.ca

Councillors

Judy Acres Julianna Merta Dana Ewashko

Cindy Lou Lefsrud

Chief Administrative Officer

Doug Lefsrud Email: cao@viking.ca

MLA & Constituency

Jackie Lovely, Camrose

The Municipal Profiles are a compilation of statistical, financial, and other information about municipalities in the Province of Alberta. The information is based on reports submitted and data made available to Alberta Municipal Affairs as of today. The Ministry is not responsible for the accuracy of the information. Users are encouraged to verify the accuracy of the information contained in the Municipal Profiles before relying on it

Municipal Code: 0331

PO Box 369 Viking, AB T0B 4N0 **Phone:** 780-336-3466 **Fax:** 780-336-2660



Statistics Profile

Created on 6/27/2025 12:51:09PM

Town of Viking

Municipal Code:0331

Membership in regional services commissions

Beaver Emergency Services Commission

Highway 14 Regional Water Services Commission

| | <u>2021</u> | <u>2020</u> | <u>2019</u> | <u>2018</u> | <u>2017</u> |
|--|-------------|-------------|-------------|-------------|-------------|
| Population | | | 1,083 | 1,083 | 1,083 |
| Total Full-Time Municipal Positions | 9 | 7 | 7 | 7 | 6 |
| Total Area of Municipality (Hectares) | 362.0 | 362.0 | 362.0 | 201.3 | 201.3 |
| Number of Hamlets (Specialized Municipalities & Municipal Districts Only) | | | | | |
| Length of all Open Roads Maintained (Kilometers) | 14.81 | 14.81 | 14.81 | 14.81 | 14.81 |
| Water Mains Length (Kilometers) | 13.72 | 13.72 | 13.72 | 13.72 | 13.72 |
| Wastewater Mains Length (Kilometers) | 17.93 | 17.93 | 17.93 | 17.93 | 17.93 |
| Storm Drainage Mains Length (Kilometers) | 4.39 | 4.39 | 4.39 | 4.39 | 4.39 |
| Number of Residences (Summer Villages Only) | | | | | |
| Number of Dwelling Units | 491 | 491 | 491 | 491 | 495 |

lberta Government

Municipal Code: 0331

Created on 6/27/2025 12:53:01PM

Town of Viking

| • | <u>2021</u> | <u>2020</u> | <u>2019</u> |
|---|--------------------|-----------------|---------------------|
| Assets | A 4 000 004 | 4000 170 | * ~~~~~~~~~ |
| Cash and Temporary Investments | \$1,382,924 | \$998,478 | \$626,880 |
| Taxes & Grants in Place of Taxes Receivable | | 00.007 | 175 004 |
| Current | 55,084 | 62,307 | 175,601 |
| Arrears | 118,505 | 177,446 | 234,700 |
| Allowance | 0 | (47,500) | (41,630) |
| Receivable From Other Governments | 695,856 | 531,822 | 469,486 |
| Loans Receivable | 0 | 0 | 0 |
| Trade and Other Receivables | 371,898 | 494,443 | 524,448 |
| Debt Charges Recoverable | 0 | 0 | 0 |
| Inventories Held for Resale | | | |
| Land | 226,826 | 226,826 | 233,540 |
| Other | 6,517 | 5,654 | 6,949 |
| Long Term Investments | 0 | 0 | 0 |
| Other Current Assets | 0 | 0 | 0 |
| Other Long Term Assets | 0 | 0 | 0 |
| Total Financial Assets — | \$2,857,610 | \$2,449,476 | \$2,229,974 |
| Temporary Loans Payable | \$0 | \$50,508 | \$0 |
| Payable to Other Governments | 0 | 0 | 0 |
| Accounts Payable & Accrued Liabilities | 236,525 | 298,483 | 191,810 |
| Deposit Liabilities | 1,654 | 1,654 | 2,005 |
| Deferred Revenue | 695,261 | 551,497 | 494,822 |
| Long Term Debt | 1,928,100 | 2,148,316 | 2,445,814 |
| Other Current Liabilities | 0 | 0 | 0 |
| Other Long Term Liabilities | 0 | 0 | 0 |
| Total Liabilities | \$2,861,540 | \$3,050,458 | \$3,134,451 |
| Net Financial Assets (Net Debt) | \$(3,930) | \$(600,982) | \$(904,477) |
| Non-Financial Assets | | | |
| Tangible Capital Assets | \$19,489,234 | \$19,784,622 | \$19,411,687 |
| Inventory for Consumption | 0 | 0 | 0 |
| Prepaid Expenses | 19,361 | 31,951 | 37,766 |
| Total Non-Financial Assets | \$19,508,595 | \$19,816,573 | \$19,449,453 |
| Accumulated Surplus | \$19,504,665 | \$19,215,591 | <u>\$18,544,976</u> |



Created on 6/27/2025 12:53:01PM

| Town of Viking | | Μι | unicipal Code: 0331 |
|-----------------------------------|-------------|-------------|---------------------|
| | <u>2021</u> | <u>2020</u> | <u>2019</u> |
| Accumulated Surplus | | | |
| Unrestricted Surplus | 1,651,927 | 1,287,681 | 1,287,499 |
| Restricted Surplus | 291,604 | 291,604 | 291,604 |
| Equity in Tangible Capital Assets | 17,561,134 | 17,636,306 | 16,965,873 |

| | <u>2021</u> | <u>2020</u> | <u>2019</u> |
|------------------------|-------------|-------------|-------------|
| Debt Limit Information | | | |
| Debt limit | 5,954,730 | 5,469,353 | 5,900,825 |
| Actual debt | 1,928,100 | 2,148,316 | 2,445,814 |
| Debt servicing limit | 992,455 | 911,559 | 983,471 |
| Actual servicing | 264,636 | 275,775 | 304,261 |
| | | | |
| Education Taxes | 270,096 | 271,718 | 275,521 |

lberta Government

Property Tax Rates Profile

Created on 6/27/2025 12:53:48PM

Municipal Code:

Property Tax Rates (expressed in mills)

1berta Government

Assessment Profile

Created on 6/27/2025 12:55:10PM

| Town of Viking | | Ν | /unicipal Code: 0331 |
|---|-----------------------------|----------------------------|----------------------|
| | <u>2024</u> | <u>2023</u> | <u>2022</u> |
| Equalized Assessment | | | |
| Residential | \$70,966,663 | \$71,448,069 | \$70,926,454 |
| Farmland | 14,730 | 14,730 | 14,730 |
| Non-residential | 19,635,621 | 18,632,837 | 17,989,610 |
| Non-residential linear | 2,361,590 | 2,203,340 | 2,130,910 |
| Non-residential railway | 0 | 0 | 0 |
| Non-res. co-generating M&E | 0 | 0 | 0 |
| Machinery and equipment | 769,810 | 684,210 | 688,470 |
| Total | \$93,748,414 | \$92,983,186 | \$91,750,174 |
| Equalized municipal tax rates* | 0 | 0 | 0.0143 |
| * The formula is to divide prior year's Municipal F | Property Taxes by current y | ear's Total Equalized Asse | essment |
| Assessment Statistics | | | |
| Total assessment services cost | \$0 | \$0 | \$0 |
| Number of Asst. Complaints Heard by Assessment Review Board | 0 | 0 | 0 |

| Gove | encos ernment | | Created on 6/27/2025 12:47:42PM | | |
|--|---|--|---|--|------------------------------------|
| Town | of Vulca | n | | | Municipal Code: 0 |
| _ocation | Descriptio | n | View Location Map (url to the pdf location map) | | |
| Twp | Rge | Mer | | Longitude | Latitude |
| 17 | 24 | W4 | | 113°15' | 50°24' |
| Incorpora | ghbour: Vu | ry | | | |
| Incorpora Municipal | ation Histor | r y Documer | nt <u>Search</u> (url to search results page of Annexati | | |
| Incorpora <u>Municipal</u> <u>Status</u> : | ation Histor Boundary Tow | r y Documer n | nt <u>Search</u> (url to search results page of Annexati | ctive Date: | June 15, 1921 |
| Incorpora <u>Municipal</u> <u>Status</u> : <u>Authority</u> | ation Histor I Boundary Tow <u>/</u> : Prod | r y Documer n clamation | n <u>t Search</u> (url to search results page of Annexati Effe n Order in Council 928/21 | | June 15, 1921 June 06, 1921 |
| Incorpora <u>Municipal</u> <u>Status</u> : <u>Authority</u> <u>Gazette</u> : | ation Histor I Boundary Tow <u>(</u> : Prod Jun | r y Documer n clamation 15, 1921 | nt <u>Search</u> (url to search results page of Annexati Effe Order in Council 928/21 <u>Autl</u> , p. 323 | ctive Date: | |
| Incorpora <u>Municipal</u> <u>Status</u> : <u>Authority</u> <u>Gazette</u> : | ation Histor I Boundary Tow <u>(</u> : Prod Jun | r y Documer n clamation 15, 1921 | n <u>t Search</u> (url to search results page of Annexati Effe n Order in Council 928/21 | ctive Date: | |
| Incorpora | ation Histor I Boundary Tow <u>(</u> : Prod Jun | ry Documer n clamation 15, 1921 cted as th | nt <u>Search</u> (url to search results page of Annexati Effe of Order in Council 928/21 , p. 323 ne Town of Vulcan. | ctive Date: | |
| Incorpora <u>Municipal</u> <u>Status</u> : <u>Authority</u> <u>Gazette</u> : <u>Commen</u> | ation Histor I Boundary Tow <u>(</u> : Prod Jun (<u>ts</u> : Ered Villa | ry Documer n clamation 15, 1921 cted as th | nt <u>Search</u> (url to search results page of Annexati Dorder in Council 928/21 , p. 323 ne Town of Vulcan. <u>Effe</u> | octive Date: hority Date: | June 06, 1921 |
| Incorpora <u>Municipal</u> <u>Status</u> : <u>Authority</u> <u>Gazette</u> : <u>Commen</u> <u>Status</u> : | ation Histor I Boundary Tow <u>2</u> : Prod Jun <u>ts</u> : Ered Villa <u>2</u> : Ord Dec | ry Documer n clamation 15, 1921 cted as th ge er in Cou 31, 1912 | nt Search (url to search results page of Annexati Effe of Order in Council 928/21 Aution , p. 323 ne Town of Vulcan. <u>Effe</u> ancil 1125/12 | ective Date: hority Date: ective Date: | June 06, 1921 December 23, 1912 |

The Municipal Profiles are a compilation of statistical, financial, and other information about municipalities in the Province of Alberta. The information is based on reports submitted and data made available to Alberta Municipal Affairs as of today. The Ministry is not responsible for the accuracy of the information. Users are encouraged to verify the accuracy of the information contained in the Municipal Profiles before relving on it



Contacts Profile

Created on 6/27/2025 12:49:39PM

Town of Vulcan

Web Site: <u>www.townofvulcan.ca</u> Email: admin@townofvulcan.ca

Hours of Operation:

8:30am-4:30pm Mon-Fri

Mayor

Thomas Grant Email: tgrant@townofvulcan.ca

Councillors

Richard DeBolt Barbara Moore Coffey

Coleman Dunham Judith Ann Sanderson Lyle Magnuson William Smith

Chief Administrative Officer

Kim Fath Email: kfath@townofvulcan.ca

MLA & Constituency

Honourable Joseph Schow, Cardston-Siksika

The Municipal Profiles are a compilation of statistical, financial, and other information about municipalities in the Province of Alberta. The information is based on reports submitted and data made available to Alberta Municipal Affairs as of today. The Ministry is not responsible for the accuracy of the information. Users are encouraged to verify the accuracy of the information contained in the Municipal Profiles before relying on it

Municipal Code: 0333

PO Box 360 Vulcan, AB T0L 2B0 Phone: 403-485-2417 Fax: 403-485-2914



Statistics Profile Created on 6/27/2025 12:51:09PM

Town of Vulcan

Municipal Code:0333

Membership in regional services commissions

Foothills Regional Emergency Services Commission

Oldman River Regional Services Commission

Twin Valley Regional Water Services Commission

Vulcan District Waste Commission

| | <u>2021</u> | <u>2020</u> | <u>2019</u> | <u>2018</u> | <u>2017</u> |
|--|-------------|-------------|-------------|-------------|-------------|
| Population | | | 1,917 | 1,917 | 1,917 |
| Total Full-Time Municipal Positions | 18 | 18 | 18 | 16 | 16 |
| Total Area of Municipality (Hectares) | 610.0 | 610.0 | 610.0 | 613.3 | 613.3 |
| Number of Hamlets (Specialized Municipalities & Municipal Districts Only) | | | | | |
| Length of all Open Roads Maintained (Kilometers) | 34.26 | 34.26 | 34.26 | 34.26 | 34.26 |
| Water Mains Length (Kilometers) | 24.69 | 24.69 | 24.69 | 24.69 | 24.69 |
| Wastewater Mains Length (Kilometers) | 26.83 | 26.83 | 26.83 | 26.83 | 26.83 |
| Storm Drainage Mains Length (Kilometers) | 8.00 | 8.00 | 8.00 | 8.00 | 8.00 |
| Number of Residences (Summer Villages Only) | | | | | |
| Number of Dwelling Units | 864 | 860 | 860 | 860 | 860 |

hosta

Created on 6/27/2025 12:53:02PM

Town of Vulcan

<u>2021</u> 2020 <u>2019</u> Assets \$2,964,339 \$2,119,243 \$0 Cash and Temporary Investments Taxes & Grants in Place of Taxes Receivable Current 139,858 168,800 151,977 Arrears 50,551 43,783 82,324 0 0 0 Allowance **Receivable From Other Governments** 1,028,112 554,341 453.051 0 Loans Receivable 0 0 Trade and Other Receivables 299.336 286,985 232,785 **Debt Charges Recoverable** 0 0 0 Inventories Held for Resale Land 1,062,514 1,062,514 1,062,514 Other 0 0 0 0 0 0 Long Term Investments 0 0 0 Other Current Assets 0 0 0 Other Long Term Assets **Total Financial Assets** \$4,699,614 \$2,116,423 \$4,946,990 Liabilities \$0 \$271,619 \$0 **Temporary Loans Payable** Payable to Other Governments 0 0 0 262,689 198,072 243,402 Accounts Payable & Accrued Liabilities **Deposit Liabilities** 85,777 26,136 22,525 **Deferred Revenue** 1,167,987 448,933 2,028,747 Long Term Debt 4,113,182 2,593,590 2,756,810 Other Current Liabilities 0 0 0 0 0 Other Long Term Liabilities 0 **Total Liabilities** \$5,629,635 \$3,538,350 \$5,051,484 \$(930,021) \$(1,421,927) \$(104,494) Net Financial Assets (Net Debt) **Non-Financial Assets Tangible Capital Assets** \$24,566,729 \$24,920,205 \$20,292,680 Inventory for Consumption 94,751 61,324 76,091 Prepaid Expenses 81,637 79,415 63,512 **Total Non-Financial Assets** \$24,743,117 \$25,060,944 \$20,432,283 **Accumulated Surplus** \$23,813,096 \$23,639,017 \$20,327,789

The Municipal Profiles are a compilation of statistical, financial, and other information about municipalities in the Province of Alberta. The information is based on reports submitted and data made available to Alberta Municipal Affairs as of today. The Ministry is not responsible for the accuracy of the information. Users are encouraged to verify the accuracy of the information contained in the Municipal Profiles before relving on it

Municipal Code: 0333



Created on 6/27/2025 12:53:02PM

| Town of Vulcan | | М | unicipal Code: 0333 |
|-----------------------------------|-------------|-------------|---------------------|
| Accumulated Surplus | <u>2021</u> | <u>2020</u> | <u>2019</u> |
| Unrestricted Surplus | 1,209,013 | (613,195) | 320,129 |
| Restricted Surplus | 1,352,350 | 1,097,271 | 1,614,174 |
| Equity in Tangible Capital Assets | 21,251,733 | 23,154,941 | 18,393,486 |

| | <u>2021</u> | <u>2020</u> | <u>2019</u> |
|------------------------|-------------|-------------|-------------|
| Debt Limit Information | | | |
| Debt limit | 8,886,365 | 9,584,735 | 8,585,855 |
| Actual debt | 4,390,464 | 3,221,466 | 3,188,883 |
| Debt servicing limit | 1,481,061 | 1,597,456 | 1,430,976 |
| Actual servicing | 372,136 | 622,893 | 347,071 |
| | | | |
| Education Taxes | 590,086 | 584,759 | 584,403 |

lberta Government

Property Tax Rates Profile

Created on 6/27/2025 12:53:48PM

Municipal Code:

Property Tax Rates (expressed in mills)

1berta Government

Assessment Profile

Created on 6/27/2025 12:55:10PM

| Town of Vulcan | | | Municipal Code: 0333 |
|---|---------------------------|----------------------------|----------------------|
| | <u>2024</u> | <u>2023</u> | <u>2022</u> |
| Equalized Assessment | | | |
| Residential | \$197,819,718 | \$183,876,979 | \$176,808,955 |
| Farmland | 110,490 | 110,490 | 110,490 |
| Non-residential | 37,950,596 | 35,183,161 | 36,130,309 |
| Non-residential linear | 3,519,760 | 3,029,040 | 2,953,830 |
| Non-residential railway | 0 | 0 | 0 |
| Non-res. co-generating M&E | 0 | 0 | 0 |
| Machinery and equipment | 895,750 | 843,090 | 827,860 |
| Total = | \$240,296,314 | \$223,042,760 | \$216,831,444 |
| Equalized municipal tax rates* | 0 | 0 | 0.0113 |
| * The formula is to divide prior year's Municipal | Property Taxes by current | vear's Total Equalized Ass | essment |
| Assessment Statistics | | | |
| Total assessment services cost | \$0 | \$0 | \$0 |
| Number of Asst. Complaints Heard by Assessment Review Board | 0 | 0 | 0 |

| Alb | erta | | cation and History Profile | | |
|--|---|---|--|--|--|
| Gove | rnment | Cre | ated on 6/27/2025 12:47:42PM | | |
| Town o | of Wain | wright | | | Municipal Code: 03 |
| Location I | Descriptio | n <u>Vie</u> | w Location Map (url to the pdf location | on map) | |
| Twp | Rge | Mer | | Longitude | Latitude |
| 44 | 6 | W4 | | 110°52' | 52°49' |
| - | tion Histor | • | | | |
| <u>Municipal</u> | Boundary | Document Se | earch (url to search results page of A | | July 14, 1910 |
| Municipal <u>Status</u> : | Boundary Tow | <u>Document Se</u> n | <u>earch</u> (<i>url to search results page of A</i> der in Council 401/10 | Effective Date: | • |
| • | Boundary Tow : Proc | <u>Document Se</u> n | der in Council 401/10 | | July 14, 1910 July 20, 1910 |
| Municipal <u>Status</u> : Authority | Boundary Tow <u>:</u> Proo Aug | Document Se n clamation Ore 15, 1910, p. | der in Council 401/10 | Effective Date: | • |
| Municipal Status: Authority Gazette: | Boundary Tow <u>:</u> Proo Aug | Document Se rn clamation Ord 1 15, 1910, p. cted as the To | der in Council 401/10 397 | Effective Date: | July 20, 1910 |
| <u>Municipal</u> <u>Status</u> : <u>Authority</u> <u>Gazette</u> : <u>Commen</u> | Boundary Tow g: Proo Aug ts: Ereo Villa | Document Se rn clamation Ord 1 15, 1910, p. cted as the To | der in Council 401/10 397 | Effective Date: Authority Date: | • |
| Municipal Status: Authority Gazette: Comment Status: | Boundary Tow 2: Proo Aug ts: Ereo Villa 2: Not Ann | Document Se rn clamation Ord 1 15, 1910, p. cted as the To age Available ual Report, 1 | der in Council 401/10 397 own of Wainwright. | Effective Date: Authority Date: Effective Date: Authority Date: | July 20, 1910 March 25, 1909 July 14, 1908 |

The Municipal Profiles are a compilation of statistical, financial, and other information about municipalities in the Province of Alberta. The information is based on reports submitted and data made available to Alberta Municipal Affairs as of today. The Ministry is not responsible for the accuracy of the information. Users are encouraged to verify the accuracy of the information contained in the Municipal Profiles before relving on it



Contacts Profile

Created on 6/27/2025 12:49:39PM

Town of Wainwright

Municipal Code: 0335

Fax: 780-842-2898

Wainwright, AB T9W 1R1 Phone: 780-842-3381

1018 - 2 Avenue

Web Site: <u>www.wainwright.ca</u> Email: receptionist@wainwright.ca

Hours of Operation: 8:30am-4:30pm Mon-Fri

Mayor Bruce Pugh

Email: bpugh@wainwright.ca

Councillors

Will Challenger Ariel Haubrich Bob Foley Patrick Moroz Rick Fountain Vince Saretsky

Chief Administrative Officer

Karrie Gau Email: kgau@wainwright.ca

MLA & Constituency

Garth Rowswell, Vermilion-Lloydminster-Wainwright



Statistics Profile Created on 6/27/2025 12:51:10PM

Town of Wainwright

Municipal Code:0335

Membership in regional services commissions

(None)

| | <u>2021</u> | <u>2020</u> | <u>2019</u> | <u>2018</u> | <u>2017</u> |
|--|-------------|-------------|-------------|-------------|-------------|
| Population | | | 6,270 | 6,270 | 6,270 |
| Total Full-Time Municipal Positions | 45 | 44 | 46 | 45 | 45 |
| Total Area of Municipality (Hectares) | 1,238.0 | 1,238.0 | 1,238.0 | 924.0 | 924.0 |
| Number of Hamlets (Specialized Municipalities & Municipal Districts Only) | | | | | |
| Length of all Open Roads Maintained (Kilometers) | 96.70 | 96.70 | 96.70 | 96.70 | 96.70 |
| Water Mains Length (Kilometers) | 60.10 | 60.10 | 60.00 | 60.00 | 60.00 |
| Wastewater Mains Length (Kilometers) | 48.50 | 46.25 | 46.00 | 46.00 | 46.00 |
| Storm Drainage Mains Length (Kilometers) | 15.70 | 15.70 | 15.70 | 15.70 | 15.70 |
| Number of Residences (Summer Villages Only) | | | | | |
| Number of Dwelling Units | 3,045 | 3,025 | 3,025 | 2,926 | 2,885 |

lberta Government

Created on 6/27/2025 12:53:02PM

Town of Wainwright

Municipal Code: 0335

| Assets | <u>2021</u> | <u>2020</u> | <u>2019</u> |
|---|----------------------|---|--------------|
| Cash and Temporary Investments | \$8,088,225 | \$5,009,116 | \$4,064,166 |
| Taxes & Grants in Place of Taxes Receivable | <i>\\\\\\\\\\\\\</i> | <i>\</i> \ , <i>\</i> \ , <i>\</i> | <i> </i> |
| Current | 141,418 | 133,946 | 156,797 |
| Arrears | 32,685 | 26,288 | 77,688 |
| Allowance | 0 | 0 | 0 |
| Receivable From Other Governments | 2,339,135 | 1,015,509 | 351,217 |
| Loans Receivable | 67,500 | 67,500 | 67,500 |
| Trade and Other Receivables | 1,648,716 | 1,146,082 | 1,173,952 |
| Debt Charges Recoverable | 0 | 0 | 0 |
| Inventories Held for Resale | | | |
| Land | 6,990,678 | 6,599,630 | 6,337,184 |
| Other | 0 | 0 | 0 |
| Long Term Investments | 746 | 746 | 746 |
| Other Current Assets | 4,500,000 | 6,500,000 | 4,500,000 |
| Other Long Term Assets | 9,000,000 | 9,000,000 | 9,000,000 |
| Total Financial Assets | \$32,809,103 | \$29,498,817 | \$25,729,250 |
| Liabilities | | | |
| Temporary Loans Payable | \$0 | \$0 | \$0 |
| Payable to Other Governments | 728,591 | 546,950 | 403,455 |
| Accounts Payable & Accrued Liabilities | 1,495,560 | 1,068,819 | 981,941 |
| Deposit Liabilities | 18,843 | 21,843 | 24,343 |
| Deferred Revenue | 1,950,593 | 2,358,212 | 1,574,522 |
| Long Term Debt | 3,250,000 | 3,750,000 | 4,250,000 |
| Other Current Liabilities | 442,323 | 116,499 | 130,330 |
| Other Long Term Liabilities | 0 | 0 | 0 |
| Total Liabilities | \$7,885,910 | \$7,862,323 | \$7,364,591 |
| Net Financial Assets (Net Debt) | \$24,923,193 | \$21,636,494 | \$18,364,659 |
| Non-Financial Assets | | | |
| Tangible Capital Assets | \$82,224,235 | \$80,179,429 | \$80,297,566 |
| Inventory for Consumption | 0 | 0 | 0 |
| Prepaid Expenses | 89,836 | 130,750 | 85,170 |
| Total Non-Financial Assets | \$82,314,071 | \$80,310,179 | \$80,382,736 |
| Accumulated Surplus | <u>\$107,237,264</u> | \$101,946,673 | \$98,747,395 |



Created on 6/27/2025 12:53:02PM

| Town of Wainwright | | Μι | unicipal Code: 0335 |
|-----------------------------------|-------------|-------------|---------------------|
| Accumulated Surplus | <u>2021</u> | <u>2020</u> | <u>2019</u> |
| Unrestricted Surplus | 4,400,161 | 3,807,026 | 2,427,010 |
| Restricted Surplus | 23,862,868 | 21,710,218 | 20,272,819 |
| Equity in Tangible Capital Assets | 78,974,235 | 76,429,429 | 76,047,566 |

| | <u>2021</u> | <u>2020</u> | <u>2019</u> |
|------------------------|-------------|-------------|-------------|
| Debt Limit Information | | | |
| Debt limit | 31,680,735 | 29,303,295 | 28,272,251 |
| Actual debt | 3,250,000 | 3,750,000 | 4,250,000 |
| Debt servicing limit | 5,280,123 | 4,883,883 | 4,712,042 |
| Actual servicing | 614,050 | 632,300 | 650,563 |
| | | | |
| Education Taxes | 2,447,929 | 2,438,454 | 2,387,193 |

lberta Government

Property Tax Rates Profile

Created on 6/27/2025 12:53:48PM

Municipal Code:

Property Tax Rates (expressed in mills)

Assessment Profile

1berta

Government

Created on 6/27/2025 12:55:10PM

| Town of Wainwright | | | Municipal Code: 0335 |
|---|---------------------------|----------------------------|----------------------|
| | <u>2024</u> | <u>2023</u> | <u>2022</u> |
| Equalized Assessment | | | |
| Residential | \$643,219,423 | \$620,589,651 | \$605,420,867 |
| Farmland | 173,450 | 177,790 | 177,790 |
| Non-residential | 239,448,988 | 229,450,614 | 220,190,906 |
| Non-residential linear | 13,767,870 | 13,846,850 | 13,351,800 |
| Non-residential railway | 0 | 0 | 0 |
| Non-res. co-generating M&E | 0 | 0 | 0 |
| Machinery and equipment | 8,984,780 | 8,241,550 | 8,089,490 |
| Total | \$905,594,511 | \$872,306,455 | \$847,230,853 |
| Equalized municipal tax rates* | 0 | 0 | 0.0075 |
| * The formula is to divide prior year's Municipal i | Property Taxes by current | year's Total Equalized Ass | sessment |
| Assessment Statistics | | | |
| Total assessment services cost | \$0 | \$0 | \$0 |
| Number of Asst. Complaints Heard by Assessment Review Board | 0 | 0 | 0 |

| Government | | | Location and History Profile Created on 6/27/2025 12:47:43PM | | |
|---|---|---|---|---|-----------------------------------|
| Town o | f Wem | bley | | | Municipal Code: 03 |
| Location D | escriptio | n | View Location Map (url to the pdf location | on map) | |
| Twp 71 | Rge 8 | Mer W6 | | Longitude 119°8' | Latitude 55°9' |
| ncorporat | ion Histor | у У | t Search (url to search results page of 4 | Approvation PDE's | |
| Incorporat | ion Histor | 'y Documen | arande Prairie No. 1 <u>t Search</u> (url to search results page of A | Annexation PDF's) | August 01, 1980 |
| Incorporat Municipal I <u>Status</u> : | ion Histo i Boundary Tow | 'y Documen | | | August 01, 1980 July 16, 1980 |
| Incorporat <u>Municipal I</u> <u>Status</u> : <u>Authority</u> : | ion Histor Boundary Tow Ord Aug | y Documen n er in Cour 15, 1980 | <u>t Search</u> (url to search results page of A ncil 666/80 , p. 2795 | Effective Date: | • |
| Incorporat <u>Municipal I</u> <u>Status</u> : <u>Authority</u> : <u>Gazette</u> : | ion Histor Boundary Tow Orde Aug | y Documen n er in Cour 15, 1980 | <u>t Search</u> (url to search results page of A ncil 666/80 | Effective Date: | • |
| Incorporat | ion Histor Boundary Tow Orde Aug | y Documen n er in Cour 15, 1980 ned as th | <u>t Search</u> (url to search results page of A ncil 666/80 , p. 2795 | Effective Date: | July 16, 1980 January 03, 1928 |
| Incorporat <u>Municipal I</u> <u>Status</u> : <u>Authority</u> : <u>Gazette</u> : <u>Comment</u> : | ion Histor Boundary Tow Orde Aug s: Forr Silla Mini | y Documen n er in Cour 15, 1980 ned as th ge sterial Or | <u>t Search</u> (url to search results page of A ncil 666/80 , p. 2795 e Town of Wembley. der | Effective Date: Authority Date: | • |
| Incorporat Municipal I Status: Authority: Gazette: Comment: Status: | ion Histor Boundary Tow Orde Aug s: Forr Silla Mini Feb | y Documen n er in Cour 15, 1980 ned as th ge sterial Or 15, 1928 | <u>t Search</u> (url to search results page of A ncil 666/80 , p. 2795 e Town of Wembley. der | Effective Date: Authority Date: Effective Date: | July 16, 1980 January 03, 1928 |

The Municipal Profiles are a compilation of statistical, financial, and other information about municipalities in the Province of Alberta. The information is based on reports submitted and data made available to Alberta Municipal Affairs as of today. The Ministry is not responsible for the accuracy of the information. Users are encouraged to verify the accuracy of the information contained in the Municipal Profiles before relving on it



Contacts Profile

Created on 6/27/2025 12:49:40PM

Town of Wembley

Web Site: <u>www.wembley.ca</u> Email: admin@wembley.ca

Hours of Operation:

8:30am-4:30pm Mon-Fri

Mayor

Kelly Peterson Email: mayorpeterson@wembley.ca

Councillors

Shaun Baker Tanya Skinner Robert Berlasty Anna Underwood Tyrel Johnson Rebecca Ward

Chief Administrative Officer

Noreen Zhang Email: admin@wembley.ca

MLA & Constituency

Ron Wiebe, Grande Prairie-Wapiti

The Municipal Profiles are a compilation of statistical, financial, and other information about municipalities in the Province of Alberta. The information is based on reports submitted and data made available to Alberta Municipal Affairs as of today. The Ministry is not responsible for the accuracy of the information. Users are encouraged to verify the accuracy of the information contained in the Municipal Profiles before relying on it

Municipal Code: 0343

PO Box 89 Wembley, AB T0H 3S0 Phone: 780-766-2269 Fax: 780-766-2868



Statistics Profile Created on 6/27/2025 12:51:10PM

Town of Wembley

Municipal Code:0343

Membership in regional services commissions

(None)

| | <u>2021</u> | <u>2020</u> | <u>2019</u> | <u>2018</u> | <u>2017</u> |
|--|-------------|-------------|-------------|-------------|-------------|
| Population | | | 1,516 | 1,516 | 1,516 |
| Total Full-Time Municipal Positions | 11 | 11 | 10 | 10 | 10 |
| Total Area of Municipality (Hectares) | 482.0 | 482.0 | 482.0 | 481.9 | 481.9 |
| Number of Hamlets (Specialized Municipalities & Municipal Districts Only) | | | | | |
| Length of all Open Roads Maintained (Kilometers) | 11.92 | 11.92 | 11.92 | 11.92 | 11.92 |
| Water Mains Length (Kilometers) | 8.55 | 8.55 | 8.55 | 8.55 | 8.55 |
| Wastewater Mains Length (Kilometers) | 9.67 | 9.67 | 9.67 | 9.67 | 9.67 |
| Storm Drainage Mains Length (Kilometers) | | | | | |
| Number of Residences (Summer Villages Only) | | | | | |
| Number of Dwelling Units | 599 | 609 | 609 | 609 | 609 |

lberta Government

Created on 6/27/2025 12:53:02PM

Town of Wembley

Municipal Code: 0343

| Accoto | <u>2021</u> | <u>2020</u> | <u>2019</u> |
|---|---------------------|---------------------|--------------|
| Assets | \$3,836,560 | \$3,317,232 | \$6,405,317 |
| Cash and Temporary Investments Taxes & Grants in Place of Taxes Receivable | ψ0,000,000 | φ 0,017,2 02 | ψ0,400,517 |
| Current | 208,734 | 198,527 | 150,975 |
| Arrears | 107,541 | 48,079 | 51,409 |
| Allowance | 107,101 0 | -0,079 | 01,409 |
| Receivable From Other Governments | 146,767 | 107,787 | 77,093 |
| Loans Receivable | 0 | 0 | 0 |
| Trade and Other Receivables | 1,670,183 | 189,939 | 259,541 |
| Debt Charges Recoverable | 0 | 0 | 0 |
| Inventories Held for Resale | · | · · | · |
| Land | 20,000 | 47,973 | 47,623 |
| Other | 0 | 0 | 0 |
| Long Term Investments | 694,516 | 633,980 | 447,198 |
| Other Current Assets | 0 | 0 | 0 |
| Other Long Term Assets | 0 | 0 | 0 |
| Total Financial Assets | \$6,684,301 | \$4,543,517 | \$7,439,156 |
| Liabilities | | | . , , |
| Temporary Loans Payable | \$0 | \$0 | \$0 |
| Payable to Other Governments | 0 | 0 | 0 |
| Accounts Payable & Accrued Liabilities | 2,587,589 | 176,164 | 2,735,344 |
| Deposit Liabilities | 0 | 0 | 127,070 |
| Deferred Revenue | 1,162,956 | 1,847,562 | 2,109,327 |
| Long Term Debt | 772,191 | 892,601 | 1,011,999 |
| Other Current Liabilities | 31,549 | 111,287 | 123,577 |
| Other Long Term Liabilities | 0 | 54,403 | 41,920 |
| Total Liabilities | \$4,575,405 | \$3,082,017 | \$6,149,237 |
| Net Financial Assets (Net Debt) | \$2,108,896 | \$1,461,500 | \$1,289,919 |
| Non-Financial Assets | | | |
| Tangible Capital Assets | \$34,697,678 | \$35,083,008 | \$35,372,499 |
| Inventory for Consumption | 0 | 0 | 0 |
| Prepaid Expenses | 561 | 52,961 | 47,862 |
| Total Non-Financial Assets | \$34,698,239 | \$35,135,969 | \$35,420,361 |
| Accumulated Surplus | <u>\$36,807,135</u> | \$36,597,469 | \$36,710,280 |



Created on 6/27/2025 12:53:02PM

| Town of Wembley | | Municipal Code: 0343 | | |
|-----------------------------------|-------------|----------------------|-------------|--|
| | <u>2021</u> | <u>2020</u> | <u>2019</u> | |
| Accumulated Surplus | | | | |
| Unrestricted Surplus | 0 | 0 | 0 | |
| Restricted Surplus | 2,881,648 | 2,407,062 | 1,639,780 | |
| Equity in Tangible Capital Assets | 33,925,487 | 34,190,407 | 35,070,500 | |

| | <u>2021</u> | <u>2020</u> | <u>2019</u> |
|------------------------|-------------|-------------|-------------|
| Debt Limit Information | | | |
| Debt limit | 4,367,021 | 4,503,494 | 3,978,158 |
| Actual debt | 772,191 | 892,601 | 1,011,999 |
| Debt servicing limit | 727,837 | 750,582 | 663,026 |
| Actual servicing | 121,448 | 120,410 | 119,398 |
| | | | |
| Education Taxes | 529,471 | 520,815 | 512,861 |

lberta Government

Property Tax Rates Profile

Created on 6/27/2025 12:53:48PM

Municipal Code:

Property Tax Rates (expressed in mills)

1berta Government

Assessment Profile

Created on 6/27/2025 12:55:11PM

| Town of Wembley | | | Municipal Code: 0343 |
|---|---------------------------|----------------------------|----------------------|
| | <u>2024</u> | <u>2023</u> | <u>2022</u> |
| Equalized Assessment | | | |
| Residential | \$143,114,418 | \$139,858,501 | \$144,676,127 |
| Farmland | 102,240 | 102,240 | 102,030 |
| Non-residential | 33,604,556 | 33,818,024 | 35,149,070 |
| Non-residential linear | 3,789,940 | 3,524,020 | 3,325,990 |
| Non-residential railway | 0 | 0 | 0 |
| Non-res. co-generating M&E | 0 | 0 | 0 |
| Machinery and equipment | 2,758,390 | 3,007,380 | 2,936,640 |
| Total = | \$183,369,544 | \$180,310,165 | \$186,189,857 |
| Equalized municipal tax rates* | 0 | 0 | 0.0104 |
| * The formula is to divide prior year's Municipal | Property Taxes by current | vear's Total Equalized Ass | essment |
| Assessment Statistics | | | |
| Total assessment services cost | \$0 | \$0 | \$0 |
| Number of Asst. Complaints Heard by Assessment Review Board | 0 | 0 | 0 |

| Gove | erta ernment | | Location and History Pro Created on 6/27/2025 12:47:43P | | |
|--|--|--|--|---|--------------------------------------|
| Town | of West | ock | | | Municipal Code: 03 |
| Location | Descriptio | n | View Location Map (url to the pdf lo | cation map) | |
| Twp | Rge | Mer | | Longitude | Latitude |
| 60 | 26 | W4 | | 113°52' | 54°9' |
| ncorpora | ighbour: W ation Histor | ry | | | |
| Incorpora | ation Histo | ry | ounty <u>at Search</u> (url to search results page | of Annexation PDF's) | |
| Incorpora | ation Histo | r y Documer | | of Annexation PDF's) Effective Date: | January 07, 1947 |
| Incorpora <u>Municipa</u> <u>Status</u> : | ation Histor Il Boundary Tow | ry <u>Documer</u> n | | | January 07, 1947 January 07, 1947 |
| Incorpora <u>Municipa</u> <u>Status</u> : <u>Authority</u> <u>Gazette</u> : | ation Histor al Boundary Tow <u>y</u> : Prod Jan | ry <u>Documer</u> n clamation 15, 1947 | n <u>t Search</u> (<i>url to search results page</i> Order in Council 2/47 , p. 1 | Effective Date: | • |
| Incorpora <u>Municipa</u> <u>Status</u> : <u>Authority</u> <u>Gazette</u> : | ation Histor al Boundary Tow <u>y</u> : Prod Jan | ry <u>Documer</u> n clamation 15, 1947 | n <u>t Search</u> (<i>url t</i> o search results page Order in Council 2/47 | Effective Date: | • |
| Incorpora <u>Municipa</u> <u>Status</u> : | ation Histor al Boundary Tow <u>y</u> : Prod Jan | r y Documer n clamation 15, 1947 med as th | n <u>t Search</u> (<i>url to search results page</i> Order in Council 2/47 , p. 1 | Effective Date: | • |
| Incorpora <u>Municipa</u> <u>Status</u> : <u>Authority</u> <u>Gazette</u> : <u>Commer</u> | ation Histor al Boundary Tow y: Prod Jan <u>nts</u> : Forr Villa | r y Documer n clamation 15, 1947 med as th | n <u>t Search</u> (url to search results page Order in Council 2/47 , p. 1 e Town of Westlock. | Effective Date: Authority Date: | January 07, 1947 |
| Incorpora Municipa Status: Authority Gazette: Commer Status: | ation Histor <u>Al Boundary</u> Tow <u>y</u> : Prov Jan Jan <u>Jan</u> Jan Villa <u>y</u> : Mini Mar | ry Documer n clamation 15, 1947 med as th nge isterial Or 31, 1916 | n <u>t Search</u> <i>(url to search results page</i> Order in Council 2/47 , p. 1 e Town of Westlock. | Effective Date: Authority Date: Effective Date: | January 07, 1947 March 13, 1916 |

The Municipal Profiles are a compilation of statistical, financial, and other information about municipalities in the Province of Alberta. The information is based on reports submitted and data made available to Alberta Municipal Affairs as of today. The Ministry is not responsible for the accuracy of the information. Users are encouraged to verify the accuracy of the information contained in the Municipal Profiles before relving on it



Contacts Profile

Created on 6/27/2025 12:49:40PM

Town of Westlock

Web Site: <u>www.westlock.ca</u> Email: info@westlock.ca Hours of Operation:

Mayor

Jon Kramer Email: jkramer@westlock.ca

Councillors

Murtaza Jamaly David Truckey Laura Morie Vacant Curtis Snell Randy Wold

Chief Administrative Officer

Simone Wiley Email: swiley@westlock.ca

MLA & Constituency

Glenn van Dijken, Athabasca-Barrhead-Westlock

The Municipal Profiles are a compilation of statistical, financial, and other information about municipalities in the Province of Alberta. The information is based on reports submitted and data made available to Alberta Municipal Affairs as of today. The Ministry is not responsible for the accuracy of the information. Users are encouraged to verify the accuracy of the information contained in the Municipal Profiles before relying on it

Municipal Code: 0345

10003 - 106 Street Westlock, AB T7P 2K3 Phone: 780-349-4444 Fax: 780-349-4436



Statistics Profile Created on 6/27/2025 12:51:10PM

Town of Westlock

Municipal Code:0345

Membership in regional services commissions

Westlock Regional Waste Management Commission Westlock Regional Water Services Commission

| | <u>2021</u> | <u>2020</u> | <u>2019</u> | <u>2018</u> | <u>2017</u> |
|--|-------------|-------------|-------------|-------------|-------------|
| Population | | | 5,101 | 5,101 | 5,101 |
| Total Full-Time Municipal Positions | 61 | 61 | 56 | 54 | 54 |
| Total Area of Municipality (Hectares) | 1,393.0 | 1,393.0 | 1,393.0 | 1,371.5 | 1,371.5 |
| Number of Hamlets (Specialized Municipalities & Municipal Districts Only) | | | | | |
| Length of all Open Roads Maintained (Kilometers) | 71.00 | 71.00 | 71.00 | 71.00 | 71.00 |
| Water Mains Length (Kilometers) | 56.24 | 54.77 | 54.77 | 54.77 | 54.77 |
| Wastewater Mains Length (Kilometers) | 56.57 | 56.53 | 56.53 | 56.53 | 56.53 |
| Storm Drainage Mains Length (Kilometers) | 24.20 | 24.20 | 24.20 | 24.20 | 24.20 |
| Number of Residences (Summer Villages Only) | | | | | |
| Number of Dwelling Units | 2,290 | 2,290 | 2,290 | 2,290 | 2,290 |

hosta

Created on 6/27/2025 12:53:02PM

Town of Westlock

<u>2021</u> 2020 <u>2019</u> Assets \$7,916,068 \$12,047,813 \$11,419,965 Cash and Temporary Investments Taxes & Grants in Place of Taxes Receivable Current 458,487 282,400 300,742 Arrears 38,348 74,808 68,464 (247,769)(18, 830)0 Allowance 900,710 **Receivable From Other Governments** 3,447,697 1,899,412 0 Loans Receivable 0 0 Trade and Other Receivables 2,963,928 540,896 673,568 **Debt Charges Recoverable** 0 0 0 Inventories Held for Resale Land 546,148 546,148 546,148 Other 0 0 0 0 0 0 Long Term Investments 0 0 0 Other Current Assets 0 0 0 Other Long Term Assets **Total Financial Assets** \$15,122,907 \$13,909,597 \$15,372,647 Liabilities \$0 **Temporary Loans Payable** \$0 \$0 Payable to Other Governments 374,897 292.141 284.791 2,820,348 1,609,198 1,569,585 Accounts Payable & Accrued Liabilities **Deposit Liabilities** 108,673 104,406 105,980 **Deferred Revenue** 3,672,370 5,817,009 4,510,236 Long Term Debt 9,065,565 8,635,642 7,909,427 Other Current Liabilities 0 0 0 0 318 1.898 Other Long Term Liabilities **Total Liabilities** \$16,041,853 \$16,458,714 \$14,381,917 \$(472,320) \$(918,946) \$(1,086,067) Net Financial Assets (Net Debt) **Non-Financial Assets** \$62,475,639 \$53,068,241 \$51,181,678 **Tangible Capital Assets** Inventory for Consumption 302,466 235,704 161,943 Prepaid Expenses 22,561 42,781 30,598 **Total Non-Financial Assets** \$62,800,666 \$53,346,726 \$51,374,219 **Accumulated Surplus** \$61,881,720 \$52,260,659 \$50,901,899

The Municipal Profiles are a compilation of statistical, financial, and other information about municipalities in the Province of Alberta. The information is based on reports submitted and data made available to Alberta Municipal Affairs as of today. The Ministry is not responsible for the accuracy of the information. Users are encouraged to verify the accuracy of the information contained in the Municipal Profiles before relving on it

Municipal Code: 0345



Created on 6/27/2025 12:53:02PM

| Town of Westlock | | Μι | unicipal Code: 0345 |
|-----------------------------------|-------------|-------------|---------------------|
| | <u>2021</u> | <u>2020</u> | <u>2019</u> |
| Accumulated Surplus | | | |
| Unrestricted Surplus | 2,657,383 | 2,577,629 | 2,146,356 |
| Restricted Surplus | 5,814,263 | 5,250,431 | 5,483,292 |
| Equity in Tangible Capital Assets | 53,410,074 | 44,432,599 | 43,272,251 |

| | <u>2021</u> | <u>2020</u> | <u>2019</u> |
|------------------------|-------------|-------------|-------------|
| Debt Limit Information | | | |
| Debt limit | 27,673,398 | 22,558,745 | 22,965,737 |
| Actual debt | 9,065,565 | 8,635,642 | 7,909,427 |
| Debt servicing limit | 4,612,233 | 3,759,791 | 3,827,623 |
| Actual servicing | 1,280,572 | 1,308,478 | 1,214,486 |
| | | | |
| Education Taxes | 1,787,624 | 1,719,121 | 1,837,697 |

lberta Government

Property Tax Rates Profile

Created on 6/27/2025 12:53:48PM

Municipal Code:

Property Tax Rates (expressed in mills)

1berta Government

Assessment Profile

Created on 6/27/2025 12:55:11PM

| Town of Westlock | | | Municipal Code: 0345 |
|---|-----------------------------|----------------------------|----------------------|
| | <u>2024</u> | <u>2023</u> | <u>2022</u> |
| Equalized Assessment | | | |
| Residential | \$414,712,099 | \$415,428,750 | \$410,871,683 |
| Farmland | 482,400 | 482,400 | 482,400 |
| Non-residential | 172,216,363 | 158,289,717 | 170,991,913 |
| Non-residential linear | 8,932,760 | 8,690,950 | 8,329,830 |
| Non-residential railway | 0 | 0 | 0 |
| Non-res. co-generating M&E | 0 | 0 | 0 |
| Machinery and equipment | 3,013,710 | 2,879,750 | 2,638,120 |
| Total = | \$599,357,332 | \$585,771,567 | \$593,313,946 |
| Equalized municipal tax rates* | 0 | 0 | 0.0121 |
| * The formula is to divide prior year's Municipal | Property Taxes by current y | year's Total Equalized Ass | sessment |
| Assessment Statistics | | | |
| Total assessment services cost | \$0 | \$0 | \$0 |
| Number of Asst. Complaints Heard by Assessment Review Board | 0 | 0 | 0 |

| Governn | nent | Created on 6/27/2025 12:47:43F | PM | |
|---|----------------------------------|---|---|--|
| Town of | Whitecour | t | | Municipal Code: 0 |
| Location Des | scription | View Location Map (url to the pdf lo | ocation map) | |
| 59 | Rge Me 12 Ws bour: Woodlan | 5 | Longitude 115°41' | Latitude 54°9' |
| Incorporatio Municipal Bo <u>Status</u> : | - | ent <u>Search</u> (url to search results page | e of Annexation PDF's) Effective Date: | December 20, 197 [,] |
| Authority: Gazette: Comments: | Nov 30, 19 | ouncil 1917/71 71, p. 2904 the Town of Whitecourt. | Authority Date: | November 10, 197 |
| <u>Status</u> : | Aug 31, 19 | ouncil 1253/61 61, p. 1443 d as the New Town of Whitecourt. | Effective Date: Authority Date: | August 15, 196 [,] August 15, 196 [,] |
| <u>Authority</u> : <u>Gazette</u> : <u>Comments</u> : | | | | |

The Municipal Profiles are a compilation of statistical, financial, and other information about municipalities in the Province of Alberta. The information is based on reports submitted and data made available to Alberta Municipal Affairs as of today. The Ministry is not responsible for the accuracy of the information. Users are encouraged to verify the accuracy of the information contained in the Municipal Profiles before relving on it



Contacts Profile

Created on 6/27/2025 12:49:40PM

Town of Whitecourt

Web Site: www.whitecourt.ca Email: administration@whitecourt.ca

Hours of Operation:

8:30am-4:30pm Mon-Fri

Mavor

Tom Pickard Email: tompickard@whitecourt.ca

Councillors

Tara Baker Serena Lapointe Paul Chauvet **Bill McAree**

Braden Lanctot Derek Schlosser

Chief Administrative Officer

Peter Smyl Email: petersmyl@whitecourt.ca

MLA & Constituency

Honourable Martin Long, West Yellowhead

The Municipal Profiles are a compilation of statistical, financial, and other information about municipalities in the Province of Alberta . The information is based on reports submitted and data made available to Alberta Municipal Affairs as of today. The Ministry is not responsible for the accuracy of the information. Users are encouraged to verify the accuracy of the information contained in the Municipal Profiles before relvina on it

Municipal Code: 0350

PO Box 509 Whitecourt, AB T7S 1N6 Phone: 780-778-2273 Fax: 780-778-4166



Statistics Profile Created on 6/27/2025 12:51:10PM

Greated 011 0/27/2025 12.51

Town of Whitecourt

Municipal Code:0350

Membership in regional services commissions

Capital Region Assessment Services Commission

| | <u>2021</u> | <u>2020</u> | <u>2019</u> | <u>2018</u> | <u>2017</u> |
|--|-------------|-------------|-------------|-------------|-------------|
| Population | | | 10,204 | 10,204 | 10,204 |
| Total Full-Time Municipal Positions | 109 | 100 | 105 | 101 | 93 |
| Total Area of Municipality (Hectares) | 3,138.0 | 3,138.0 | 3,138.0 | 2,850.0 | 2,850.0 |
| Number of Hamlets (Specialized Municipalities & Municipal Districts Only) | | | | | |
| Length of all Open Roads Maintained (Kilometers) | 101.48 | 101.48 | 101.14 | 101.14 | 100.96 |
| Water Mains Length (Kilometers) | 74.62 | 74.62 | 74.47 | 74.10 | 71.50 |
| Wastewater Mains Length (Kilometers) | 68.99 | 68.99 | 68.85 | 68.85 | 68.33 |
| Storm Drainage Mains Length (Kilometers) | 23.10 | 23.10 | 22.95 | 22.95 | 22.02 |
| Number of Residences (Summer Villages Only) | | | | | |
| Number of Dwelling Units | 4,217 | 4,219 | 4,222 | 4,211 | 4,213 |

lberta Government

Created on 6/27/2025 12:53:03PM

Town of Whitecourt

| | <u>2021</u> | <u>2020</u> | <u>2019</u> |
|---|----------------------|---------------|---------------|
| Assets | | | |
| Cash and Temporary Investments | \$40,614,215 | \$40,638,175 | \$42,735,120 |
| Taxes & Grants in Place of Taxes Receivable | | | |
| Current | 632,251 | 723,276 | 598,732 |
| Arrears | 448,153 | 249,752 | 152,320 |
| Allowance | (135,643) | (77,338) | (22,387) |
| Receivable From Other Governments | 10,075,668 | 5,661,900 | 2,755,208 |
| Loans Receivable | 1,471,165 | 1,555,973 | 1,588,414 |
| Trade and Other Receivables | 4,015,828 | 4,027,897 | 4,582,010 |
| Debt Charges Recoverable | 0 | 0 | 0 |
| Inventories Held for Resale | | | |
| Land | 1,281,183 | 1,281,183 | 1,633,244 |
| Other | 17,315 | 27,778 | 25,052 |
| Long Term Investments | 0 | 0 | 0 |
| Other Current Assets | 0 | 0 | 0 |
| Other Long Term Assets | 0 | 0 | 0 |
| Total Financial Assets | \$58,420,135 | \$54,088,596 | \$54,047,713 |
| Liabilities – | ^ | \$ 0 | * • |
| Temporary Loans Payable | \$0 | \$0 | \$0 |
| Payable to Other Governments | 0 | 0 | 0 |
| Accounts Payable & Accrued Liabilities | 5,571,729 | 4,297,030 | 4,717,776 |
| Deposit Liabilities | 372,005 | 298,405 | 459,670 |
| Deferred Revenue | 16,906,961 | 14,206,965 | 14,849,566 |
| Long Term Debt | 12,398,280 | 14,015,217 | 15,687,290 |
| Other Current Liabilities | 0 | 0 | 0 |
| Other Long Term Liabilities | 0 | 0 | 0 |
| Total Liabilities | \$35,248,975 | \$32,817,617 | \$35,714,302 |
| Net Financial Assets (Net Debt) | \$23,171,160 | \$21,270,979 | \$18,333,411 |
| Non-Financial Assets | | | |
| Tangible Capital Assets | \$150,897,282 | \$148,117,983 | \$149,570,327 |
| Inventory for Consumption | 820,740 | 784,765 | 711,439 |
| Prepaid Expenses | 267,656 | 80,248 | 201,531 |
| Total Non-Financial Assets | \$151,985,678 | \$148,982,996 | \$150,483,297 |
| Accumulated Surplus | <u>\$175,156,838</u> | \$170,253,975 | \$168,816,708 |

The Municipal Profiles are a compilation of statistical, financial, and other information about municipalities in the Province of Alberta. The information is based on reports submitted and data made available to Alberta Municipal Affairs as of today. The Ministry is not responsible for the accuracy of the information. Users are encouraged to verify the accuracy of the information contained in the Municipal Profiles before reliving on it

Municipal Code: 0350



Created on 6/27/2025 12:53:03PM

| Town of Whitecourt | | Μ | lunicipal Code: 0350 |
|-----------------------------------|-------------|-------------|----------------------|
| Accumulated Surplus | <u>2021</u> | <u>2020</u> | <u>2019</u> |
| Unrestricted Surplus | 0 | 0 | 0 |
| Restricted Surplus | 32,792,945 | 32,003,749 | 30,395,983 |
| Equity in Tangible Capital Assets | 142,363,893 | 138,250,226 | 138,420,725 |

| | <u>2021</u> | <u>2020</u> | <u>2019</u> |
|------------------------|-------------|-------------|-------------|
| Debt Limit Information | | | |
| Debt limit | 43,793,846 | 47,075,826 | 49,419,944 |
| Actual debt | 12,398,280 | 14,015,217 | 15,687,290 |
| Debt servicing limit | 7,298,974 | 7,845,971 | 8,236,657 |
| Actual servicing | 1,442,886 | 2,038,106 | 2,156,773 |
| | | | |
| Education Taxes | 5,166,250 | 5,249,230 | 5,482,452 |

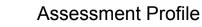
lberta Government

Property Tax Rates Profile

Created on 6/27/2025 12:53:48PM

Municipal Code:

Property Tax Rates (expressed in mills)



1berta

Government

Created on 6/27/2025 12:55:11PM

| Town of Whitecourt | | | Municipal Code: 0350 |
|---|-----------------------------|-----------------------------|----------------------|
| | <u>2024</u> | <u>2023</u> | <u>2022</u> |
| Equalized Assessment | | | |
| Residential | \$1,068,883,639 | \$1,064,630,886 | \$1,063,557,091 |
| Farmland | 24,000 | 24,000 | 24,000 |
| Non-residential | 574,112,194 | 578,836,192 | 573,249,291 |
| Non-residential linear | 31,105,950 | 29,827,400 | 29,847,550 |
| Non-residential railway | 0 | 0 | 0 |
| Non-res. co-generating M&E | 0 | 0 | 0 |
| Machinery and equipment | 193,321,100 | 169,973,700 | 159,610,660 |
| Total = | \$1,867,446,883 | \$1,843,292,178 | \$1,826,288,592 |
| Equalized municipal tax rates* | 0 | 0 | 0.0079 |
| * The formula is to divide prior year's Municipa | I Property Taxes by current | ' year's Total Equalized As | ssessment |
| Assessment Statistics | | | |
| Total assessment services cost | \$0 | \$0 | \$0 |
| Number of Asst. Complaints Heard by Assessment Review Board | 0 | 0 | 0 |